NOTICE!!

These documents have been scanned!

Do not place un-scanned documents beneath this notice!

Do not remove this notice from this file!

GPO Jacket No. 560-102 Print Order 61540 Rise Business Services, LLC Job=AZ15 6/26/2019



Box Number= A715133



Claim Begin-End: AMC356454-AMC356454

1 Initial Receipt



United States Department of the Interior Bureau of Land Management

BUSINESS & SUPPORT SVCS DIV 222 N CENTRAL AVE PHOENIX, AZ 85004 -2203 Phone: (602) 417-9200

	Receipt	
No:	535624	

Transaction #: 559990

Date of Transaction: 08/07/2002

CUSTOMER: ROY STEPHENS

3499 STRATFIELD DR ATLANTA,GA 30319

LINE#	QTY	DESCRIPTION	REMARKS	UNIT PRICE	TOTAL
1	1.00	LOCATABLE MINERALS / MINING CLAIMS-NEW, UNADJUDI, ONE OR MORE AUTH NO'S / NEW MINING CLAIM SVC CHG \$10 (1930) CASES: AMC356454/\$10.00		- n/a -	10.00
2	1.00	LOCATABLE MINERALS / MINING CLAIMS-NEW, UNADJUDI, ONE OR MORE AUTH NO'S / NEW MINING CLAIM LOCATION FEE \$25(1993) CASES: AMC356454/\$25.00		- n/a -	25.00
3	1.00	LOCATABLE MINERALS / MINING CLAIMS-NEW, UNADJUDI, ONE OR MORE AUTH NO'S / NEW MINING CLM MAINT FEE \$100(1993) CASES: AMC356454/\$100.00		- n/a -	100.00
			TOT	TAL:	\$135.00

		PAYMENT INFORMAT	ION	
1	AMOUNT:	\$135.00	POSTMARKED:	N/A
	TYPE:	CHECK	RECEIVED:	08/07/2002
CHECK NO		3596		
		STEPHENS, ROY 3499 STRATFIELD DR ATLANTA GA 30319		

REMARKS	
101.11 11 11 11	

NOTICE!!

These documents have been scanned!

Do not place un-scanned documents beneath this notice!

Do not remove this notice from this file!

GPO Jacket No. 560-102 Print Order 61540 Rise Business Services, LLC Job=AZ15 6/26/2019



Box Number= AZ15133



Claim Begin-End: AMC356454-AMC356454

2 Correspondence



NO DOCUMENTS FOUND

NO DOCUMENTS FOUND NO DOCUMENTS FOUND

NOTICE!!

These documents have been scanned!

Do not place un-scanned documents beneath this notice!

Do not remove this notice from this file!

GPO Jacket No. 560-102 Print Order 61540 Rise Business Services, LLC Job=AZ15 6/26/2019



Box Number= AZ15133



Claim Begin-End: AMC356454-AMC356454

3 Transfers



AMC 356454 AMC 356566 356554 QUIT CLAIM DEED

This Quitclaim Deed, Executed this <u>3.44</u> day of September, 2003, by first parties, Roy E. Stephens and Robert C. MacElvain, whose post office address is 3499 Stratfield Drive, Atlanta, Georgia 30319 to Advanced Energy and Environmental Systems, Inc., a Georgia Corporation, whose address is: 3499 Stratfield Drive, Atlanta, Georgia 30319.

Witnesseth, That said parties of the first part, for good consideration and for the sum of TEN DOLLARS (\$10.00) paid by the said second party, the receipt whereof is hereby acknowledged, does hereby remise, release and quitclaim unto the said second party forever, all the right, title, interest and claim which the said first parties have in and to the following described mining claims, and improvements and appurtenances there in the County of Yavapai, State of Arizona to wit:

Camelot Mining Claims located in Sections 11 and 14, Township 8 North, Range 1, West, of the Gila and Salt River Base and Meridian, Yavapai County, Arizona, as described below:

TYP	E NAME OF CLAIM	BLM SERIAL #	LOCATION	
			NOTICE RE	ECORDED IN
			BOOK OF O	FFICAL
			RECORDS	PAGE
Lode	Camelot #1	AMC 356454	3949	873
Lode	Camelot #2	AMC 356554	3959	949
Lode	Camelot #3	AMC 356555	3959	950
Lode	Camelot #7	AMC 356566	3961	3
Lode	Camelot #8	AMC 356567	3961	4
Lode	Camelot #9	AMC 356568	3961	5

In Witness whereof, The said first parties have signed and sealed these presents the day and year first above written.

And Parties of the First Part

-Signed, sealed and delivered in presence of;

_Witness _ Witness

STATE OF ALABAMA

On September 3,2003, before me Sarbara B. Beautiff, personally appeared Roy E. Stephens and Robert C. MacElvain, personally known to me (or proved to me on the basis of satisfactory evidence) to be the persons whose names are subscribed to the within instrument and acknowledged to me that they executed the same in their authorized capacity, and that by their signature on the instrument the persons, or the entities of which the persons acted, executed the instrument.

WITNESS by hand and official seas. Type of ID Horida Vicinity Las.

BARBARA B. BROWN (Notar

RECEIVED.

(SEAL)

Notary Public, AL State at Large My Comm. Expires Feb. 12, 2005

356454 356554 356566

The transfer document pertaining to your mining claim(s) has been processed.

Attached are copies of the serial register pages showing the current owners of record.

If you have any questions, please call Mary Hyde at (602) 417-9356.

Subj:

(no subject)

Date:

9/8/2003 2:28:55 PM Eastern Standard Time

From:

To: BCC:

BLM

222 N. Central Ave., Suite I0I,

September 8, 2003

Roy Stephens

Phoenix, AZ 85004

Dear Sir:

Attached peas find Quit Claim Deed, and \$30.00 recording fee. Would you please record this transfer, and return the original deed to:

Thank

you..

Stephens

PlasmaChem, Inc., 3499 Stratfield Drive Atlanta, Georgia 30319 Tele: 404 262 0386

Fax: 404 846 0189

Roy E.

ARIZONA STATE OFFICE PMOSINA, KINZONA

TE :P A SI 932 8001

NEVIDORA NO UABRUS TNEMBOAMAM ONA J

Monday, September 08, 2003 America Online: RStep54332

Receipt

Receipt

United States Department of the Interior Bureau of Land Management

BUSINESS & SUPPORT SVCS DIV 222 N CENTRAL AVE PHOENIX, AZ 85004 -2203

Phone: (602) 417-9200

No:

750551

Transaction #: 780269

Date of Transaction: 09/12/2003

CUSTOMER: ROY STEPHENS

3499 STRATFIELD DR ATLANTA,GA 30319

LINE#	QTY	DESCRIPTION	REMARKS	UNIT PRICE	TOTAL
1	1.00	LOCATABLE MINERALS / MINING CLAIMS-NOT NEW-UNADJUD,ONE AUTH NO. ONLY / MINING CLAIM MONEY RECEIVED (455) CASES: AMC356454/\$30.00	TRF (6)	- n/a -	30.00

TOTAL: \$30.00

		PAYMENT INFORMATIO	N
1	AMOUNT:	\$30.00	POSTMARKED: 09/09/2003
	TYPE:	CHECK	RECEIVED: 09/12/2003
	CHECK NO:	757	
	NAME:	PLASMA, INC 3499 STRATFIELD DR ATLANTA GA 30319	

REMARKS

This receipt was generated by the automated BLM Collections and Billing System and is a paper representation of a portion of the official electronic record contained therein.

NOTICE!!

These documents have been scanned!

Do not place un-scanned documents beneath this notice!

Do not remove this notice from this file!

GPO Jacket No. 560-102 Print Order 61540 Rise Business Services, LLC Job=AZ15 6/26/2019



Box Number= A715133



Claim Begin-End: AMC356454-AMC356454

4 Annual Filings



Form 3830-2 (January 2017)

UNITED STATES DEPARTMENT OF THE INTERIOR BUREAU OF LAND MANAGEMENT



356554

FORM APPROVED OMB NO. 1004-0114 Expires: January 31, 2020

BLM RECORDATION SERIAL NUMBER

11MC 3514545

356566

MAINTENANCE FEE WAIVER CERTIFICATION

SEE INSTRUCTIONS ON PAGE 2

1. This small miner waiver is filed for the assessment year beginning on September 1, 2019 and ending on September 1, 2019

2. The undersigned and all related parties owned ten or fewer mining claims, mill, or tunnel sites located and maintained on Federal lands in the United States of America on September 1, 2019

3. The undersigned have performed the assessment work required by law for each mining claim listed prior to filing this waiver and understand that by filing this form, the undersigned must file an affidavit of assessment work with the Bureau of Land Management (BLM) by the December 30th following the filing of this waiver.

4. The undersigned understand that if the assessment work obligation has not yet come due under 30 U.S.C. 28 (for those claims in their first assessment year only), a notice of intent to hold reciting this condition must be recorded by the December 30th following the filing of this waiver.

5. The undersigned understand that mill and tunnel sites may also be listed on this waiver and be waived from payment of the maintenance fee, and that a notice of intent to hold for these sites is required to be filed with the BLM by the December 30th following the filing of this waiver.

6. The undersigned understand and acknowledge that pursuant to 43 U.S.C. 1212 and 18 U.S.C. 1001, the filing or recording of a false, fictitious, or fraudulent document with the BLM may result in a fine of up to \$250,000, a prison term not to exceed five years, or both.

7. The mining claims, mill or tunnel sites for which this waiver from payment of the maintenance fees is requested are:

CLAIM OR SITE NAME

		4 - 0	1
2. CAMELOT NO 2	AM	C 356	554-
3. CAMELOT NO 3	AM	€ 3\$ 6	555
4. CAMELOT MO 4	AM	C 43/	562
5. CAMPIOT NO 9	ZIM	356	5/ (-
6. CAMETO TIVO &	MI MA	205/	567
7. CAME LOT NO 9	ZMC	2 7 6	520
	ALIC	10 0 0 0 0 0 0 0 0 0 0 0 0 0 0 0 0 0 0	260
8.		X = 7	5
9.		0 "	1,2
10.			:
The owner(s) (claimants) of the above mining claims and sites are:	DVANGED ENERGY + ENV	RUNMEN	TAL
SYSTEMS, TNC.	By: Roy & Stoplens	PRESI DE	v t
(Owner's Name - Please Print)	(Owner	's Signature)	
3499 STRATIELD DRIVE	BROOK HAVEN	GA	3031 9
(Owner's Mailing Address)	(City)	(State)	(Zip Code)
	- , -		
(Owner's Name - Please Print)	(Owner)	's Signature)	
			(7in Code)
(Owner's Name - Please Print) (Owner's Mailing Address)	(Owner)	's Signature) (State)	(Zip Code)
			(Zip Code)
	(City)		(Zip Code)
(Owner's Mailing Address)	(City)	(State)	(Zip Code)
(Owner's Mailing Address)	(City)	(State)	(Zip Code)
(Owner's Mailing Address) (Owner's Name - Please Print)	(City)	(State)	
(Owner's Mailing Address) (Owner's Name - Please Print) (Owner's Mailing Address)	(City) (Owner'	(State) s:Signature) (State)	
(Owner's Mailing Address) (Owner's Name - Please Print)	(City) (Owner'	(State)	
(Owner's Mailing Address) (Owner's Name - Please Print) (Owner's Mailing Address)	(City) (Owner'	(State) s:Signature) (State)	

ROY STEPHENS (404) 262-0386 THE UPS STORE #3226 3522 ASHFORD DUNHOODY RD NE ATLANTA GA 30319-2002

1 LBS 1 OF 1 SHP WT: 1 LBS DATE: 31 JUL 2019

SHIP BLM TO: 1 N CENTRAL AVE

AZ 85004-4414



UPS GROUND TRACKING #: 1Z 882 01F 03 7090 7822



BILLING: P/P

REF #2: DR

ISH 13.00N ZZP 450 15.5U 07/2019

2018 VICE -P B 3 10

1 N CENTRAL AVE

1004-7001) 128201FC37080 782: 128201FC37080 782: 1510811 15,33:48,10411 2.

Form 3830-2 (January 2017)

DEPARTMENT OF THE INTERIOR BUREAU OF LAND MANAGEMENT

MAINTENANCE FEE WAIVER CERTIFICATION



FORM APPROVED 448319 OMB NO. 1004-0114 Expires: January 31, 2020 35 6566

SEE INSTRUCTIONS ON PAGE 2

- This small miner waiver is filed for the assessment year beginning on September 1, 3018 and ending on September 1,
- The undersigned and all related parties owned ten or fewer mining claims, mill, or tunnel sites located and maintained on Federal lands in the United States of America on September 1, 3018
- The undersigned have performed the assessment work required by law for each mining claim listed prior to filing this waiver and understand that by filing this form, the undersigned must file an affidavit of assessment work with the Bureau of Land Management (BLM) by the December 30th following the filing of this waiver.
- The undersigned understand that if the assessment work obligation has not yet come due under 30 U.S.C. 28 (for those claims in their first assessment year only), a notice of intent to hold reciting this condition must be recorded by the December 30th following the filing of this waiver.
- The undersigned understand that mill and tunnel sites may also be listed on this waiver and be waived from payment of the maintenance fee, and that a notice of intent to hold for these sites is required to be filed with the BLM by the December 30th following the filing of this waiver.
- The undersigned understand and acknowledge that pursuant to 43 U.S.C. 1212 and 18 U.S.C. 1001, the filing or recording of a false, fictitious, or fraudulent document with the BLM may result in a fine of up to \$250,000, a prison term not to exceed five years, or both.
- The mining claims, mill or tunnel sites for which this waiver from payment of the maintenance fees is requested are:

The owner(s) (claimants) of the above mining claims and sites are:

	CLAIM OR SITE NAME	BLM RECORDATION SERIAL NUMBER
1. Camelor	# 1	1 AMC 356454 (913)
2. Camelot	# 2	AMC 356554
camelot	# 3	AMC 3565 55
4 CameloT	# 4	And 431562
CameloT	# 5	AMC 448319
cameloT	# 6	AMC 448320
COMPLOT	世 7	AMC 35 65 66
cameloT	井 8	7mc 356567
comelot	# 9	AMC 35 65 68
O. Camelot	# 10	AMC 44 8321

By: Roy & Stephens, PRESIDER ARVANCED ENERGY + ENVIRONMENTAL (Owner's Name - Please Print) (Owner's Signature) 30310 STRATFIELD EDR (Owner's Mailing Address) (City) (State) (Zip Code) (Owner's Name - Please Print) (Owner's Signature) (Owner's Mailing Address) (City) (Zip Code) (Owner's Name - Please Print) (Owner's Signature) (Owner's Mailing Address) (City) (Zip Code) (Owner's Name - Please Print) (Owner's Signature) (Owner's Mailing Address) (State) (Zip Code) (Continued on page 2)

(Owner's Name - Please Print)	(Owner's Signature)		
(Owner's Mailing Address)	(City)	(State) (Zip Code	
(Owner's Name - Please Print)	(Ow	vner's Signature)	
(Owner's Mailing Address)	(City)	(State) (Zip Code	
(Owner's Name - Please Print)	(Ow	mer's Signature)	
(Owner's Mailing Address)	(City)	(State) (Zip Code	
(Owner's Name - Please Print)	(Ow	vner's Signature)	
(Owner's Mailing Address)	(City)	(State) (Zip Code	

INSTRUCTIONS

- 1. This certification is made under the provisions of 43 U.S.C. § 1744 and 30 U.S.C. §28-28k and the regulations thereunder (43 CFR Part 3830).
- 2. The claimant(s) must fill in the dates in paragraph L for the beginning and ending of the assessment year for which this waiver is sought.
- 3. The claimant(s) must fill in the date in paragraph 2 for the beginning of the assessment year for which this waiver is sought.
- 4. All claim and site names and BLM serial numbers must be listed for the mining claims, mill sites, and tunnel sites for which the waiver is sought.
- 5. All owners of the mining claims, mill sites, and tunnel sites and their addresses must be given.
- 6. This waiver form must be signed by all the claimants or their designated agent, in original form. If an agent is designated, a notarized designation of agent, signed by all of the claimants with proper address given, must be submitted with this waiver.
- 7. This form must be filed no later than September 1st for the upcoming assessment year in the BLM State Office where the mining claims or sites are recorded, or the waiver cannot be granted by the BLM. (Example: To obtain a waiver for the assessment year 2012, which begins on September 1, 2011, you must qualify for and file for a waiver no later than September 1, 2011, in the proper BLM State Office.)
- 8. For all mining claims which require assessment work, you must record an affidavit of labor on or before the December 30th immediately following the filing of this waiver. For all other mining claims or sites waived, you must record a notice of intent to hold on or before the December 30th immediately following the filing of this waiver.
- 9. Mill and tunnel sites may also be listed on this waiver and be waived from payment of the maintenance fee. A notice of intent to hold for these sites is required to be filed by the December 30th following the filing of this waiver.

FOR OFFICIAL USE ONLY

(Continued on page 3)

(Form 3830-2, page 2)

ADVANCED ENGLENV. 545 ROYE STEPHENS, PRES BROOKHASEN, GA 3031





\$6.670 **US POSTAGE** FIRST-CLASS 071S00867063 30319

1), S. DEPT INTERIOR

BUREAU LAND MAKAGEMEN T DIV OF LANDS, MINRLS 4 ENERGY

ONE N, CENTRAL AVE.

PHOENIX, AZ \$5004.4427

HIN: MINER'S FEE WAIVER

Form 3830-2 (January 2017) 1

UNITED STATES DEPARTMENT OF THE INTERIOR BUREAU OF LAND MANAGEMENT

SOM PARE FORM APPROVED

OMB NO. 1004-0114 Expires: January 31, 2020

MAINTENANCE FEE WAIVER CERTIFICATION

SEE INSTRUCTIONS ON PAGE 2

- This small miner waiver is filed for the assessment year beginning on September 1, 2018 and ending on September 1, 2019
- 2. The undersigned and all related parties owned ten or fewer mining claims, mill, or tunnel sites located and maintained on Federal lands in the United States of America on September 1, **2018**
- 3. The undersigned have performed the assessment work required by law for each mining claim listed prior to filing this waiver and understand that by filing this form, the undersigned must file an affidavit of assessment work with the Bureau of Land Management (BLM) by the December 30th following the filing of this waiver.
- 4. The undersigned understand that if the assessment work obligation has not yet come due under 30 U.S.C. 28 (for those claims in their first assessment year only), a notice of intent to hold reciting this condition must be recorded by the December 30th following the filing of this waiver.
- 5. The undersigned understand that mill and tunnel sites may also be listed on this waiver and be waived from payment of the maintenance fee, and that a notice of intent to hold for these sites is required to be filed with the BLM by the December 30th following the filing of this waiver.
- 6. The undersigned understand and acknowledge that pursuant to 43 U.S.C. 1212 and 18 U.S.C. 1001, the filing or recording of a false, fictitious, or fraudulent document with the BLM may result in a fine of up to \$250,000, a prison term not to exceed five years, or both.
- 7. The mining claims, mill or tunnel sites for which this waiver from payment of the maintenance fees is requested are:

3. CAMELOT #4. 5. CAMELOT #5.	AMC AMC AMC	2564 2565 3565 4315	AL NUMBER 154 56 62
2. CAMELOT #19 3. CAMELOT #19 5. CAMELOT #19	AMC AMC AMC AMC	3565 3565 4315	56
4. CHMELOT .	AMC AMC AMC HMC	43 15	56
5. CAME 107 15	HMC HMC	43 15	
5. CAME 107 15	AMC		62
	HMC	1	-
6. CAMELOT #6		44 83	19
	HMC	44 23	20
7. CAMELOT TO SHOW	AMC	3565	66
8. CHMELOT TO	AMC	3565	67
9. CAMELOT TO	/ AMC	3565	68
10. CAMELOT	AMC	44 23	21
The owner(s) (claimants) of the above mining claims and sites are:			
ADVANCED ENFOOR EN	5115		
ADVANCED ENERGY+ENVIRONMEN	THE SYS	TEMS.	INC.
(Owner's Name - Please Print) ROYESTEPHENS	(Owner's	Signature)	1
/	1 Tale	2'1	Stephens.
(Owner's Mailing Address)	(City)	(State)	(Zip Code)
	W.	9	770
(Owner's Name - Please Print)	(Owner's	Signature)	
	1 200		
	(Rity)	(S ((Zip Code)
	-12/		- * >
		EN M	ZR SR
(Owner's Name - Please Print)	(Owner's	Signature)	≅ <u>e</u>
(Owner's Mailing Address)	(City)	(State)	The Call
		@ w	(Zip Code)
(Owner's Mailing Address) (Owner's Name - Please Print)		> E	5
(Owner's Name - Please Print)	(Owner's	Signature)	
(Owner's Mailing Address) (Continued on page 2)	(City)	(State)	(Zip Code)

View Document

Reception Number 2018-0007248 Book Page

Recording Date 02/12/2018 02:31:55 PM

Document Date

Number Pages

Recording Fee

\$15.00

No Charge

AOV Pages

Related

Recording Number

Book Page **Return Address**

Return To

ROY STEPHENS

Address1

3499 STAATFIELD DR

Address2

City

BROOKHAVEN

State Zip 30319

Mailback Date 02/15/2018

Mail Back Destination

Mail Back Requested By **ROY STEPHENS**

Claimant

Claim Names CAMELOT #1

STEPHENS ROY E.

ADVANCED ENERGY & ENVIRONMENTAL SYSTEMS, INC.

CAMELOT #2 CAMELOT#3 CAMELOT #4 CAMELOT #5 CAMELOT#6 CAMELOT #7 CAMELOT #8 CAMELOT #9

CAMELOT #10

Calculated Legal

Notes

Form 3830-2 (January 2017)

D STATES DEPARTMENT OF THE INTERIOR BUREAU OF LAND MANAGEMENT

MAINTENANCE FEE WAIVER CERTIFICATION

FORM APPROVED
OMB NO 1004-0114

OMB NO. 1004-0114 Expires: January 31, 2020

SEE INSTRUCTIONS ON PAGE 2

- 1. This small miner waiver is filed for the assessment year beginning on September 1, 2018 and ending on September 1, 2019
- 2. The undersigned and all related parties owned ten or fewer mining claims, mill, or tunnel sites located and maintained on Federal lands in the United States of America on September 1, 2018.
- 3. The undersigned have performed the assessment work required by law for each mining claim listed prior to filing this waiver and understand that by filing this form, the undersigned must file an affidavit of assessment work with the Bureau of Land Management (BLM) by the December 30th following the filing of this waiver.
- 4. The undersigned understand that if the assessment work obligation has not yet come due under 30 U.S.C. 28 (for those claims in their first assessment year only), a notice of intent to hold reciting this condition must be recorded by the December 30th following the filing of this waiver.
- 5. The undersigned understand that mill and tunnel sites may also be listed on this waiver and be waived from payment of the maintenance fee, and that a notice of intent to hold for these sites is required to be filed with the BLM by the December 30th following the filing of this waiver.
- 6. The undersigned understand and acknowledge that pursuant to 43 U.S.C. 1212 and 18 U.S.C. 1001, the filing or recording of a false, fictitious, or fraudulent document with the BLM may result in a fine of up to \$250,000, a prison term not to exceed five years, or both.
- 7. The mining claims, mill or tunnel sites for which this waiver from payment of the maintenance fees is requested are:

CLAIM OR SITE NAME	BLM RECORDATION SERIAL NUMBER
CAMELOT #1	AMC 256454
2. CHMILOT #3	FMC 356554
3. CHMELOT #3	AMC 3565 55
4. CIMELOT #4	FIMC 43 15 62
5. CAMELOT IS	TH MC 44 83 19
6. CAMELOT TE	AMC 44 23 20
7. CANELOT TO	HMC 3565 66
8. CHMELOT #18	FMC 3565 67
9. CHALLOT	AMC 3565 68
10. CAMELOT	AMC 44 23 21
The owner(s) (claimants) of the above mining claims and sites are:	
	£
ADVANCED EN ERGY+ENVIRONMEN	TAL JYSTEMS INC.
Owner's Name - Please Print)	(Owner's Signature)
ROY E STEPHENS	Page E. Stephens
(Owner's Mailing Address)	City) (State) (Zip Code)
	Tit-
(Owner's Name - Please Print)	(Qymer's Signature)
and A M	(Owner's Signature)
(Owner's Mailing Address)	(SE) (Zip Code)
\\\\\\\\\	
	DE AS ARE
(Owner's Name - Please Print)	(Owner's Signature)
- Kr	
(Owner's Mailing Address)	City) (State) (Zip Code)
	A 5
(Owner's Name - Please Print)	(Owner's Signature)
(Owner's Mailing Address) (Owner's Name - Please Print)	
	City) (State) (Zip Code)
(Continued on page 2)	

View Document

Reception Number 2018-0007248 Book Page

Recording Date 02/12/2018 02:31:55 PM Document Date

Number Pages

Recording Fee

Return Address

3

\$15.00

Return To

ROY STEPHENS

No Charge

Address1

AOV Pages

3499 STAATFIELD DR

Address2

Related

Recording Number

City

State Zip

BROOKHAVEN

GA 30319

Book

Page

Mailback Date

02/15/2018

Mail Back Destination

Mail Back Requested By ROY STEPHENS

Claimant

Claim Names

STEPHENS ROY E.

CAMELOT #1

ADVANCED ENERGY & ENVIRONMENTAL SYSTEMS, INC.

CAMELOT #2

CAMELOT #3

CAMELOT #4

CAMELOT #5

CAMELOT #6

CAMELOT #7

CAMELOT #8

CAMELOT#9

CAMELOT #10

Calculated Legal

Notes

PHOENIX, ARIZON

BLM AZ STATE OFFICE

R Stephens 3499 Stratfield Bring Broakhaven, GA 30319









BLM

ARIZONA STATE OFFICENTRAL AVE STE 800
PHOENIX, ARIZONA 85004 4427 20NA

BLM AZ STATE OFFICE

AHN! PROWN

Ուսուդիդիս վարգին գորություն և հերական և

2018-0007248 MFP 02/12/2018 02:31:55 PM Page 2 of 3

Form 3830-2 (January 2017)

UNITED STATES DEPARTMENT OF THE INTERIOR BUREAU OF LAND MANAGEMENT

FORM APPROVED OMB NO. 1004-0114

Expires: January 31, 2020

MAINTENANCE FEE WAIVER CERTIFICATION

SEE INSTRUCTIONS ON PAGE 2

2019 This small miner waiver is filed for the assessment year beginning on September 1, 2018 and ending on September 1,

The undersigned and all related parties owned ten or fewer mining claims, mill, or tunnel sites located and maintained on Federal lands in the United States of America on September 1, 2018

The undersigned have performed the assessment work required by law for each mining claim listed prior to filing this waiver and understand that by filing this form, the undersigned must file an affidavit of assessment work with the Bureau of Land Management (BLM) by the December 30th following the filing of this waiver.

The undersigned understand that if the assessment work obligation has not yet come due under 30 U.S.C. 28 (for those claims in their first assessment year only), a notice of intent to hold reciting this condition must be recorded by the December 30th following the filing of this waiver.

The undersigned understand that mill and tunnel sites may also be listed on this waiver and be waived from payment of the maintenance fee, and that a notice of intent to hold for these sites is required to be filed with the BLM by the December 30th following the filing of this waiver.

The undersigned understand and acknowledge that pursuant to 43 U.S.C. 1212 and 18 U.S.C. 1001, the filing or recording of a false, fictitious, or fraudulent document with the BLM may result in a fine of up to \$250,000, a prison term partie exceed five years, or both.

7. The mining claims, mill or tunnel sites for which this waiver from payment of the maintenance fees is requested are:

	CLAIM OR SITE NAME	BLM RECORDATION SERIAL NUMBER
1. CAMELOT	#1	AMC 356454
12. CHMLLOT	#3	FIMC 256554
3. CHMELOT	#1/	AMC356555
4. CHMELOT	#4/	AMC 431562
5. CAMELOT	## \$ **	TH NC 44 83 19
6. CAMELOT	#6	HMC 44 23 20
7. CHMELOT	#7)	HMC 3565 66
8. CIMELOT	11.8	AMC 356567
9. [11] 107		AMC 3565 68
10. CHMELOT		AMC 44 83 21
The owner(s) (claimants) of the ab	ove mining claims and sites are:	
	D ENERGY+ENVIRONMEN	WILL SYSTEMS INC.
720 Y	's Name - Please Print) E. S. TEPHEN:5	Poy E. Stephens
Owne (Owne	er's Mailing Address)	(City) (Zip Code) (Zip Code)

-3499-Steratfield Do. Isnochhavon, Gt 30310 (Owner's Name - Please Print) (Owner's Signature) (Owner's Mailing Address) (City) (State) (Zip Code) (Owner's Name - Please Print) (Owner's Signature) (Owner's Mailing Address) (City) (State) (Zip Code) 1 (Owner's Name - Please Print) (Owner's Signature) (Owner's Mailing Address) (City) (State) (Zip Code) (Continued on page 2)

PHOENIX. ARIZONA

Form 3830-2 (January 2017)

1. 2.

ED STATES DEPARTMENT OF THE INTERIOR

BUREAU OF LAND MANAGEMENT MAINTENANCE FEE WAIVER CERTIFICATION



FORM APPROVED OMB NO. 1004-0114

Expires: January 31, 2020

BLM RECORDATION SERIAL NUMBER

: 2
. 2

- This small miner waiver is filed for the assessment year beginning on September 1, 3016 and ending on September 1, 3016
- The undersigned and all related parties owned ten or fewer mining claims, mill, or tunnel sites located and maintained on Federal lands in the United States of America on September 1, 2017
- The undersigned have performed the assessment work required by law for each mining claim listed prior to filing this waiver and understand that by filing this form, the undersigned must file an affidavit of assessment work with the Bureau of Land Management (BLM) by the December 30th following the filing of this waiver.
- The undersigned understand that if the assessment work obligation has not yet come due under 30 U.S.C. 28 (for those claims in their first assessment year only). a notice of intent to hold reciting this condition must be recorded by the December 30th following the filing of this waiver.
- The undersigned understand that mill and tunnel sites may also be listed on this waiver and be waived from payment of the maintenance fee, and that a notice of intent to hold for these sites is required to be filed with the BLM by the December 30th following the filing of this waiver.
- The undersigned understand and acknowledge that pursuant to 43 U.S.C. 1212 and 18 U.S.C. 1001, the filing or recording of a false, fictitious, or fraudulent document with the BLM may result in a fine of up to \$250,000, a prison term not to exceed five years, or both.
- The mining claims, mill or tunnel sites for which this waiver from payment of the maintenance fees is requested are:

CLAIM OR SITE NAME

3. CAMELOT #10 2017-005	46 8 4 AM	nc 448321	
4.			
5.		Marine Orman	TO TO THE PARTY OF
6.			<u>.</u>
7.		E PEC	120 - (T)
8.		$\frac{1}{2}$	18
9.		20 10	15
10.		700	
The owner(s) (claimants) of the above mining claims and sites are:		35	
POVANCED ENERGY + ENVIRO (Owner's Name - Please Print) 5YSTEM	MENTAL) TE	oy E Stephe wner's Signature)	ns, Preside
SASTEMIN STATE	TO-		
3LOAR STRATEIEIN DR	ORDON HAILEN		
3499 STRATFIELD DR. (Owner's Mailing Address)	BROOKHAVEN, (City)	(State)	30319 (Zip Code)
3499 STRATFIELD DR.	(City)		-
(Owner's Mailing Address)	(City)	(State)	-
(Owner's Name - Please Print)	(City) (O	(State)	(Zip Code)
(Owner's Mailing Address) (Owner's Name - Please Print) (Owner's Mailing Address)	(City) (O	(State)	(Zip Code)
(Owner's Mailing Address) (Owner's Name - Please Print) (Owner's Mailing Address) (Owner's Name - Please Print)	(City) (O' (City)	(State) wner's Signature) (State) wner's Signature)	(Zip Code)
(Owner's Mailing Address) (Owner's Name - Please Print) (Owner's Mailing Address) (Owner's Name - Please Print)	(City) (Or (City)	(State) wner's Signature) (State) wner's Signature)	(Zip Code)

(Owner's Name - Please Print)	(Owne	r's Signature)	
(Owner's Mailing Address)	(City)	(State)	(Zip Code)
(Owner's Name - Please Print)	. (Owner	r's Signature)	
(Owner's Mailing Address)	(City)	(State)	(Zip Code)
(Owner's Name - Please Print)	(Owner	r's Signature)	
(Owner's Mailing Address)	(City)	(State)	(Zip Code)
(Owner's Name - Please Print)	(Owner	r's Signature)	*
(Owner's Mailing Address)	(City)	(State)	(Zip Code)


INSTRUCTIONS

18 U.S.C. 1001 and 43 U.S.C. 1212 make it a crime for any person knowingly and willfully to make to any department or agency of the United States any

- 1. This certification is made under the provisions of 43 U.S.C. § 1744 and 30 U.S.C. §28-28k and the regulations thereunder (43 CFR Part 3830).
- The claimant(s) must fill in the dates in paragraph 1 for the beginning and ending of the assessment year for which this waiver is sought.
- 3. The claimant(s) must fill in the date in paragraph 2 for the beginning of the assessment year for which this waiver is sought.
- 4. All claim and site names and BLM serial numbers must be listed for the mining claims, mill sites, and tunnel sites for which the waiver is sought.
- 5. All owners of the mining claims, mill sites, and tunnel sites and their addresses must be given.

false, fictitious or fraudulent statements or representations as to any matter within its jurisdiction.

- This waiver form must be signed by all the claimants or their designated agent, in original form. If an agent is designated, a notarized designation of agent, signed by all of the claimants with proper address given, must be submitted with this waiver.
- This form must be filed no later than September 1st for the upcoming assessment year in the BLM State Office where the mining claims or sites are recorded, or the waiver cannot be granted by the BLM. (Example: To obtain a waiver for the assessment year 2012, which begins on September 1, 2011, you must qualify for and file for a waiver no later than September 1, 2011, in the proper BLM State Office.)
- For all mining claims which require assessment work, you must record an affidavit of labor on or before the December 30th immediately following the filing of this waiver. For all other mining claims or sites waived, you must record a notice of intent to hold on or before the December 30th immediately following the filing of this waiver.
- Mill and tunnel sites may also be listed on this waiver and be waived from payment of the maintenance fee. A notice of intent to hold for these sites is required to be filed by the December 30th following the filing of this waiver.



Run Time: 02:41 PM

UNITED STATES DEPARTMENT OF INTERIOR BUREAU OF LAND MANAGEMENT

Run Date: 01/03/2018 Page 1 of 1

CLAIM NAME/NUMBER INDEX

County: YAVAPAI

Claim Name/Number	Serial Number	Claimant(s)	<u>Mer</u>	<u>Twn</u>	<u>Range</u>	<u>Sec</u>	Subdiv	<u>Location</u> <u>Date</u>	<u>Case</u> Closed
CAMELOT #10	- AMC412864	MACELVAIN LYNNE MOOTY EST	14	0080N	0010W	014	NW	11/15/2011	06/08/2012 -
CAMELOT #2	AMC356554	ADVANCED ENE & ENV SYSTEMS INC	14	0080N	0010W	011	SW	09/09/2002	
CAMELOT #3	AMC356555		14	0080N	0010W	011	SW	09/09/2002	
CAMELOT #4	AMC412861		14	0080N	0010W	014	NW	09/25/2011	06/08/2012 *
	AMC431562		14	0080N	0010W	011	SW	03/31/2015	
CAMELOT #5	AMC412862	MACELVAIN LYNNE MOOTY EST	14	0080N	0010W	010	SE	11/15/2011	09/01/2C
			14	0080N	0010W	011	SW	11/15/2011	09/01/2012
CAMELOT #6	AMC412863	ADVANCED ENE & ENV SYSTEMS INC	14	0080N	0010W	010	SE	09/25/2011	09/01/2012
			14	0080N	0010W	011	SW	09/25/2011	09/01/2012
CAMELOT #7	AMC356566		14	0080N	0010W	014	NE,NW	09/20/2002	
CAMELOT 8	AMC356567		14	0080N	0010W	014	NE,NW	09/20/2002	
CAMELOT 9	AMC356568		14	0080N	0010W	014	NE,NW,SW,SE	09/20/2002	
CAMELOT NO 1	AMC356454		14	0080N	0010W	011	SW	08/05/2002	

Order Detail

Close

Transaction ID4157839 Order Type A

Order StatusP Order Date 12/20/2017 Login ID2450 Receive Date 12/20/2017 Receipt ID 4046456 Reference Transaction Last Updated By 2450 Last Update Usertcoladon Last Update Date 12/20/17 11:11

Customer ID
First NameROY

Middle Initial Last NameSTEPHENS

Login tcoladon

Company

Address13499 STRATFIELD DR NE
Address2
CityBROOKHAVEN StateGA Zip CountryUS
Phone404.262.0386

Assignor ID First Name Middle Initial Last Name Company AR flag

Historical Order Number

Order Items

	OITranID	XferOI	OrderID	Login	OI-Date	Туре	Qty	UnitPrice	Total	BillNumberBillLi	ιeBII	D CostCtr	RcptOrg	WBS	Commodity	Subject	
	8498920		4157839	tcoladon	12/20/2017	U	3.00	0.00	60.00			LLAZ920000	LLAZ920000		LOCA	MCNN	NEW MINI
[2	8498921		4157839	tcoladon	12/20/2017	C	3.00	0.00	111.00			LLAZ920000	LLAZ920000		LOCA	MCNN	NEW MINI
13	8498922		4157839	tcoladon	12/20/2017	Ç	3.00	0.00	465.00		T	LLAZ920000	LLAZ920000		LOCA	MCNN	NEW MINI

Run Date: 01/19/18

Run Time: 09:31 AM

CUSTOMER ID: 2212699

MC Customer Information - With Serial No. and Claim Name ACTIVE, CLOSED CLAIMS

Page 1 of 1

Admin State:

AZ

Geo State:

AZ

ADVANCED ENE & ENV SYSTEMS INC

3499 STRATFIELD DR NE

BROOKHAVEN, GA 30319-2530

Serial No.	Claim Name/Number	Lead Serial No.	Disposition
AMC356454	CAMELOT NO 1	AMC356454	ACTIVE
AMC356554	CAMELOT #2	AMC356554	ACTIVE
AMC356555	CAMELOT #3	AMC356554	ACTIVE
AMC356566	CAMELOT #7	AMC356566	ACTIVE
AMC356567	CAMELOT 8	AMC356566	ACTIVE
AMC356568	CAMELOT 9	AMC356566	ACTIVE
AMC431562	CAMELOT #4	AMC431562	ACTIVE
AMC448319	CAMELOT 5	AMC448319	ACTIVE
AMC448320	CAMELOT 6	AMC448319	ACTIVE
AMC448321	CAMELOT 10	AMC448319	ACTIVE
Number of ACTIV	/E cases: 10		
AMC412861	CAMELOT #4	AMC412861	CLOSED
AMC412863	CAMELOT #6	AMC412861	CLOSED
Number of CLOSE	ED cases: 2		

Mr. Stephens,

Our office received the enclosed Maintenance Fee Waiver Certification (Form 3830-2) from you on April 2, 2018. This form must contain original signatures. The form you sent was a copy of the one you submitted to the county. This form is a Bureau of Land Management required form and we are required to have the original form.

I have enclosed a blank copy of the form for your use. Please complete it and send the original to this office.

Bureau of Land Management Arizona State Office 1 N. Central Ave, Ste 800 Phoenix, AZ 85004

Thank you,

RéAnn Myers

Land Law Examiner

Bureau of Land Management

Arizona State Office

602-417-9413

Form 3830-2 (January 2017)

D STATES DEPARTMENT OF THE INTERIOR BUREAU OF LAND MANAGEMENT

JANO

FORM APPROVED OMB NO. 1004-0114 Expires: January 31, 2020

BLM RECORDATION SERIAL NUMBER

MAINTENANCE FEE WAIVER CERTIFICATION

SEE INSTRUCTIONS ON PAGE 2

1. This small miner waiver is filed for the assessment year beginning on September 1, 3016 and ending on September 1, 3019

2. The undersigned and all related parties owned ten or fewer mining claims, mill, or tunnel sites located and maintained on Federal lands in the United States of America on September 1, 2017

3. The undersigned have performed the assessment work required by law for each mining claim listed prior to filing this waiver and understand that by filing this form, the undersigned must file an affidavit of assessment work with the Bureau of Land Management (BLM) by the December 30th following the filing of this waiver.

4. The undersigned understand that if the assessment work obligation has not yet come due under 30 U.S.C. 28 (for those claims in their first assessment year only), a notice of intent to hold reciting this condition must be recorded by the December 30th following the filing of this waiver.

5. The undersigned understand that mill and tunnel sites may also be listed on this waiver and be waived from payment of the maintenance fee, and that a notice of intent to hold for these sites is required to be filed with the BLM by the December 30th following the filing of this waiver.

6. The undersigned understand and acknowledge that pursuant to 43 U.S.C. 1212 and 18 U.S.C. 1001, the filing or recording of a false, fictitious, or fraudulent document with the BLM may result in a fine of up to \$250,000, a prison term not to exceed five years, or both.

7. The mining claims, mill or tunnel sites for which this waiver from payment of the maintenance fees is requested are:

CLAIM OR SITE NAME

			Control of the Contro
CAMELOT # 5 2017-0054682 V	AMC -	148319	
CAMELOT #6 2017-0054683	Amc 4	148320	
CAMELOT #10 2017-00546 84	AMC 4	48321	pic pic
	·		V
	-	2 8 8	2
		de la company	Z
		33	120
		~~~	E
	à		3
0.		*	(2)
he owner(s) (claimants) of the above mining claims and sites are:			7
en de la constant de		on m	
ADVANCED ENERGY + ENVIRONENTAL)	Por 6	Stephe	A Parti
(Owner's Name - Please Print) SYSTEM 5, INC.	(Owner's S	ignature)	, resign
3499 STRATFIELD DR. BROOKHA	VEN.	GA	30319
	(City)	(State)	(Zip Code)
(Owner's Name - Please Print)	(Owner's S	ignature)	
(Owner's Mailing Address) (	(City)	(State)	(Zip Code)
(Owner's Name - Please Print)	(Owner's Si	gnature)	
(Owner's Mailing Address) (	(City)	(State)	(Zip Code)
(Owner's Name - Please Print)	(Owner's Si	gnature)	
(Owner's Mailing Address) (	(City)	(State)	(Zip Code)
		,	

(Owner's Name - Please Print)	(Own	er's Signature)	
(Owner's Mailing Address)	(City)	(State)	(Zip Code)
(Owner's Name - Please Print)	. (Own	er's Signature)	
(Owner's Mailing Address)	(City)	(State)	(Zip Code)
(Owner's Name - Please Print)	(Own	er's Signature)	
(Owner's Mailing Address)	(City)	(State)	(Zip Code)
(Owner's Name - Please Print)	(Own	er's Signature)	
(Owner's Mailing Address)	(City)	(State)	(Zip Code)


1. This certification is made under the provisions of 43 U.S.C. § 1744 and 30 U.S.C. §28-28k and the regulations thereunder (43 CFR Part 3830).

INSTRUCTIONS

- 2. The claimant(s) must fill in the dates in paragraph 1 for the beginning and ending of the assessment year for which this waiver is sought.
- 3. The claimant(s) must fill in the date in paragraph 2 for the beginning of the assessment year for which this waiver is sought.
- 4. All claim and site names and BLM serial numbers must be listed for the mining claims, mill sites, and tunnel sites for which the waiver is sought.
- 5. All owners of the mining claims, mill sites, and tunnel sites and their addresses must be given.

false, fictitious or fraudulent statements or representations as to any matter within its jurisdiction.

- 6. This waiver form must be signed by all the claimants or their designated agent, in original form. If an agent is designated, a notarized designation of agent, signed by all of the claimants with proper address given, must be submitted with this waiver.
- This form must be filed no later than September 1st for the upcoming assessment year in the BLM State Office where the mining claims or sites are recorded, or the waiver cannot be granted by the BLM. (Example: To obtain a waiver for the assessment year 2012, which begins on September 1, 2011, you must qualify for and file for a waiver no later than September 1, 2011, in the proper BLM State Office.)
- 8. For all mining claims which require assessment work, you must record an affidavit of labor on or before the December 30th immediately following the filing of this waiver. For all other mining claims or sites waived, you must record a notice of intent to hold on or before the December 30th immediately following the filing of this waiver.
- Mill and tunnel sites may also be listed on this waiver and be waived from payment of the maintenance fee. A notice of intent to hold for these sites is required to be filed by the December 30th following the filing of this waiver.



Run Time: 02:41 PM

### UNITED STATES DEPARTMENT OF INTERIOR BUREAU OF LAND MANAGEMENT

Run Date:

01/03/2018 Page 1 of 1

#### **CLAIM NAME/NUMBER INDEX**

County: YAVAPAI

Claim Name/Number	Serial Number	Claimant(s)	Mer	<u>Twn</u>	Range	Sec	Subdiv	<u>Location</u> <u>Date</u>	<u>Case</u> <u>Closed</u>
CAMELOT #10	AMC412864	MACELVAIN LYNNE MOOTY EST	14	0080N	0010W	014	NW	11/15/2011	06/08/2012
CAMELOT #2	AMC356554	ADVANCED ENE & ENV SYSTEMS INC	14	0080N	0010W	011	SW	09/09/2002	
CAMELOT #3	AMC356555		14	0080N	0010W	011	SW	09/09/2002	
CAMELOT #4	AMC412861		14	0080N	0010W	014	NW	09/25/2011	06/08/2012
	AMC431562		14	0080N	0010W	011	SW	03/31/2015	
CAMELOT #5	AMC412862	MACELVAIN LYNNE MOOTY EST	14	0080N	0010W	010	SE	11/15/2011	09/01/2
			14	0080N	0010W	011	SW	11/15/2011	09/01/2012
CAMELOT #6	AMC412863	ADVANCED ENE & ENV SYSTEMS INC	14	0080N	0010W	010	SE	09/25/2011	09/01/2012
			14	0080N	0010W	011	SW	09/25/2011	09/01/2012
CAMELOT #7	AMC356566		14	N0800	0010W	014	NE,NW	09/20/2002	
CAMELOT 8	AMC356567		14	0080N	0010W	014	NE,NW	09/20/2002	
CAMELOT 9	AMC356568		14	0080N	0010W	014	NE,NW,SW,SE	09/20/2002	
CAMELOT NO 1	AMC356454		14	0080N	0010W	011	SW	08/05/2002	

#### Mr. Stephens,

Our office received the enclosed Maintenance Fee Waiver Certification (Form 3830-2) from you on April 2, 2018. This form must contain original signatures. The form you sent was a copy of the one you submitted to the county. This form is a Bureau of Land Management required form and we are required to have the original form.

I have enclosed a blank copy of the form for your use. Please complete it and send the original

to this office. Bureau of Land Management Arizona State Office 1 N. Central Ave. Ste 800 Phoenix, AZ 85004 Thank you, RéAnn Myers Land Law Examiner Bureau of Land Management Arizona State Office 4-23-18 602-417-9413 > DEAR REAMN. PLEASE FINDS

A COPY OF MY ORIGINAL REQUEST TO THE - RECORDER'S COURT OF YAVAPAI COUNTY WHEREIN I Asked that A CERTIFIED COPY of the FORM 3830-2 BE MADE. A CERTIFIED COPY WAS MADE, AND THEN SENT TO THE BM. BY ME. A Copy of this CERTIFIED COPY WAS SENT TO THE IBM. IT WAS STAMPED ON A BLANK SHEET, ATTACHED TO the CERTIFIED COPY. The STAMP IS ON A BLANK PAGE, BUT IT HAS CERTIFIED. OF NEEDED I'M SUAF YAVAPAI COUNTY WILL VERIFY. [ ALL MY FAULT - I LOST PAPERS ] Thomas! Roy Stanland 404-261-6326

March 13, 2018

Dear Sir:

On February 12, 2018 you recorded the following documents for our company:

"Notice of Intent to Hold" 2018-000-7247"

2018-0007247

and

"MAINTENANCE FEE WAIVER CERTIFICATE" 2018 000 7248.

2018-0007248)

PLEASE SEND A CERTIFIED COPY OF THESE DOCUMENTS TO:

ADVANCED ENGINEERING AND ENVIRONMENTAL SYSTEMS, INC. 3499 STRATFIELD DRIVE, BROOKHAVEN, GA 30319

PLEASE FIND CHECK FOR \$11.00 AND SELF-ADDRESSED ENVELOPE.

THANK YOU,

ROY E. STEPHENS, PRESIDENT

AEES, INC.

CLAIM NAME: "CAMELOT"

Paca 118

2010 APR 30 P 3 47 2016 APR -2 P 2:

EXPLANATION

#### 2018-0007248 MFP 02/12/2018 02:31:55 PM Page 3 of 3

(Owner's Name - Please Print)	(Ow	mer's Signature)	
(Owner's Mailing Address)	(City)	(State)	(Zip Code
(Owner's Name - Please Print)	(Ow	mer's Signature)	
(Owner's Mailing Address)	(City)	(State)	(Zip Code
(Owner's Name - Please Print)	(Ow	mer's Signature)	
(Owner's Name - Please Print)	(Ow	ner's Signature)	
(Owner's Name - Please Print)  (Owner's Mailing Address)	(Ow	•	(Zip Code
		(State)	(Zip Code
	(City)	(State)	(Zip Code
(Owner's Mailing Address)	(City)	(State)	(Zip Code

#### INSTRUCTIONS

- 1. This certification is made under the provisions of 43 U.S.C. § 1744 and 30 U.S.C. §28-28k and the regulations thereunder (43 CFR Part 3830).
- 2. The claimant(s) must fill in the dates in paragraph 1 for the beginning and ending of the assessment year for which this waiver is sought.
- 3. The claimant(s) must fill in the date in paragraph 2 for the beginning of the assessment year for which this waiver is sought.
- 4. All claim and site names and BLM serial numbers must be listed for the mining claims, mill sites, and tunnel sites for which the waiver is sought.
- 5. All owners of the mining claims, mill sites, and tunnel sites and their addresses must be given.

false, fictitious or fraudulent statements or representations as to any matter within its jurisdiction.

- 6. This waiver form must be signed by all the claimants or their designated agent, in original form. If an agent is designated, a notarized designation of agent, signed by all of the claimants with proper address given, must be submitted with this waiver.
- 7. This form must be filed no later than September 1st for the upcoming assessment year in the BLM State Office where the mining claims or sites are recorded, or the waiver cannot be granted by the BLM. (Example: To obtain a waiver for the assessment year 2012, which begins on September 1, 2011, you must qualify for and file for a waiver no later than September 1, 2011, in the proper BLM State Office.)
- 8. For all mining claims which require assessment work, you must record an affidavit of labor on or before the December 30th immediately following the filing of this waiver. For all other mining claims or sites waived, you must record a notice of intent to hold on or before the December 30th immediately following the filing of this waiver.
- 9. Mill and tunnel sites may also be listed on this waiver and be waived from payment of the maintenance fee. A notice of intent to hold for these sites is required to be filed by the December 30th following the filing of this waiver.

(Continued on page 3)

FOR OFFICIAL USE ONLY

REAL USE ONLY

W (Form 3830-2, page 2)

See REVERSE ----

### STATE OF ARIZONA County of Yavapai

LESLIE M. HOFFMAN, County Recorder, in and for the County of Yavapai, Sta e of Arizona, and custodian of the records of such office, do hereby certify that the foregoing is a full, true and correct copy of the record as same appears in my office.



IN WITNESS WHEREOF, I have hereunte set my and and affixed my official seal in the County of Present It.

County of Yavapai, State of Anzona, on the that the County of Yavapai, State of Anzona, on the that the County of Yavapai, State of Anzona, on the that the County of Yavapai, State of Anzona, on the that the County of Yavapai, State of Anzona, on the that the County of Yavapai, State of Anzona, on the that the County of Yavapai, State of Anzona, on the that the County of Yavapai, State of Anzona, on the that the County of Yavapai, State of Anzona, on the County of Yavapai,

2018-0007248 MFP 02/12/2018 02:31:55 PM Page 2 of 3

Form 3830-2 (January 2017)

# UNITED STATES DEPARTMENT OF THE INTERIOR BUREAU OF LAND MANAGEMENT

#### MAINTENANCE FEE WAIVER CERTIFICATION

FORM APPROVED OMB NO. 1004-0114 Expires: January 31, 2020

#### SEE INSTRUCTIONS ON PAGE 2

- 1. This small miner waiver is filed for the assessment year beginning on September 1, 2018 and ending on September 1,
- 2. The undersigned and all related parties owned ten or fewer mining claims, mill, or tunnel sites located and maintained on Federal lands in the United States of America on September 1, **2018**
- 3. The undersigned have performed the assessment work required by law for each mining claim listed prior to filing this waiver and understand that by filing this form, the undersigned must file an affidavit of assessment work with the Bureau of Land Management (BLM) by the December 30th following the filing of this waiver.
- 4. The undersigned understand that if the assessment work obligation has not yet come due under 30 U.S.C. 28 (for those claims in their first assessment year only), a notice of intent to hold reciting this condition must be recorded by the December 30th following the filing of this waiver.
- 5. The undersigned understand that mill and tunnel sites may also be listed on this waiver and be waived from payment of the maintenance fee, and that a notice of intent to hold for these sites is required to be filed with the BLM by the December 30th following the filing of this waiver.
- 6. The undersigned understand and acknowledge that pursuant to 43 U.S.C. 1212 and 18 U.S.C. 1001, the filing or recording of a false, fictitious, or fraudulent document with the BLM may result in a fine of up to \$250,000, a prison term not to exceed five years, or both.
- 7. The mining claims, mill or tunnel sites for which this waiver from payment of the maintenance fees is requested are:

(Owner's Mailing Address)

(Continued on page 2)

		CV LULICE CONTROL OF C	
		CLAIM OR SITE NAME	BLM RECORDATION SERIAL NUMBER
1.	CAMELOT	+	AMC 256454
2	CHMELOT	#3	FIMC 256554
3.	CHMELOT	#3	AMC356555
4.	CIMELOT	77	AMC 431562
5.	CAMELOT	#15	TH MC 44 83 19
6.	CAMELOI	76	HMC 44 23 20
7.	CHMELOT	#7	HMC 3565 66
8.	CHMELOT	11-8	AMC 356567
9.	CHALLOT		AMC 3565 68
10.	CHMELOT	TIO	AMC 44 83 21
			~

The owner(s) (claimants) of the above mining claims and sites are: EN ERGY + ENVIRONM ENTAL 7(Owner's Name - Please Print) ROY E. STEPHENS (Owner's Mailing Address) (Owner's Name - Please Print) (Owner's Signature) (Owner's Mailing Address) (City) (State) (Zip Code) (Owner's Name - Please Print) (Owner's Signature) (Owner's Mailing Address) (City) (Owner's Name - Please Print) (Owner's Signature)

(City)

(State)

(Zip Code)

R Stephens 3499 STRATFIELD DR. BROOKHNEN GA 30319 BLOW , BECEIVED



2018 APR 30 P 3: 46

ENIX. ARIZONA L M

The state of the s

ARIZONA STATE OFFICE N. CENTRAL AVE STE 800 PHOENIX, AZ 85004 

PHYS REANN MYERS

Recorded, MAIL TO:

Roy Stephens 3499 Stratfield DR Brookhaven GA 30319-2350

2018-0007248 MFP
02/12/2018 02:31:55 PM Page: 1 of 3
Leslie M. Hoffman
OFFICIAL RECORDS OF YAVAPAI COUNTY \$15.00
ROY STEPHENS

Maintenance Fee Waiver

When Recorded Plense, mail to:

Roy Staphens
3499 STRATFIELD DR.
BROOKHDIVEN, GA 30319

2018 APR -2 P 2: 16

2018 APR 30 P 3: 4

NOTICE OF INTENTION TO HOLD MINING CLAIMS/SITES page 2

BLM Date Stamp	AROZAK ARIZ	2018 APR - 2 ₽	
	Palma 12 pm. 19 pm. 19 pm. 19 pm. 19 pm. 19 pm.	<u></u>	

		mary Vi.	
1. State of Arizona, County of	APPHI		· ;
Day - Charl			DR.
2.1 (Name) 7409 E 3729 h.  3. Reside at (Address) 3499 574	RATFIELD DR.	BROOKHAVEN	GABO
City BROCKIFAVEN County Of say that I am a citizen of the United States, n notice, subject to the provisions and penalties statements with the United States, are true a	TITEL State <u>GA</u> Zip <u>3 a</u> nore than eighteen years of ags s of 18 U.S.C. 1001 pertaining	$\mathcal{O}BI$ being duly swore, that all of the facts set for the filing of false, fictition	rn, depose and forth in this ous, or fraudulent
4. Owner's name and address (If not shown i			
ADVANCED ENERCY	+ ENVIRON MENTA.	LSYSTEMS I	ic.
5. Dated: 2-5-18 Signature:	Rog & Step	hone There	
		•	
	No. of Claims:	x \$10 =	,
Bureau of Land Management Arizona State Office	Check No:	x \$10 =	
www.blm.gov/az	Receipt No.:	138718	
	For BLM Use Only		

Form: MCF110 Revised July 2014 Page 2 of 2

This form is available from the Arizona Geological Survey and may be reproduced.

STATE OF ARIZONA County of Yavapai

LESUIE M. HOFFMAN, County Recorder, in and for the County of Yavapai, Stale of Arizona, and custodian of the records of such office, do hereby certify that the foregoing is a full, true and correct copy of the record as same appears in my office.



IN WITNESS WHEREOF, I have hereunto set my and and affixed my official seal in the City of Prescrit, County of Yavapai, State of Arizona, on this the day of Warana A.D. 20

## United States Department of the Interior Bureau of Land Management

Receipt

DIV OF LANDS, MINRLS & ENERGY ONE N CENTRAL AVE

PHOENIX, AZ 85004 -4427 Phone: 602-417-9200 No:

4046456

Transaction #: 4157839 Date of Transaction: 12/20/2017	and the second s	2016	
CUSTOMER:	[ ]	₹5	
ROY E STEPHENS 3499 STRATFIELD DR NE BROOKHAVEN,GA 30319-2530 US	<b>X</b>	-2 D	
	4, 11	125	

LINE UNIT **QTY DESCRIPTION** REMARKS TOTAI # **PRICE** LOCATABLE MINERALS / MINING CLAIMS-NEW,UNADJUD, ONE OR MORE AUTH NOS / 1 NEW MINING CLAIM PROCESSING FEE 60.00 - n/a -CASES: AMC448319/\$20.00, AMC448320/\$20.00, AMC448321/\$20.00 LOCATABLE MINERALS / MINING CLAIMS-NEW,UNADJUD, ONE OR MORE AUTH NOS / 2 3.00 NEW MINING CLAIMS LOCATION FEE 111.00 - n/a -CASES: AMC448319/\$37.00, AMC448320/\$37.00, AMC448321/\$37.00 LOCATABLE MINERALS / MINING CLAIMS-NEW,UNADJUD, ONE OR MORE AUTH NOS / 3 3.00 NEW MINING CLAIMS MAINTENANCE FEE - n/a -465.00 CASES: AMC448319/\$155.00, AMC448320/\$155.00, AMC448321/\$155.00 TOTAL: \$636.00

		PAYMENT INFORMATION		
1	AMOUNT:	636.00	POSTMARKED:	N/A
	TYPE:	CHECK	RECEIVED:	12/18/2017
	CHECK NO:	1157		
		STEPHENS, ROY E 3499 STRATFIELD DR NE BROOKHAVEN GA 30319-2530 US		

	REMARKS
WAIVER WAS ALSO SUBMITTED	

Form 3830-2 (January 2017)

# UNITED STATES DEPARTMENT OF THE INTERIOR BUREAU OF LAND MANAGEMENT

## MAINTENANCE FEE WAIVER CERTIFICATION



FORM APPROVED OMB NO. 1004-0114 Expires: January 31, 2020

## SEE INSTRUCTIONS ON PAGE 2

<ol> <li>This small miner waiver is filed for the assessment year beginning.</li> <li>The undersigned and all related parties owned ten or fewer mining of America on September 1, 2017.</li> <li>The undersigned have performed the assessment work required by the undersigned must file an affidavit of assessment work with the The undersigned understand that if the assessment work obligation a notice of intent to hold reciting this condition must be recorded.</li> <li>The undersigned understand that mill and tunnel sites may also be intent to hold for these sites is required to be filed with the BLM to the undersigned understand and acknowledge that pursuant to 43 document with the BLM may result in a fine of up to \$250,000, a 7. The mining claims, mill or tunnel sites for which this waiver from</li> </ol>	y law for each mining claim listed per Bureau of Land Management (BL in has not yet come due under 30 U by the December 30th following the listed on this waiver and be waive by the December 30th following the U.S.C. 1212 and 18 U.S.C. 1001, to	prior to filing this wa.M) by the December.S.C. e filing this wa.T. d fro e filing this prior to filing the file of the prior to filing the file of th	n Federal lands in t	that by filing this for filing of this waiver. t year only),  a notice of idulent
CLAIM OR SITE NAME	· · · · · · · · · · · · · · · · · · ·	r— ,		
1. CAMELOT # 5 2017-	0054682	FALL 7	our CLAIN	() MBER
$\gamma$	0054683	NVR - Due B	448320	
3 (17)	06546 84		4483221	
4.	203.00	.10.10	110/201	
5.			mar.	
6.		-	<u> </u>	<u>10</u>
7.				
8.			N C	123
9.			$\geq -\infty$	
10.			<b>—</b>	
HOVANCED ENERGY & ENV (Owner's Name - Please Print) 5YST 3499 STRATFIELD DR. (Owner's Mailing Address)	Er Jachade a			<u>~</u>
(Owner's Name - Please Print)	Submit the No Cleaning AMCH		i	
(Owner's Mailing Address)	Pay \$ 10 per cl	aim (3x10-	=*30 total)	
(Owner's Name - Please Print)				
(Owner's Mailing Address)				
(Owner's Name - Please Print)		(Owner's S	Signature) —	
(Owner's Mailing Address)	(City	y)	(State)	(Zip Code)
Continued on page 2)			The Same	

Run Date: 01/19/18

# DEPARTMENT OF THE INTER R BUREAU OF LAND MANAGEMENT

MINING CLAIMS

MC Customer Information - With Serial No. and Last Assessment Code ACTIVE, CLOSED CLAIMS

Admin State:

AZ

Geo State:

AZ

ADVANCED ENE & ENV SYSTEMS INC

CUSTOMER ID: 2212699

Run Time: 09:32 AM

3499 STRATFIELD DR NE

BROOKHAVEN, GA 30319-2530

Serial No.	Claim Name/Number	Last Assmt Code	Last Assmt YR	Disposition
AMC356454	CAMELOT NO 1	483	2018	ACTIVE
AMC356554	CAMELOT #2	483	2018	ACTIVE
AMC356555	CAMELOT #3	483	2018	ACTIVE
AMC356566	CAMELOT #7	483	2018	ACTIVE
AMC356567	CAMELOT 8	483	2018	ACTIVE
AMC356568	CAMELOT 9	483	2018	ACTIVE
AMC431562	CAMELOT #4	483	2018	ACTIVE
AMC448319	CAMELOT 5	484	2018	ACTIVE
AMC448320	CAMELOT 6	484	2018	ACTIVE
AMC448321	CAMELOT 10	484	2018	ACTIVE
Number of ACTI	IVE cases: 10			
AMC412861	CAMELOT #4	484	2012	CLOSED
AMC412863	CAMELOT #6	484	2012	CLOSED
Number of CIOS	TED coocs. 2			

Number of CLOSED cases: 2

ON APR - Z T Z

NO WARRANTY IS MADE BY BLM FOR USE OF THE DATA FOR PURPOSES NOT INTENDED BY BLM.

#### SMALL MINER WAIVER INFORMATION

- 1. **CURRENT FORMS**. Please use the most current waiver form for future filings. You can check on our website, blm.gov/az for the most current form. You should also use a current form for your Affidavit of Labor.
- 2. FILING REQUIREMENTS. Please keep in mind the requirements to qualify for a small miner waiver.
  - a) You are certifying when you sign the waiver that you and all related parties hold no more than a total of 10 mining claims or sites nationwide. "Related Parties" means a) the spouse and dependent children of the claimant or; b) a person who controls, is controlled by, or is under common control with the claimant.
  - b) NEW If you file a waiver, you must continue to own or control 10 or less claims during the entire assessment year. If at any time during the year you locate or acquire additional claims that put you over the 10 claim limit, your waiver is immediately canceled and you must pay the maintenance fees for the claims on the waiver.
  - c) It is fraud against the Government to file a waiver you do not qualify for. As stated on the waiver you sign, the filing or recording of a false, fictitious, or fraudulent document with the Bureau of Land Management may result in a fine of up to \$250,000, a prison term not to exceed five years, or both.
- 3. FILLING OUT THE WAIVER FORM CORRECTLY. All waiver requests must include:
  - a) The names and current addresses of all claimants.
  - b) The original signatures of all claimants or original signature of the authorized agent.
  - c) The names and BLM serial numbers of the mining claims for which you are requesting a waiver.
  - d) The assessment year for which you are seeking a waiver.
  - e) If you are signing as an agent you **must** still include all names and addresses of all claim owners on the form; sign next to each name and indicate that you are signing on their behalf as an agent; provide a Power of Attorney for each claimant you sign on behalf of.
  - f) If you are signing on behalf of a company, enter the company name and address; sign your name and indicate in what capacity you are signing, i.e. President, Vice President, etc.
- 4. SWITCHING BETWEEN WAIVER AND MAINTENANCE FEE/TRANSFERING CLAIMS UNDER A WAIVER.

  Be very careful if switching between a waiver and maintenance fee, and when transferring a claim that is under a waiver.
  - a) If it is the first time you file a waiver, you must file a Notice of Intent to Hold, on or before December 30 immediately following the filing of the waiver. AND, you must also file an Affidavit of Labor on or before the following December 30.
  - b) If you filed a waiver for the current assessment year and then choose to file a maintenance fee the next year, you MUST STILL file the Affidavit of Labor by December 30. Example: On or before September 1, 2011, you filed a waiver for the 2012 assessment year. Then on or before September 1, 2012, you pay the maintenance fee for the 2013 assessment year. You MUST STILL file the Affidavit on or before December 30, 2012, for the 2012 assessment year to fulfill the waiver you filed. Paying your maintenance fee on or before September 1, 2012, for the 2013 assessment year does not alleviate this requirement.
  - c) If you transfer ownership of a mining claim that is under a waiver for the current assessment year be sure to inform the new owner of the requirement to file the Affidavit of Labor for that assessment year. This requirement does not go away because you transferred the claim.
  - d) If you transfer ownership of a mining claim that is under a waiver for the current assessment year and the new owner does not qualify for a small miner waiver, the waiver is immediately cancelled and the new owner must pay the maintenance fee for that year prior to the upcoming September 1. They must also pay the maintenance fee for the new assessment year that begins on September 1.

2018-0007240 INFP 02/12/2018 02:31:55 PM Page 2 of 3

Form 3830-2 (January 2017)

#### **UNITED STATES** DEPARTMENT OF THE INTERIOR **BUREAU OF LAND MANAGEMENT**

#### FORM APPROVED MAINTENANCE FEE WAIVER CERTIFICATION

#### SEE INSTRUCTIONS ON PAGE 2

OMB NO. 1004-0114 Expires: January 31, 2020

2019 This small miner waiver is filed for the assessment year beginning on September 1, 2018 and ending on September 1,

- The undersigned and all related parties owned ten or fewer mining claims, mill, or tunnel sites located and maintained on Federal lands in the United States of America on September 1, 2018
- The undersigned have performed the assessment work required by law for each mining claim listed prior to filing this waiver and understand that by filing this form, the undersigned must file an affidavit of assessment work with the Bureau of Land Management (BLM) by the December 30th following the filing of this waiver.
- The undersigned understand that if the assessment work obligation has not yet come due under 30 U.S.C. 28 (for those claims in their first assessment year only), a notice of intent to hold reciting this condition must be recorded by the December 30th following the filing of this waiver.
- The undersigned understand that mill and tunnel sites may also be listed on this waiver and be waived from payment of the maintenance fee, and that a notice of intent to hold for these sites is required to be filed with the BLM by the December 30th following the filing of this waiver.
- The undersigned understand and acknowledge that pursuant to 43 U.S.C. 1212 and 18 U.S.C. 1001, the filing or recording of a false, fictitious, or fraudulent document with the BLM may result in a fine of up to \$250,000, a prison term not to exceed five years, or both.
- The mining claims, mill or tunnel sites for which this waiver from payment of the maintenance fees is requested are:

CLAIM OR SITE NAME	BLM RECORDATION SERIAL NUMBER
· CAMELOT #I	AMC 356454
2. CHMILOT #3	FIMC 256554
3. CHMELOT #3	AMC356555
4. CIMELOT #4	AMC 431562
5. CAMETOT IS	HMC 44 83 19
6. CAMELOT #6	HMC 44 23 20
7. CHMELOT #17	HMC 3565 66
8. CHMELOT TO	AMC 3565 67
9. CHALLOT	AMC 3565 68
10. CAMEROT TIO	AMC 44 83 21

The owner(s) (claimants) of the above mining claims and sites are:			
ADVANCED ENERGY+END	VIRONM ENTAL SYS	TEMS	INC.
ROY E. STEPHENS		Signature)	Stephens
(Owner's Mailing Address)	Brookhaven, St.	303(State)	(Zip Code)
(Owner's Name - Please Print)	(Owner's	Signature)	
(Owner's Mailing Address)	(City)	(State)	(Zip Code)
(Owner's Name - Please Print)		Signature)	
(Owner's Mailing Address)	(City)	U (State)	(Zip Code)
(Owner's Name - Please Print)	(Owner's	Signature)	
· (Owner's Mailing Address)	(City)	(State)	(Zip Code)
(Continued on page 2)		()	(

#### 2018-000724 P 02/12/2018 02:31:55 PM Page 3 of 3

(Owner's Name - Please Print)	(Owne	r's Signature)	
(Owner's Mailing Address)	(City)	(State)	(Zip Code)
(Owner's Name - Please Print)	(Owne	r's Signature)	
(Owner's Mailing Address)	(City)	(State)	(Zip Code)
(Owner's Name - Please Print)	(Owne	r's Signature)	
(Owner's Name - Please Print)	(Owne	TE 20	
(Owner's Name - Please Print)  (Owner's Mailing Address)	(Owne	(State)	(Zip Code)
		TE 20	(Zip Code)
	(City)	(State)	(Zip Code)

#### INSTRUCTIONS

18 U.S.C. 1001 and 43 U.S.C. 1212 make it a crime for any person knowingly and willfully to make to any department or agency of the United States any

- 1. This certification is made under the provisions of 43 U.S.C. § 1744 and 30 U.S.C. §28-28k and the regulations thereunder (43 CFR Part 3830).
- 2. The claimant(s) must fill in the dates in paragraph 1 for the beginning and ending of the assessment year for which this waiver is sought.
- 3. The claimant(s) must fill in the date in paragraph 2 for the beginning of the assessment year for which this waiver is sought.
- 4. All claim and site names and BLM serial numbers must be listed for the mining claims, mill sites, and tunnel sites for which the waiver is sought.
- 5. All owners of the mining claims, mill sites, and tunnel sites and their addresses must be given.

(Continued

false, fictitious or fraudulent statements or representations as to any matter within its jurisdiction.

- 6. This waiver form must be signed by all the claimants or their designated agent, in original form. If an agent is designated, a notarized designation of agent, signed by all of the claimants with proper address given, must be submitted with this waiver.
- 7. This form must be filed no later than September 1st for the upcoming assessment year in the BLM State Office where the mining claims or sites are recorded, or the waiver cannot be granted by the BLM. (Example: To obtain a waiver for the assessment year 2012, which begins on September 1, 2011, you must qualify for and file for a waiver no later than September 1, 2011, in the proper BLM State Office.)
- 8. For all mining claims which require assessment work, you must record an affidavit of labor on or before the December 30th immediately following the filing of this waiver. For all other mining claims or sites waived, you must record a notice of intent to hold on or before the December 30th immediately following the filing of this waiver.
- 9. Mill and tunnel sites may also be listed on this waiver and be waived from payment of the maintenance fee. A notice of intent to hold for these sites is required to be filed by the December 30th following the filing of this waiver.

STATE OF ARIZONA County of Yavapai

LESLIE M. HOFFMAN, County Recorder, in and for the County of Yavapai, State of Arizona, and custodian of the records of such office, do hereby certify that the foregoing is a full, true and correct copy of the record as same appears in my office.



IN WITNESS WHEREOF, I have hereunto set my hand and affixed my official seal in the City of Prescrit, County of Yavapai, State of Arizona, on this the day of March, A.D. 20

When Recorded, MAIL TO:

Roy Stephens 3499 Stratfield DR Brookhaven GA 30319-2350

2018-0007248 MFP
02/12/2018 02:31:55 PM Page: 1 of 3
Leslie M. Hoffman
OFFICIAL RECORDS OF YAVAPAI COUNTY \$15.00
ROY STEPHENS

**澳川 的过去式和过去式和过去式和过去分词 医克拉克氏病 医克拉克氏病 医** 

# Maintenanco Fee Waiver

Man Recorded Peaner

Mas to:

Roy Staphers

Start Flet D Dr.

BROWN AND WAY 30319

March 13, 2018

Dear Sir:

On February 12, 2018 you recorded the following documents for our company:

"Notice of Intent to Hold" 2018-000-7247"

2018-0007247

and

"MAINTENANCE FEE WAIVER CERTIFICATE" 2018 000 7248.

2018-0007248

PLEASE SEND A CERTIFIED COPY OF THESE DOCUMENTS TO:

ADVANCED ENGINEERING AND ENVIRONMENTAL SYSTEMS, INC. 3499 STRATFIELD DRIVE, BROOKHAVEN, GA 30319

PLEASE FIND CHECK FOR \$11.00 AND SELF-ADDRESSED ENVELOPE.

THANK YOU,

ROY E. STEPHENS, PRESIDENT

AEES, INC.

CLAIM NAME: "CAMELOT"

Pac 3119/18

ERPTANA TOW

2018-0007247
02/12/2018 02:31:55 PM Page: 1 of 2
Leslie M. Hoffman
OFFICIAL RECORDS OF YAVAPAI COUNTY \$10.00
ROY STEPHENS

## 國用 纵心的行用使用性处理性 机心性不匀构 多形式的 法的法律法 國田

When Recorded Return Document to:  ADVANCED ENERGY + FINVIRON MENTAL  SYSTEMS. TNC.  3499 STRAFFIED DR. STRAFFIELD DR.  BROOKHAVEN GA 30319	BLM Date Stamp	, XIX.	7018 APR -2	
Check here if this is a change of address.  Telephone:  E-mail Address:   ### Check here if this is a change of address.  ### Check here if this is a change of address.  #### Check here if this is a change of address.  ##################################	80		D E	5

Line No.	AMC NUMBER	CLAIM/SITE NAME	COUNTY RECORDER DATA (If available)	TWP	RNG	SEC
1		CAMELOT #5		8-N	1- W	14
2	448320	CHMETOLAR		8-N	1-W	14
3	448921	CHMFLOT #10		8 N	1-w	14
4						
5						
6						
7						
8						
9						
10						

Form: MCF110 Revised July 2014 Page 1 of 2



Proy Stephens 3499 STRATRIELD DR. ATLANTA, GA 30319



2018 APR - 2 P 2: 1°
PROENIX, ARIZGNA

Dept of Interior

BLM

ONE MICENTRAL AVE

PHOENIX, AZ 85004-4427

85004-442700

ակրդութինարդություրդի որուրդ անակության գ

## **United States Department of the Interior Bureau of Land Management**

Receipt

DIV OF LANDS, MINRLS & ENERGY ONE N CENTRAL AVE PHOENIX, AZ 85004 -4427 Phone: 602-417-9200

No:

4128718

Transaction #: 4242337

**Date of Transaction:** 04/03/2018

**CUSTOMER:** 

ROY E STEPHENS

3499 STRATFIELD DR NE

BROOKHAVEN,GA 30319-2530 US

LINE #	QTY	DESCRIPTION	REMARKS	UNIT PRICE	TOTAL	
1	1.00	LOCATABLE MINERALS / MINING CLAIMS- NOT NEW-UNADJUD,ONE AUTH NO. ONLY / MINING CLAIM MONEY RECEIVED CASES: AMC448319/\$30.00	NOI 2018/3 WAV	- n/a -	30.00	
	TOTAL:					

PAYMENT INFORMATION							
1	AMOUNT:	30.00	POSTMARKED:	N/A			
	TYPE:	CHECK	RECEIVED:	04/02/2018			
	CHECK NO:	1185					
	NAME:	STEPHENS, ROY E					
		3499 STRATFIELD DR NE					
		BROOKHAVEN GA 30319-2530 US					

	REMARKS
WAIVER DOESN'T APPEAR TO BE THE	E ORIGINAL

This receipt was generated by the automated BLM Collections and Billing System and is a paper representation of a portion of the official electronic record contained therein.

Form 3830-2 (January 2017)

# UNITED STATES DEPARTMENT OF THE INTERIOR BUREAU OF LAND MANAGEMENT



AMC 356454 AMC 356554 AMC 356566 FORM APPROVED OMB NO. 1004-0114

MAINTENANCE FEE WAIVER CERTIFICATION

AMC 431562

2018

#### SEE INSTRUCTIONS ON PAGE 2

- 1. This small miner waiver is filed for the assessment year beginning on September 1, 2017 and ending on September 1,
- 2. The undersigned and all related parties owned ten or fewer mining claims, mill, or tunnel sites located and maintained on Federal lands in the United States of America on September 1. 2014
- 3. The undersigned have performed the assessment work required by law for each mining claim listed prior to filing this waiver and understand that by filing this form, the undersigned must file an affidavit of assessment work with the Bureau of Land Management (BLM) by the December 30th following the filing of this waiver.
- 4. The undersigned understand that if the assessment work obligation has not yet come due under 30 U.S.C. 28 (for those claims in their first assessment year only), a notice of intent to hold reciting this condition must be recorded by the December 30th following the filing of this waiver.
- 5. The undersigned understand that mill and tunnel sites may also be listed on this waiver and be waived from payment of the maintenance fee, and that a notice of intent to hold for these sites is required to be filed with the BLM by the December 30th following the filing of this waiver.
- The undersigned understand and acknowledge that pursuant to 43 U.S.C. 1212 and 18 U.S.C. 1001, the filing or recording of a false, fictitious, or fraudulent document with the BLM may result in a fine of up to \$250,000, a prison term not to exceed five years, or both.
- 7. The mining claims, mill or tunnel sites for which this waiver from payment of the maintenance fees is requested are

	CLAIM OR SITE NAME	BLM RECORDATION SERIAL NUMBER
1.	Gamelot #1	VAMC 35, 64,54
2.	· · · · · · · · · · · · · · · · · · ·	Amc 35,65,54
3.	1 43	Amc 35, 65, 55
4.	NC 1 .	HME 35, 65, 66 L
5.	CAMelot # 7	Ame 35, 65, 67
6.	1. # B	AMC 35,65,68
7.	10 11 49	
8.		MC 43,15,62
9.	CAMELET # 4	AMC 43,15,62 431562
		•

The owner(s) (claimants) of the above mining claims and sites are

ADVANCED ENERGY & ENVIR	NONMENTAL Systems, INC
3499 STRATFIELD LOR. (Owner's Mailing Address)	^
(Owner's Name - Please Print)	Odvanced Energy & Existens, President Systems, Inc. (Owner's Signature)
(Owner's Mailing Address)	2 2017
(Owner's Name - Please Print)	(Owner's Sign Sign Sign Sign Sign Sign Sign Sign
(Owner's Mailing Address)	(City) : ※ (Sigo か) Code)
(Owner's Name - Please Print)	(Owner's Si Oure)
(Owner's Mailing Address)	(City) - (Sfile) (Zip Code)

(Continued on page 2)

7 0

(Owner's Signature)		(City) (State) (Zip Code)			By to make to any department or agency of the United States any seletion.
(Owner's Name - Please Print)	(Owner's Mailing Address) (Zip Code)		(Dwner's Maifing Address)	(Owner's Mailing Address)	8 U.S.C. 1001 and 43 U.S.C. 1212 make it a crime for any person knowingly and willfully to make to any department or agency of the United States any like, factions or frandulent statements or representations as to any matter within its jurisdiction.

# SNOTTERING



## UNITED STATES DEPARTMENT OF THE INTLINOR BUREAU OF LAND MANAGEMENT

#### MC NATIONWIDE CLAIMANT LISTING September 12, 2017

	AZ	National
Cust	CLAIMAN	Total
ADVANCED ENE & ENV SYSTEMS INC 3499 STRATFIELD DR NE		
BROOKHAVEN, GA 30319-2530	. 7	7

Run Date: 09/12/17

#### DEPARTMENT OF THE INTERI BUREAU OF LAND MANAGEMENT MINING CLAIMS

Run Time: 09:14 AM

#### MC Customer Information - With Serial No. and Claim Name **ACTIVE CLAIMS**

Page 1 of

Admin State:

AZ

Geo State:

AZ

ADVANCED ENE & ENV SYSTEMS INC

**CUSTOMER ID: 2212699** 

3499 STRATFIELD DR NE

BROOKHAVEN, GA 30319-2530

Serial No.	Claim Name/Number	Lead Serial No.	Disposition
AMC356454 —	CAMELOT NO 1	AMC356454 🛰	ACTIVE
AMC356554	CAMELOT #2	AMC356554 -	ACTIVE
AMC356555 🚽	CAMELOT #3	AMC356554	ACTIVE
AMC3565667	CAMELOT #7	AMC356566 -	ACTIVE
AMC356567	CAMELOT 8	AMC356566	ACTIVE
AMC356568 🗸	CAMELOT 9	AMC356566	ACTIVE
AMC431562 -	CAMELOT #4	AMC431562 ·	ACTIVE

Number of ACTIVE cases: 7

356454

When Recorded Return Document to:
ROY E STEPHENS
3499 STARTFIELD DR
ATLANTA, GA 30319
☐ Check here is this is a change of address.
Telephone: 404 262 0386
E-mail address: RSTEP 54332 € 901

2017-0042812 ADL
08/22/2017 10:18:08 AM Page: 1 of 2
Leslie M. Hoffman
OFFICIAL RECORDS OF YAVAPAI COUNTY \$15.00
ROY STEPHENS

## 

356554 356566 431562

AFFIDAVIT OF PERFORMANCE OF ANNUAL WORK				
1. State of Arizona, County of FUAPAL ss:  2. I (Name) ROY E. STEPHENS  3. Reside at (Address) 3499 STRATFIELD DR.	BLM Date Stamp	PHOENIX. ARIZO	WII SEP II P.	BLM RECEIVED
City ATLANTA County DEKLAB		NA	 m	FIC

State <u>GH</u>Zip <u>30319</u> being duly sworn, depose and say that I am a citizen of the United States, more than eighteen years of age, and that all of the facts set forth in this affidavit, subject to the provisions and penalties of 18 U.S.C. 1001 pertaining to the filing of false, fictitious, or fraudulent statements with the United States, are true and correct according to the best of my knowledge, information and belief.

4. Owner's name and address (If not shown in Items 1-3 above).

## ADVANCED ENERGY + ENVIRONENTAL SYSTEMS, INC.

5. That I am personally acquainted with the mining claim(s). The work and improvements were made by and at the expense of the owner(s) of said claim(s). Said contiguous group of claims, listed on this document, are situated in the

COLUMBIA (optional) Mining District; YAVAPAI County, Arizona.

Line No.	AMC NUMBER	CLAIM/SITE NAME	COUNTY RECORDER DATA (If available)	TWP	RNG	SEC
1	356454	CHMELOT #1	YAVAPAI, AZ	TBN	W	11
2	356554	11 " # 2	11 11		1, 10	11
3	356555	H 3	" "	16 0	11 11	1/2
4	35 65 66	457	11 11 11	11 25	11 11	14
5	35,65,67	tf 8	. 11 11 . 11	11 (1	11 11	. 14
6	35,65,68	# 9	11 11 11	11 11	11 11	14

Form: MCF108
Revised July 2014
Page 1 of 2



				BLM Date Stamp		PHOENIX, ARIZONA	BLM AZ STATE OF	
7	1/31562	CAMELOT # 4	YAVAPAL	AN	TON	-	7	
8			,					
9								
10			30					
7. That	t the following p	upon one or more of a contig claims for the benefit of all, if ersons were employed to pe DAVE BURNS & mprovements performed were STERRAIN, SA	not including the lo erform the work and TROBERT re:ESTABLIS MPLING	HING, I	ents describ	ING ANAL	- Y Z / A	
		Signature: Ruy E						
	teen C		<i>j</i> 1 dbilo, tillo	Pro	www.acetorner		20_1/_	- V
Notary	15	lever Cen		1	NOTAN IN	STEVEI Joiary Publ	IL. Catatricia	1200
My Cor	nmission Expire	es 64/08/2010	9	darwin class	CORNEL IN ACTION OF THE	Lation (	county con Expires , 2019	1
Arizona	of Land Mana a State Office m.gov/az	gement	No. of Clai Check No. Receipt No. For BLM Us	: <u>1120</u> :: <u>397</u>	x \$1 Init 5837	0 =	O //LL	ONE

Form: MCF108 Revised July 2014 Page 2 of 2 Mr. Eric Gong, **BLM** Phoenix, AZ

September 6. 2017

Dear Eric,

Would you kindly record the attached document, which is accompanied by a check for \$70.00 yable to the BLM for ording fee.

Regards.

Sincerely, payable to the BLM for recording fee.

Roy E. Stephens, President

Advanced Energy and Environmental Systems, Inc., claim name: Camelot. K, Stephens. 3499 Stratfield Dr. attents, Da 30319 Dureau of Land Management, State office One North Central Ave. Phoenix, AZ. 85004 ERIC GONG Room 85004\$4427 CO41

IK, Stephens 3499 Stratfield Dr. athur, Da 30319



0530 0001 0314 9700

Dureau of Sand Management, State office One North Central Ave. Ste. #800

Phoenix, AZ. 85004

ERIC GONG Room

*մենոլիկվ)][մեկերիլինոկ]իլիկիրինոիվ|կիլիկինիլիկի* 

## **United States Department of the Interior Bureau of Land Management**

Receipt

DIV OF LANDS, MINRLS & ENERGY ONE N CENTRAL AVE PHOENIX, AZ 85004 -4427 Phone: 602-417-9200

No:

3975831

Transaction #: 4085863
Date of Transaction: 09/12/2017

CUSTOMER:

ROY E STEPHENS
3499 STRATFIELD DR NE
ATLANTA,GA 30319-2530 US

LINE #	QTY	DESCRIPTION	REMARKS	UNIT PRICE	TOTAL
1	1.00	LOCATABLE MINERALS / MINING CLAIMS- NOT NEW-UNADJUD,ONE AUTH NO. ONLY / MINING CLAIM MONEY RECEIVED CASES: AMC356454/\$70.00	POL 2017/7	- n/a -	70.00
			TOTA	AL:	\$70.00

		PAYMENT INFORMATION		
1	AMOUNT:	70.00	POSTMARKED:	09/07/2017
	TYPE:	CHECK	RECEIVED:	09/11/2017
	CHECK NO:	1120		
	NAME:	STEPHENS, ROY E		
		3499 STRATFIELD DR NE		
		ATLANTA GA 30319-2530 US		

REMARKS	

This receipt was generated by the automated BLM Collections and Billing System and is a paper representation of a portion of the official electronic record contained therein.

356454 356554 356566 431562

When Recorded Return Document to:  704 F. STEPHENS  3499 STRATFIELD DR.  ATLA IVTA 30319
Check here is this is a change of address.  Telephone: 404-2620366  E-mail address: R 57EPBAOL COM

AFFIDAVIT OF PERFORMANCE OF ANNUAL WORK			701	CO
1. State of Arizona, County of YAVIAPAI ss:  2. I (Name) ROYE, STEPHENS  3. Reside at (Address) 3499 STRATFIELD, DR	BLM Date Stamp	PHOENIX, ARIZONA	116 VIC 1 5 PM 911	BLM AZ STATE OFF
City ATLANTA County DEKALB		3	: 47	Tion Circ
State GPZip 30319 being duly sworn, depose and say that I am eighteen years of age, and that all of the facts set forth in this affidavit, sub U.S.C. 1001 pertaining to the filing of false, fictitious, or fraudulent stateme correct according to the best of my knowledge, information and belief.  4. Owner's name and address (If not shown in Items 1-3 above).	ject to the provisions a	and pei	nalties	of 18

5. That I am personally acquainted with the mining claim(s). The work and improvements were made by and at the expense of the owner(s) of said claim(s). Said contiguous group of claims, listed on this document, are situated in the

COLUMBIA (optional) Mining District; YAVAPAI County, Arizona.

Line No.	AMC NUMBER	CLAIM/SITE NAME	COUNTY RECORDER DATA (If available)	TWP	RNG	SEC
1	356454	CAMELOT #1	JAVAPAI, AZ BK3949 P. 873	T&N	W	11
	356554	+4	YAVAPAI, AZ BK 3959 P. 949	TBN	W	11
3	356555	CAMELOT # 3	YAUFPAI, AZ BK 3959, P 950	TBN	W	11
4	356566	CAMELOT +7	HAVAPAI, AZ BK3961 P.3	TON	W	11
5	35, 65, 67	CAMELOT # 8	YAUFPHI, FIZ BK 3961, P. 4	TON	W	11
6	35, 65, 68	·	BK 3961 P 5	T8N	W	11

Form: MCF108 Revised July 2014 Page 1 of 2

Dekalb County My Commission Expires July 05, 2020

	BLM Date Stamp		BLM AZ STATE  7016 AUG 19 P
7 431562 CAMELOT4	IAVAPAI, AZ	TBN W	
8			7
9			
10			
6. That between the dates starting at 12 o'clock noon September 1, 20 16 at least \$ 4,000,00 dol upon said claim(s) or upon one or more of a contiguous a contiguous group of claims for the benefit of all, not 7. That the following persons were employed to perform DAVE BURNS +  8. That the work and improvements performed were:  5 + 00 10 G TERREIN, SAM	lars worth of work and impus group of claims for the bincluding the location work the work and improvem ROBERT Mc	rovements were dor penefit of all, wholly of the ents described here CLVPIN	ne and performed or partly outside of in:
9. Dated: 5-/7/6 Signature: Ros &			
By: ARXIS TO before me, a Notary Notary Public Allund To Defore me, a Notary		day of <u>AUGUST</u>	_20
My Commission Expires 15 200			
Bureau of Land Management Arizona State Office www.blm.gov/az	No. of Claims:  Check No.: 777  Receipt No.: 365  For BLM Use Only	x \$10 € Finit \$\frac{1}{3}	70.ºº
ALEXIS FALLEN Notary Public, Georgia			Form: MCF109

F Re

Form: MCF108 Revised July 2014 Page 2 of 2

This form is available from the Arizona Geological Survey and may be reproduced.

R. Stephens 3499 STRATSTELO DR. BLM AZ STATE OFFIGE
PHOENIX. ARIZONA CO STATE OFFIGE
PHOENIX. ARIZONA

ATLANTA METRO 300 17 AUG 2016 PM 4 L



Dapt of Interior

BUREAU OF LAND MANAGEMENT

BUREAU OF LAND MANAGEMENT

PRIZONA STATE OFFICE

I NORTH CENTRAL AVE SUITE 800

Phoenix, AZ 85004

## **United States Department of the Interior Bureau of Land Management**

Receipt

DIV OF LANDS, MINRLS & ENERGY ONE N CENTRAL AVE PHOENIX, AZ 85004 -4427 Phone: 602-417-9200

No:

3636713

**Transaction #: 3740581** 

Date of Transaction: 08/22/2016

**CUSTOMER:** 

ADVANCED ENERGY & ENVIRONMENTAL SYSTEMS INC

3499 STRATFIELD DR NE ATLANTA,GA 30319-2530 US

LINE #	QTY	DESCRIPTION	REMARKS	UNIT PRICE	TOTAL
1	1.00	LOCATABLE MINERALS / MINING CLAIMS-NOT NEW-UNADJUD,ONE AUTH NO. ONLY / MINING CLAIM MONEY RECEIVED CASES: AMC356454/\$70.00	WAIVER 2017 - 7 / POL 2016 - 7	- n/a -	70.00
			TOTA	AL:	\$70.00

		PAYMENT INFORMATION		
1	AMOUNT:	70.00	POSTMARKED:	08/17/2016
	TYPE:	CHECK	RECEIVED:	08/19/2016
	CHECK NO:	9778		
	NAME:	STEPHENS, ROY E	e w	
		3499 STRATFIELD DR NE ATLANTA GA 30319-2530 US		

REMARKS	

This receipt was generated by the automated BLM Collections and Billing System and is a paper representation of a portion of the official electronic record contained therein.



Form 3830-2 (October 2013)

CAMELOT

# UNITED STATES DEPARTMENT OF THE INTERIOR BUREAU OF LAND MANAGEMENT



356454 356566 356554 431562

FORM APPROVED OMB NO. 1004-0114 Expires: October 31, 2016

BLM RECORDATION SERIAL NUMBER

#### SEE INSTRUCTIONS ON PAGE 2

MAINTENANCE FEE WAIVER CERTIFICATION

- 1. This small miner waiver is filed for the assessment year beginning on September 1. 2016 and ending on September 1, 2017
- 2. The undersigned and all related parties owned ten or fewer mining claims, mill, or tunnel sites located and maintained on Federal lands in the United States of America on September 1, 2016.
- 3. The undersigned have performed the assessment work required by law for each mining claim listed prior to filing this waiver and understand that by filing this form, the undersigned must file an affidavit of assessment work with the Bureau of Land Management (BLM) by the December 30th following the filing of this waiver.
- 4. The undersigned understand that if the assessment work obligation has not yet come due under 30 U.S.C. 28 (for those claims in their first assessment year only), a notice of intent to hold reciting this condition must be recorded by the December 30th following the filing of this waiver.
- 5. The undersigned understand that mill and tunnel sites may also be listed on this waiver and be waived from payment of the maintenance fee, and that a notice of intent to hold for these sites is required to be filed with the BLM by the December 30th following the filing of this waiver.
- 6. The undersigned understand and acknowledge that pursuant to 43 U.S.C. 1212 and 18 U.S.C. 1001, the filing or recording of a false, fictitious, or fraudulent document with the BLM may result in a fine of up to \$250,000, a prison term not to exceed five years, or both.
- 7. The mining claims, mill or tunnel sites for which this waiver from payment of the maintenance fees is requested are:

CLAIM OR SITE NAME

CAMELOT #3 AMC 35,65,55			
		,	
•			
CAMELOT #7	AMC 35,	65,66	
CAMELOT H &	FMC 35.	65,67	
CAMELOT # 9	PM 2 35.	65, 68	
P. CAMELOT #4	PMC 43,	15,62	
The owner(s) (claimants) of the above mining claims and sites are:			Stephens,
		TROY	E Staphens
POVANCED EMERGY - ENVIRONM	ENTAL SYSTEMS, IM	70	
(Owner's Name - Please Print)	(Owner's Sig		
3499 STRATFIELD DR.	17+LANTA GA		30319
(Owner's Mailing Address)	(City)	(State)	(Zip Code)
Ac 483	(20m)		
(Owner's Name - Please Print) ENTERED S	,	gnature)	
B		2	C3
(Owner's Mailing Address)	(City)	(State)	(Zip Code)
			₹5
		=======================================	25
(Owner's Name - Please Print)	(Owner's Si	gnature)	
		70 P	
(Owner's Mailing Address)	(City)	(State)	(Zip Gode)
		17	ñí
(Owner's Name - Please Print)	(Owner's Si	gnature)	
(Owner's Name - Please Print)  (Owner's Mailing Address)	(Owner's Signature)	gnature)(State)	(Zip Code)

Form 3830-2 (October 2013)

# NITED STATES DEPARTMENT OF THE INTERIOR BUREAU OF LAND MANAGEMENT

451

MAINTENANCE FEE WAIVER CERTIFICATION

356 454 356 554 FORM APPROVED OMB NO. 1004-0114 Expires: October 31, 2016

431562

#### SEE INSTRUCTIONS ON PAGE 2

- 1. This small miner waiver is filed for the assessment year beginning on September 1, 2015 and ending on September 1, 2016
- 2. The undersigned and all related parties owned ten or fewer mining claims, mill, or tunnel sites located and maintained on Federal lands in the United States of America on September 1, 2015.
- 3. The undersigned have performed the assessment work required by law for each mining claim listed prior to filing this waiver and understand that by filing this form, the undersigned must file an affidavit of assessment work with the Bureau of Land Management (BLM) by the December 30th following the filing of this waiver.
- 4. The undersigned understand that if the assessment work obligation has not yet come due under 30 U.S.C. 28 (for those claims in their first assessment year only), a notice of intent to hold reciting this condition must be recorded by the December 30th following the filing of this waiver.
- 5. The undersigned understand that mill and tunnel sites may also be listed on this waiver and be waived from payment of the maintenance fee, and that a notice of intent to hold for these sites is required to be filed with the BLM by the December 30th following the filing of this waiver.
- 6. The undersigned understand and acknowledge that pursuant to 43 U.S.C. 1212 and 18 U.S.C. 1001, the filing or recording of a false, fictitious, or fraudulent document with the BLM may result in a fine of up to \$250,000, a prison term not to exceed five years, or both.
- 7. The mining claims, mill or tunnel sites for which this waiver from payment of the maintenance fees is requested are:

	CLAIM OR SITE NAME	BLM RECORDATION SERIAL NUMBER
1.	CAMELOT #1	AMC 35, 64, 54
2.	CAMELOT # 2	AMC 35, 65, 54
3.	CAMELOT #3	AMC 35, 65, 55
4.		, and the second
5.	CAMELOT #7	FMC 35,65,66
6.	CAMELOT H &	AMC 35,65, 67
7.	CAMELOT # 9	FMC 35,65, 68
8.	•	
9.	CAMELOT #4	AMC 43,15,62
10.		•

The owner(s) (claimants) of the above mining claims and sites are:				
FOURNCED ENERGY + ENVIRONMENT (Owner's Name - Please Print)	TAL SYSTEM	(Owner's Signati	Roy E )	Stephens, PRE VE. STEPHENS
34 99 STRATFIELD DR (Owner's Mailing Address)	FTLANTA (City)	, <b>(</b>	(State)	(Zip Code)
	,	7.5		
(Owner's Name - Please Print)		(Owner's Signate	ure)	3.
(Owner's Mailing Address)	(City)		(State)	(Zip Code)
(Owner's Name - Please Print)		(Owner's Signatu	ure) U	
(Owner's Mailing Address)	(City)	A	(State)	(Zip Code)
(Owner's Name - Please Print)		(Owner's Signatu	ure)	
(Owner's Mailing Address)	(City)	-	(State)	(Zip Code)
Continued on page 2)				NW

The second secon		*	.,.	
		,		
(Owner's Name - Please Print)	(Owner's Signature)			
(Owner's Mailing Address)	(City)	(State)	(Zip Code)	
(Owner's Name - Please Print)	(Owner's Signature)			
(Owner's Mailing Address)	(City)	(State)	(Zip Code)	
(Owner's Name - Please Print)	(Owner's Signature)			
(Owner's Mailing Address)	(City)	(State)	(Zip Code)	
(Owner's Name - Please Print)	(Owner's Signature)			
(Owner's Mailing Address)	(City)	(State)	(Zip Code)	
8 U.S.C. 1001 and 43 U.S.C. 1212 make it a crime for any person knowingly also, fictitious or fraudulent statements or representations as to any matter with		tment or agency of the l	United States ar	
INSTRUCTORY This certification is made under the provisions of 43 U.S.C. § 1744 and 30 U.The claimant(s) must fill in the dates in paragraph 1 for the beginning and end The claimant(s) must fill in the date in paragraph 2 for the beginning of the as All claim and site names and BLM serial numbers must be listed for the minimal All owners of the mining claims, mill sites, and tunnel sites and their addresses. This waiver form must be signed by all the claimants or their designated agent agent, signed by all of the claimants with proper address given, must be submarked. This form must be filed no later than September 1st for the upcoming assessment recorded, or the waiver cannot be granted by the BLM. (Example: To obtain a you must qualify for and file for a waiver no later than September 1, 2011, in For all mining claims which require assessment work, you must record an affiling of this waiver. For all other mining claims or sites waived, you must record.	ding of the assessment year for white sessment year for which this waive ing claims, mill sites, and tunnel sites must be given.  It, in original form. If an agent is denitted with this waiver.  The ment year in the BLM State Office was waiver for the assessment year 20 the proper BLM State Office.)	ch this waiver is soughter is sought. es for which the waiver esignated, a notarized deveree the mining claims 12, which begins on Section 20th immediately	is sought. esignation of s or sites are ptember 1, 201	

following the filing of this waiver.

9. Mill and tunnel sites may also be listed on this waiver and be waived from payment of the maintenance fee. A notice of intent to hold for these sites is required to be filed by the December 30th following the filing of this waiver.

FOR OFFICIAL USE ONLY

When Recorded Return Document U.

ROY E STEPHENS
STRATFIELD OR.
A+LANTA, GA 30319
☐ Check here is this is a change of address.
Telephone: 404-262-0386
E-mail address: 54332 @ MOL COM
-> RStep 54332 E Au COM

AFFIDAVIT OF PERFORMANCE OF ANNUAL WORK			7015	- CO
1. State of Arizona, County of YAVAPAI ss: 2. I (Name) ROY E. Stephens	BLM Date	DENIX. /	AUG 28	RECEI AZ STA
3. Reside at (Address) 3499 STRATFIELD DR.	Stamp	ARIZON	<del>ا</del> بب	VEO SE
City ALANTA, GA County DEKALB		A	<u>~</u>	E
State GA Zip 303 4 heing duly sworn, denose and say that Lan	a a aitiman af the	Heite d Ote (		

ly sworn, depose and say that I am a citizen of the United States, more than eighteen years of age, and that all of the facts set forth in this affidavit, subject to the provisions and penalties of 18 U.S.C. 1001 pertaining to the filing of false, fictitious, or fraudulent statements with the United States, are true and correct according to the best of my knowledge, information and belief.

4. Owner's name and address (If not shown in Items 1-3 above).

HOUANCED ENERGY & ENURONMENTAL SYSTEMS, FNC.

3199 STRATFIELD DRIVE A+LANTA, GA 30319

5. That I am personally acquainted with the mining claim(s). The work and improvements were made by and at the

expense of the owner(s) of said claim(s). Said contiguous group of claims, listed on this document, are situated in the

COLVABIN (optional) Mining District; VAVADAI County, Arizona.

Line No.	AMC NUMBER	CLAIM/SITE NAME	COUNTY RECORDER DATA (If available)	TWP	RNG	SEC
1	356454	CAMELOT # 1	VAVAPAI, AZ 13K3744 p. 873	TEN	w	11
2	356554	CAMELOT # Z	9AVAPAI, AZ OK3959 P. 949	TEN	w	11
3	354555	CAMELOT #3	YAVAPAI, AZ BK 3959 P 950	TEN	W	111
4	356566	CAMELLI# 7	4/1/10 PP1, A2 BK3961 P. 3	T East	w	11
5	356567	CAMELOT # 8	YAVA PAL, 172 BK 3961, P 7	TEN	W	11
6	356568	CAMELOTHA	YAVAPAL, AZ BK 3961 P5	T8N	w	17

Form: MCF108 Revised July 2014 Page 1 of 2

				BLM Date Stamp		PHOENIX, ARIZONA	2015 AUG 28 P 3: 3	BLM AZ STATE SEELS
7	43,1562	CAME LOT#4	YAVAPAL, I	12	TEN	W	11	
8			/	,				
9								
10			, ,			**************************************		
3. That	the work and	DAVE BURNS + Improvements performed were	PUBERT A e: B MARKIN	MACEL GS 5	VAIN	TERR	HIN,	
	rampling,	digging + AN Signature: Ruy E Ste	ALYZING	ADVAN	CEO ENC.	NEFRINE	. Jr	
Зу:		SWORN TO before me, a Not			_ day of _CC		20_ 5	
My Con	nmission Expi	res <u>NOV. 30</u>	,2015			,		
Arizona	of Land Man a State Office m.gov/az		Check No Receipt N		7x \$			

Form: MCF108 Revised July 2014 Page 2 of 2

### CERTIFIED MAIL

R. Stephens 3499 STRATFIELD PR. ALLANTA, GA 30319







PAIDA ATLANTA, GA 30338 AUG 24, 15 AMOUNT

**D./4**R2304H107689-06

BLM A TE 07005 0920 0000 6965 5995

2015 AUG 28 P 2: 54

PHOENIX, ARIZONA

DEPT. OF INTERIOR
BUREAU OF LAND MANAGEMENT
ARIZONA STATE OFFICE
I NORTH CENTRAL AVE. SUITE 800
Phoenix, AZ 85004

թիկիրիվերուովՈՒՈւՈւՈւՈւՈւՈՒՈՒՈՒՈՒ

BFW AN STATE DEFICE RECEIVED

2015 AUG 28 P 3: 31

PHOENIX, ARIZONA

:: 261171338::11000000263217#9530

CAMELOT

ADV. ENG. ENVIR.

Roy E. Stephens M

PAY TO RECORDER YAVAPAICOUNTY, AZ \$ 70.00

LOIS M. STEPHENS 08-80 ROY E. STEPHENS PH. 404-262-0386 3499 STRATFIELD DRIVE NE ATLANTA, GA 30319

AFFMENDUIT OF WORK

ASSOCIATED CREDIT UNION Better than a Bank.

Atlanta, Georgia

DATE 8-24-15

9530

64-7133/2611



## YAVAPAI COUNTY RECORDER

1015 FAIR STREET, RM. 228 PRESCOTT, AZ 86305 (928) 771-3244 FAX (928) 771-3258

DATE: August 27th, 2015

TO: ROY STEPHENS 3499 STRATFIELD DR ATLANTA, GA 30319

RE: ADL

The above-referenced document is being returned to you WITHOUT being recorded for the following reason(s):

NOTES: THE FEE TO RECORD THE AFFIDAVIT OF LABOR IS \$15.00 AS LONG AS THE DOCUMENT IS 5 PAGES OR LESS NO MATTER HOW MANY CLAIM NAMES ARE LISTED. THERE IS NOT A FEE FOR EACH CLAIM NAME LISTED; ALL ARE INCLUDED IN THE BASIC \$15.00 FEE.

PLEASE SEE THE ENCLOSED FEE SCHEDULE.

REASON FOR

NOTE: FILIPANT.

Second Refer DANT.

CORRECT LIFERTIS

CORRECT LIFERTIS

Sent

BLM AZ STATE OFFICE

2015 SEP -8 P 1: 51

PHOENIX, ARIZONA

If you wish your document recorded, please correct as noted above and return to this office with the **proper fees and/or paperwork**.

Thank you,

Check #: 9530

Tamera Deputy Recorder

When R	Recorded	Return	Documen	to:
--------	----------	--------	---------	-----

AUY E STEPHENS

3499 STRATFIELDDRIVE

THINKUTA, GIR 30319

☐ Check here is this is a change of address.

Telephone: 404-262- 6386

E-mail address: RStep 54332 @ AOL. CEM

AFFIDAVIT OF PERFORMANCE OF ANNUAL WORK		3	201	
1. State of Arizona, County of YAVAPAI ss: 2. I (Name) TRUYE. STEPHENS 3. Reside at (Address) 3+99 STRATFIED PRIVE	BLM Date Stamp	Idenix, arizo	5 SEP -8 P	RECEIVED MAZ STATE OF
City ATLANTA County DEKALB		D	on	E

State A Zip 30319 being duly sworn, depose and say that I am a citizen of the United States, more than eighteen years of age, and that all of the facts set forth in this affidavit, subject to the provisions and penalties of 18 U.S.C. 1001 pertaining to the filing of false, fictitious, or fraudulent statements with the United States, are true and correct according to the best of my knowledge, information and belief.

4. Owner's name and address (If not shown in Items 1-3 above). 「月DレドルでEの 「ENEREY サ

EVIRONMENTAL SYSTEMS, INC.

5. That I am personally acquainted with the mining claim(s). The work and improvements were made by and at the expense of the owner(s) of said claim(s). Said contiguous group of claims, listed on this document, are situated in the

Co LUNBIA (optional) Mining District; YAVAPAI County, Arizona.

Line No.	AMC NUMBER	CLAIM/SITE NAME	COUNTY RECORDER DATA (If available)	TWP	RNG	SEC
1	356454	CAMELOT # 1	YAVAPAJ, AZ	TON	W	11
2	356554	CAMELOT # 2	YAVAPAI, AZ	TEN	W	11
3	356555	CAMELOTH 3	YAVAPAI, MZ	TEN	10	11
4	25 65,66	CAMELOT#7	YAVAPAI, AZ	TEN	w	33
5	3565,67	CAMFLOT # 8	YALAPAI, AZ	TON	w	11
6	356568	CAMELOT H 9	YAVAPAI, AZ	T81	w	11

Form: MCF108 Revised July 2014 Page 1 of 2

The state of the s			
BLM Date Stamp	PHOENIX, A	2015 SEP -8	BLM AZ STAT
	RIZ	U	
		**	77
CONTRACTOR OF THE PROPERTY OF		S	0

7	43,1562	CAMELOT # 4	YAVAPAI AZ	TEN	w	
8				The state of the s		
9					and the color of god consumers to the color	
10						

6. That between the dates starting at 12 o'clock noon on September 1, 20 1 4 and ending at 12 o'clock noon on September 1, 20 15 at least \$ 4,000 oo dollars worth of work and improvements were done and performed upon said claim(s) or upon one or more of a contiguous group of claims for the benefit of all, wholly or partly outside of a contiguous group of claims for the benefit of all, not including the location work.

7. That the following persons were employed to perform	the work and improv	ements described herein:
DAVE BURNS + TROBERT		The state of the s
8. That the work and improvements performed were:	STABLISHIN	E, MARKINES,
Studying TERRAIN, SAMPLI	NG	
9. Dated: 8-31-15 Signature: Rg E	Stephus	
SUBSCRIBED AND SWORN TO before me, a Notary I	oublic, this 3	day of August 20 (5
By: Jessia N Bass		Les merchanist (timent l'incredition metti incredit incredit passeré l'incredit incredit l'incredit incredit in
Notary Public Come N Boxes		JESSICA N BASS Notary Public, Georgia Fulton County
My Commission Expires Sept. 17, 2018	}	My Commission Expires September 17, 2018
	No. of Claims:	x \$10 =
Bureau of Land Management Arizona State Office	Check No.:	
www.blm.gov/az	Receipt No.:	
	For BLM Use Only	

Form: MCF108 Revised July 2014

Page 2 of 2

P. Stephens 3499 STRATFIELD DRIVE ATLANTA, GA.



PAID AT LANTA, GA
30341
AUG 31, 15
AMOUNT
\$3.94

RECEIVED AZ STATE OFFICE

2015 SEP -8 P 1:39

7014 0510 0002 1880 1349

PHOENIZONA OF LAND MANAGEMENT DURIENU OF LAND MANAGEMENT ARIZONA STATE OFFICE SUITE 800

PhOENIX, AL 85004-4427



CERTIFIED MAIL.

**Bureau of Land Management** 

Oct 1, 2015

356 454 356 554 356 566

Re: Affidavit of Annual Work

Advanced Energy and Environmental

431562

Systems, Inc

.2015 - 0042336

3394118

Dear Sir:

On 9-30-15 Eran Reyman of the BLM telephoned that a copy of the above Affidavit had been mailed to the BLM, but that the required check for \$70.00 for seven mailing claims to be recorded with the BLM had an incorrect payee listed.

The enclosed check is submitted to correct the above error, and is properly made payable to the BLM.

Please accept the enclosed check which names the BLM as payee.

Kindly dispose of the original check.

Thank you for correcting this error wherein the original check was made payable to Yavapai County.

Sincerely,

Roy Stephens, President

Advanced Energy and Environmental Systems, Inc.

RECEIPT #3407993

OCT 0 8 2015

2015 OCT -5 P 3: 28

Vhen Recorded Return	Document to:	Leslie M. H OFFICIAL RE	offman CORDS OF	ADL AM YAVAPAI CO		5.00
KCY ESTI	PHENS	THE THE SHE	HAR 140'14			AND AND ADDRESS OF
3499 STRATE	15-DARILE		IL M Mtm 11			
AHLKETA, GA	730314					
Gheck here is this is	s a change of address.					
elephone: 404 - 2	61-6386		•			
-mail address: RS+e	<u>ρ 54332 € πεί. ς</u>	e /M		145. 152.		
a service and the service of the ser		1				
FFIDAVIT OF PERFO	RMANCE OF ANNUAL WO	RK		were of waterfellings and desired to be a substitute by the substitute of the substi	3 5	
State of Arizona, Cou	inty of YAVAPAL	\$ <b>5</b> .	30-12(12		DENI)	
2.1 (Name)	E. STEPHENS	under deren prophesialistische Statische Austral dere Weite die Britischen, wender er mittel befollte.	Date Stamp		A -5	
•	3494 STRATFIC	DRIVE			ס 🖺	Ē
.,	THE PAST WINDS FOR THE WARREN WARREN TO A SECTION OF THE WARREN CONTRACTOR OF THE WARRENCE THE W	The state of the s	j		<u> </u>	(1)
			1			201
na ary panggangang na		rala			3: 28 NA	(3)
	County DE	•	The second secon	munit tappa suundu undestala katuttiisekuskia)	00	1 To 4  1 To 8  House of the Associate product of the Associate of the Ass
State <u>CR</u> Zlp <u>305</u> eighteen years of age, of J.S.C. 1001 pertaining correct according to the	County DE  Graph Deing duly sworn, depend that all of the facts set for to the filling of false, fictitious, best of my knowledge, infordedress (if not shown in Items	oose and say that I a rth in this affidavit, s , or fraudulent state mation and belief.	ubject to the ments with	n of the Unit ne provision the United t	ed States, s and pend States, are	more than alties of 18 true and
Bitate <u>A Zip 30 3</u> eighteen years of age, a J.S.C. 1001 pertaining correct according to the 4. Owner's name and a	<u>Bi 9</u> being duly sworn, dep and that all of the facts set fo to the filing of false, fictitious best of my knowledge, infor ddress (if not shown in Items	nose and say that I a rth in this affidavit, s , or fraudulent state mation and belief. s 1-3 above)	ubject to the ments with	n of the Unit ne provision the United t	ed States, s and pend States, are	more than alties of 18 true and
Bitate <u>A Zip 30 3</u> eighteen years of age, a J.S.C. 1001 pertaining correct according to the 1. Owner's name and a <u>EVIRONMEN</u> 5. That I am personally	<u>3i 9</u> being duly sworn, dep and that all of the facts set fo to the filing of false, fictitious best of my knowledge, infor	nose and say that I arth in this affidavit, so, or fraudulent state mation and belief.  1-3 above)/7/2  T.A. C.  Italim(s). The work a guous group of clain	nubject to the ments with the second contract of the second contract	n of the Unit ne provision the United S	ed States, s and pend States, are	more than elties of 18 true and
State A Zip 30 Signteen years of age, of J.S.C. 1001 pertaining correct according to the comer's name and a EVIRONALENCE. That I am personally expense of the owner(s	Big being duly sworn, depand that all of the facts set fo to the filing of false, fictitious best of my knowledge, infonderess (if not shown in Items TAL SYSTEMS, acquainted with the mining of said claim(s). Said contig	nose and say that I arth in this affidavit, so, or fraudulent state mation and belief.  1-3 above)/7/2  T.A. C.  Italim(s). The work a guous group of clain	nd improvens, listed or	n of the Unitine provision the United S	ed States, s and pend States, are	more than elties of 18 true and
State CR ZIP 3C Signteen years of age, a J.S.C. 1001 pertaining correct according to the Conner's name and a EVIRONMENT.  That I am personally expense of the owner(see LUIDIS IN AMC AND AMERICAN AMERIC	being duly sworn, depand that all of the facts set fo to the filing of false, fictitious best of my knowledge, infonderes (if not shown in Items of AL SYSTEMS, acquainted with the mining of said claim(s). Said contiguous (optional) Mining District;	nose and say that I arth in this affidavit, so, or fraudulent state mation and belief.  1-3 above)/7/2  TLC C.  Islaim(s). The work a guous group of claim  YPV/PPAI  COUNTY RECOR	nd improvens, listed or	of the United the United Secondary	ed States, s and pend States, are states, are smade by nent, are s. Arizona.	more than alties of 18 true and y
State CR ZIP 3C 3 sighteen years of age, a U.S.C. 1001 pertaining correct according to the Comer's name and a EVIRONMENT.  That I am personally expense of the owner(see Colombia 14)  Colombia 14  AMC No. NUMBER	being duly sworn, depand that all of the facts set fo to the filling of false, fictitious best of my knowledge, infordedress (if not shown in Items of AL SYSTEMS, acquainted with the mining of of said claim(s). Said contiguous (optional) Mining District;  CLAIM/SITE NAME	tose and say that I arth in this affidavit, is or fraudulent state mation and belief.  1-3 above). 77/20  TAC C.  Ilaim(s). The work a guous group of claim  YAVAPAI  COUNTY RECORD	nd improvens, listed or	of the United the United Service American	ed States, s and pend States, are made by nent, are s. Arizona.	more than alties of 18 true and y d-
Estate GR Zip 3C Seighteen years of age, a J.S.C. 1001 pertaining correct according to the 4. Owner's name and a EVIRONMENTS. That I am personally expense of the owner(see CC LUNGIA)  AMC NO. NUMBER  1 356454	Big being duly sworn, depend that all of the facts set for to the filling of false, fictitious best of my knowledge, infordedress (if not shown in Items of AL SYSTEMS, acquainted with the mining of said claim(s). Said contig (optional) Mining District;  CAMELOT #- 1  CHIMELOT #- 2	rth in this affidavit, so, or fraudulent state mation and belief.  1-3 above). 777  TACC  Italim(s). The work a guous group of claim  YAVAPAI  COUNTY RECORD DATA (if available y AVA PAI	nubject to the ments with the province of the	m of the United the United State County,	ed States, s and pend States, are states, are states. Arizona.	more than alties of 18 a true and y 4— and at the ituated in the
State GR Zip 3C Seighteen years of age, a U.S.C. 1001 pertaining correct according to the 4. Owner's name and a EVIRONMENTS. That I am personally expense of the owner(see CC LUNGIA AMC NUMBER 1 356454	BIG_being duly sworn, depand that all of the facts set fo to the filling of false, flotitious best of my knowledge, infordedress (if not shown in Items TAL SYSTEMS, acquainted with the mining of said claim(s). Said contiguous (optional) Mining District;  CAMELOT # 1  CAMELOT # 2  CAMELOT # 3	rth in this affidavit, so, or fraudulent state mation and belief.  1-3 above). 77.0  TAC.  Italim(s). The work a guous group of claim  YAVAPAI  YAVAPAI  YAVAPAI	nd improvens, listed or	m of the United the United State United Stat	ed States, s and pens States, are made by nent, are s Arizona.	more than alties of 18 true and

YAVAPAI, AZ

356568 CAMELOT H 9

Form: MCF108 Revised July 2014 Page 1 of 2

60

T81

ADL

	 1	Ĩ		
BLM Date Stamp		PHOENIX, ARIZONA	2015 OCT -5 P 3: 28	

7	43,1562	CAMELOT # 4	YAVAPAI, AZ	TON	LU	11
8			,			
9						
10						

6. That between the dates starting at 12 o'clock noon on September 1, 20 14 and ending at 12 o'clock noon on September 1, 20 15 at least \$ 4.000 dollars worth of work and improvements were done and performed upon said claim(s) or upon one or more of a contiguous group of claims for the benefit of all, wholly or partly outside of a contiguous group of claims for the benefit of all, not including the location work.

7. That the following persons were employed to perform the work and improve	ements described herein:
DALE BURNS + TREBERT MEELVAIN	
8. That the work and improvements performed were: 25THB LISITIO	6 MARKILES.
Studying TERRAIN, SAMPLING	
9. Dated: 8-31-15 Signature: Ra E Stephus	
SUBSCRIBED AND SWORN TO before me, a Notary Public, this	day of A1215 20 (5
By: Jessich N Bass	
Notary Public Come N Boxes	JESSICAN BASS Notary Public, Georgia Fultion County
My Commission Expires Sept. 17, 2018	My Commission Expuss September 17, 2018
	· · · · · · · · · · · · · · · · · · ·

Bureau of Land Management Arizona State Office www.bim.gov/az No. of Claims: 7 x \$10 = \$70.00

Check No.: 9559 Init. A. A. Receipt No.: 3407993

For BLM Use Only

Form: MCF108 Revised July 2014 Page 2 of 2 REStephens
3499 Stent FIELD DRIVE
HTLANTA, GA 30319

#TLANTA METRO 300



BUREAU OF LOND MANAGEMENT

AZ STATE OFFICE

ONE NORTH CENTRAL AVE SUIT 800

PHOENIX, FIRIZONA 85004 - 4427



## **United States Department of the Interior Bureau of Land Management**

Receipt

LANDS/RECREATION & PLANNING ONE N CENTRAL AVE PHOENIX, AZ 85004 -2203 Phone: 602-417-9200

No:

3407993

Transaction #: 3506706

Date of Transaction: 10/06/2015

**CUSTOMER:** 

ROY E STEPHENS

3499 STRATFIELD DR NE ATLANTA,GA 30319-2530 US

LINE #	QTY	DESCRIPTION	REMARKS	UNIT PRICE	TOTAL
1	1.00		POL - 7 2015	- n/a -	70.00
			TOTA	AL:	\$70.00

	PAYMENT INFORMATION						
1	AMOUNT:	70.00	POSTMARKED:	10/02/2015			
	TYPE:	CHECK	RECEIVED:	10/05/2015			
	CHECK NO:	9559					
	NAME:	STEPHENS, ROY					
		3499 STRATFIELD DR NE					
		ATLANTA GA 30319-2530 US	*				

REMARKS	

This receipt was generated by the automated BLM Collections and Billing System and is a paper representation of a portion of the official electronic record contained therein.



Form 3830-2 (October 2013)

1.

2.

CAMELOT

CAIMELOT

### UNITED STATES 2326 DEPARTMENT OF THE INTERIOR BUREAU OF LAND MANAGEMENT

### MAINTENANCE FEE WAIVER CERTIFICATION

an

Amc 356454 356554 356566

> FORM APPROVED OMB NO. 1004-0114 Expires: October 31, 2016

BLM RECORDATION SERIAL NUMBER

MMC 356454

#### SEE INSTRUCTIONS ON PAGE 2

- . This small miner waiver is filed for the assessment year beginning on September 1, 2014 and ending on September 1, 2015
- 2. The undersigned and all related parties owned ten or fewer mining claims, mill, or tunnel sites located and maintained on Federal lands in the United States of America on September 1, 2004
- 3. The undersigned have performed the assessment work required by law for each mining claim listed prior to filing this waiver and understand that by filing this form, the undersigned must file an affidavit of assessment work with the Bureau of Land Management (BLM) by the December 30th following the filing of this waiver.
- 4. The undersigned understand that if the assessment work obligation has not yet come due under 30 U.S.C. 28 (for those claims in their first assessment year only), a notice of intent to hold reciting this condition must be recorded by the December 30th following the filing of this waiver.
- 5. The undersigned understand that mill and tunnel sites may also be listed on this waiver and be waived from payment of the maintenance fee, and that a notice of intent to hold for these sites is required to be filed with the BLM by the December 30th following the filing of this waiver.
- 6. The undersigned understand and acknowledge that pursuant to 43 U.S.C. 1212 and 18 U.S.C. 1001, the filing or recording of a false, fictitious, or fraudulent document with the BLM may result in a fine of up to \$250,000, a prison term not to exceed five years, or both.
- 7. The mining claims, mill or tunnel sites for which this waiver from payment of the maintenance fees is requested are:

CLAIM OR SITE NAME

3. CAWIELO, # 3	AMO	356555	
4.		48000	
5. CAMELOT #7	AWC	356566	
6. CAMELOT # 8		35 65 67	
7. CAMELOT #9		356568	
8.			
9.			
10.		×	
The owner(s) (claimants) of the above mining claims and sites are:  Advanced Enercy + Environmental sy	Te	Y: Cog & Stephe RESIDENT	m4,
(Owner's Name - Please Print)		wner's Signature)	
3499 STRATFIELD DR.	ATLANTA	GA	30319
(Owner's Mailing Address)	(City)	(State)	(Zip Code)
(Owner's Name - Please Print)  (Owner's Mailing Address)	(City)	wner's Signature)(State)	(Zip Code)
(Owner's Name - Please Print)	(0)	wner's Signature)	8
(Owner's Mailing Address)	(City)	(State)	(Zip Code)
		W 29	RECE
(Owner's Name - Please Print)	(O	wner's Signature)  U (State)	IVED ATE O
(Owner's Mailing Address)	(City)	(State)	(Zip Code)
(Continued on page 2)  SEP 12  BY:	2014	10	9(23/2 fr

(Owner's Name - Please Print)	(Owr	ner's Signature)	
(Owner's Mailing Address)	(City)	(State)	(Zip Code
(Owner's Name - Please Print)	(Own	ner's Signature)	
(Owner's Mailing Address)	(City)	(State)	(Zip Code
(Owner's Name - Please Print)	(Owi	ner's Signature)	
(Owner's Mailing Address)	(City)	(State)	(Zip Code
(Owner's Name - Please Print)	(Owi	ner's Signature)	
(Owner's Mailing Address)	(City)	(State)	(Zip Code

#### INSTRUCTIONS

- 1. This certification is made under the provisions of 43 U.S.C. § 1744 and 30 U.S.C. §28-28k and the regulations thereunder (43 CFR Part 3830).
- 2. The claimant(s) must fill in the dates in paragraph 1 for the beginning and ending of the assessment year for which this waiver is sought.
- 3. The claimant(s) must fill in the date in paragraph 2 for the beginning of the assessment year for which this waiver is sought.
- 4. All claim and site names and BLM serial numbers must be listed for the mining claims, mill sites, and tunnel sites for which the waiver is sought.
- 5. All owners of the mining claims, mill sites, and tunnel sites and their addresses must be given.
- 6. This waiver form must be signed by all the claimants or their designated agent, in original form. If an agent is designated, a notarized designation of agent, signed by all of the claimants with proper address given, must be submitted with this waiver.
- 7. This form must be filed no later than September 1st for the upcoming assessment year in the BLM State Office where the mining claims or sites are recorded, or the waiver cannot be granted by the BLM. (Example: To obtain a waiver for the assessment year 2012, which begins on September 1, 2011, you must qualify for and file for a waiver no later than September 1, 2011, in the proper BLM State Office.)
- 8. For all mining claims which require assessment work, you must record an affidavit of labor on or before the December 30th immediately following the filing of this waiver. For all other mining claims or sites waived, you must record a notice of intent to hold on or before the December 30th immediately following the filing of this waiver.
- 9. Mill and tunnel sites may also be listed on this waiver and be waived from payment of the maintenance fee. A notice of intent to hold for these sites is required to be filed by the December 30th following the filing of this waiver.

BLM AZ STATE OFFICE

1014 AUG 29 P 1: 10

PHOENIX, ARIZONA

FOR OFFICIAL USE ONLY

#### NOTICES

The Privacy Act and 43 CFR 2.48(d) require that you be furnished the following information in connection with the information requested by this form.

AUTHORITY: 30 U.S.C. 28f and 43 CFR part 3835 permit collection of the information requested by this form.

PRINCIPAL PURPOSE: The BLM will use the information you provide to verify that the owner(s) (claimants(s)) of a mining claim has/have complied with 30 U.S.C. 28f and 43 CFR part 3835 and is/are entitled to perform assessment work in lieu of paying the maintenance fee for the mining claims listed on this form.

ROUTINE USES: The BLM will only disclose this information in accordance with the provisions at 43 CFR 2.56(b) and (c). EFFECT OF NOT PROVIDING INFORMATION: Disclosure of the requested information is required by 30 U.S.C. 28f and 43 CFR part 3835 for those claimants qualified to request the small miner waiver allowed. Failure to submit all the requested information or to complete this form will delay the BLM's processing of the form and may preclude the BLM's acceptance of the maintenance fee waiver request, which may result in forfeiture of the mining claim or site by the claimant.

#### The Paperwork Reduction Act requires us to inform you that:

The BLM collects this information to determine whether or not you are qualified for waiver of maintenance fees. Submission of the requested information is necessary to obtain or retain a benefit.

You do not have to respond to this or any other Federal agency-sponsored information collection unless it displays a currently valid OMB control number.

**BURDEN HOURS STATEMENT:** Public reporting burden for this form is estimated to average 20 minutes per response, including the time for reviewing instructions, gathering and maintaining data, and completing and reviewing the form. You may submit comments regarding the burden estimate or any other aspect of this form to: U.S. Department of the Interior, Bureau of Land Management (1004-0114), Bureau Information Collection Clearance Officer (WO-630), Mail Stop 401 LS, 1849 C St., N.W., Washington, D.C. 20240.

Roy Stephens 3489 STRATFIELD DI ATLANTA, GA 30319





7014 0510 0002 1880



85004

) S Dept of Interior,

65004442700

CENTRAL AVE ARBOT D

Phoenix, AZ 85004 - 2703

1442700 րուսարիարիկութիրիսովասիթիկութին

Rey Stephens 3489 STRATFIELD DI ATLANTA, GA 30310 CERTIFIED MAIL.







U.S. POSTAGE PAID ATLANTA GA 3034! AUG 27. 14 AMOUNT

\$6.49

7014 0510 0002 1880 1318

1000

85004

PORT OF THE PROPERTY OF THE PR

To Attn: Leean MyERS

BLM
LANDS RECREATION & PLANNINGENIX, ARECEIVED
One M. CENTRAL AVE ARROW

Phoenix, AZ 85004 - 2700

Immorphishiphilliphilliphilliphilliphilliphilliphilliphilliphilliphilliphilliphilliphilliphilliphilliphilliphilliphilliphilliphilliphilliphilliphilliphilliphilliphilliphilliphilliphilliphilliphilliphilliphilliphilliphilliphilliphilliphilliphilliphilliphilliphilliphilliphilliphilliphilliphilliphilliphilliphilliphilliphilliphilliphilliphilliphilliphilliphilliphilliphilliphilliphilliphilliphilliphilliphilliphilliphilliphilliphilliphilliphilliphilliphilliphilliphilliphilliphilliphilliphilliphilliphilliphilliphilliphilliphilliphilliphilliphilliphilliphilliphilliphilliphilliphilliphilliphilliphilliphilliphilliphilliphilliphilliphilliphilliphilliphilliphilliphilliphilliphilliphilliphilliphilliphilliphilliphilliphilliphilliphilliphilliphilliphilliphilliphilliphilliphilliphilliphilliphilliphilliphilliphilliphilliphilliphilliphilliphilliphilliphilliphilliphilliphilliphilliphilliphilliphilliphilliphilliphilliphilliphilliphilliphilliphilliphilliphilliphilliphilliphilliphilliphilliphilliphilliphilliphilliphilliphilliphilliphilliphilliphilliphilliphilliphilliphilliphilliphilliphilliphilliphilliphilliphilliphilliphilliphilliphilliphilliphilliphilliphilliphilliphilliphilliphilliphilliphilliphilliphilliphilliphilliphilliphilliphilliphilliphilliphilliphilliphilliphilliphilliphilliphilliphilliphilliphilliphilliphilliphilliphilliphilliphilliphilliphilliphilliphilliphilliphilliphilliphilliphilliphilliphilliphilliphilliphilliphilliphilliphilliphilliphilliphilliphilliphilliphilliphilliphilliphilliphilliphilliphilliphilliphilliphilliphilliphilliphilliphilliphilliphilliphilliphilliphilliphilliphilliphilliphilliphilliphilliphilliphilliphilliphilliphilliphilliphilliphilliphilliphilliphilliphilliphilliphilliphilliphilliphilliphilliphilliphilliphilliphilliphilliphilliphilliphilliphilliphilliphilliphilliphilliphilliphilliphilliphilliphilliphilliphilliphilliphilliphilliphilliphilliphilliphilliphilliphilliphilliphilliphilliphilliphilliphilliphil

Form 3830-2 (March 2007)

## UNITED STATES DEPARTMENT OF THE INTERIOR BUREAU OF LAND MANAGEMENT

# Ach.

FORM APPROVED OMB NO. 1004-0114 Expires: February 28, 2010

### MAINTENANCE FEE WAIVER CERTIFICATION

#### SEE INSTRUCTIONS ON REVERSE

1. This small miner waiver is filed for the assessment year beginning at noon on September 1, 2015

2. The undersigned and all related parties owned ten or fewer mining claims, mill, or tunnel sites located and maintained on Federal lands in the United States of America on September 1, 2014

- 3. The undersigned have performed the assessment work **required by law** for each mining claim listed **prior to filing this waiver** and understand that by filing this form; an affidavit of assessment work **must** be recorded by the December 30th following the filing of this waiver.
- 4. The undersigned understand that if the assessment work obligation has not yet come due under 30 U.S.C. 28 (for those claims in their first assessment year only); a notice of intent to hold reciting this condition **must** be recorded by the December 30th following the filing of this waiver.
- 5. The undersigned understand that mill and tunnel sites may also be listed upon this waiver and be waived from payment of the maintenance fee; and that a notice of intent to hold for these sites is required to be recorded by the December 30th immediately following the filing of this waiver.
- 6. The undersigned understand and acknowledge that pursuant to 43 U.S.C. 1212 and 18 U.S.C. 1001; the filing or recording of a false, fictitious, or fraudulent document with the Bureau of Land Management may result in a fine of up to \$250,000, a prison term not to exceed five years, or both.
- 7. The mining claims, mill or tunnel sites for which this waiver from payment of the maintenance fees is requested are:

CLA	IM OR SITE N	NAME	BLM RECORDATION SERIAL NUMBER
. Camelot #1			XAMO 356454
2. Canalot #2			ame 35 6554
3. Camelat #3			AMC 356555
4.			
. Camelot #1			AMC 356566
6. Camelat#8			AMO 356567
Came lot #9			AMC 356568
3.			
).	AMOREMO (ANTO ANTO ANTO ANTO ANTO ANTO ANTO ANTO		
10.			
(Owner's Name - Plant And	Box) (State) ease Print)	VIRONMENT SYSTEM 30319 (Zip Code)	(Owner's Signature) A RECEIVED  (Owner's Signature) A RECEIVED  (Owner's Signature) A RECEIVED  (Owner's Signature) A RECEIVED  (Owner's Signature) A RECEIVED
(City)	(State)	(Zip Code)	 
(Owner's Name - Pl (Street or P.O.			(Owner's Signature)
(City)	(State)	(Zip Code)	
(Continued on page 2)	(Suite)	(Zip Code)	

		*		
		*		
	(Owner's Name - Please Print)	(Owne	r's Signature)	
	(Street or P.O. Box)	(City)	(State)	(Zip Code)
	(Owner's Name - Please Print)	(Owne	r's Signature)	
	(Street or P.O. Box)	(City)	(State)	(Zip Code)
	(Owner's Name - Please Print)	(Owner's Signature)		
	(Street or P.O. Box)	(City)	(State)	(Zip Code)
	(Owner's Name - Please Print)	(Owne	r's Signature)	
	(Street or P.O. Box)	(City)	(State)	(Zip Code)
	INSTRU	UCTIONS		
1.	This certification is made under the provisions of § 1744 of Title 43 and § 28-28k of Title 30 of the United States Code; and the regulations thereunder (43 CFR Part 3830).	7. This form <b>must</b> be filed no lassessment year in the BLM Starecorded, or the waiver cannot be	ater than September 1s to Office where the mining granted by the BLM. (Figure 1)	t for the upcoming ag claims or sites are example: to obtain a
2.	The claimant(s) <b>must</b> fill in the dates in paragraph 1 for the beginning and ending of the assessment year for which this waiver is sought.	28- (43  7. This form <b>must</b> be filed no later than September 1st for the assessment year in the BLM State Office where the mining claims or recorded, or the waiver cannot be granted by the BLM. (Example: twaiver for the assessment year 2000, which begins at noon on Sep 1999, you <b>must</b> qualify for and file for a waiver no later than Sep 1999, in the proper BLM State Office).		
	The claimant(s) <b>must</b> fill in the date in paragraph 2 for the beginning of the assessment year for which this waiver is sought.	C		
4.	All claim and site names and Bureau of Land Management (BLM) serial numbers <b>must</b> be listed for the mining claims, mill sites, and tunnel sites for which the waiver is sought.	<ol> <li>For all mining claims which re affidavit of labor on or before the filing of this waiver. For all of record a notice of intent to hold following the filing of this waive</li> </ol>	he December 30th immed her mining claims or site on or before the Decemb	diately following the s waived, you must her 30th immediately
5.	All owners of the mining claims, mill sites, and tunnel sites and their	following the filling of this waive	1.	

## NOTICE/BURDEN HOURS STATEMENT

The Privacy Act of 1974, as amended, and the regulation in 43 CFR 2.48(d) provide that you be furnished the following information in connection with the information required by this certification of waiver from rental fees.

This waiver form **must** be signed by all the claimants or their designated agent, in original form. If an agent is designated, a notarized designation of agent, signed by all of the claimants with proper address given, **must** be submitted with this waiver.

addresses must be given.

**AUTHORITY:** 30 U.S.C. 28-28k; 43 U.S.C. 1201, 1457, 1740, and 1744; and 43 CFR 3830.

**PRINCIPLE PURPOSE:** This information is to be used to verify that the owner(s) (claimants) of a mining claim has complied with 30 U.S.C. 28f and is entitled to perform assessment work in lieu of paying the maintenance fee for the mining claims listed on this form.

ROUTINE USE: (1) Adjudication of the claimant(s) certification of waiver from paying the maintenance fee otherwise required by 30 U.S.C. 28f. (2) Disclosure may be made to appropriate Federal agencies when location is made within the agency's geographic area of responsibility. (3) Information from the record and/or the record will be transferred to the appropriate Federal, State, or local agency, or a member of the public in response to a specific request for pertinent information. (4) Information may also be provided to the Department of Justice or in a proceeding before a court or adjudicative body; or to Federal, State, local or foreign agencies when needed for enforcement of civil or criminal codes or applicable regulations concerning title rights upon the public land.

**EFFECT OF NOT PROVIDING INFORMATION:** Disclosure of this information is required by 30 U.S.C. 28f and 43 CFR Part 3830 for those qualified claimants wishing to take the small miner waiver allowed. Failure to supply the information required in this form to support the claimants certification of waiver from payment of the otherwise required maintenance fees will result in the waiver being disallowed and the mining claims subject to forfeiture by BLM under 30 U.S.C. 28i.

The Paperwork Reduction Act of 1995 requires us to inform you that:

This information is being collected to allow the BLL to determine if you qualify for a waiver from the payment of \$100 per mining claim or site maintenance fee established in 30 U.S.C. 28f and the implementing regulations at \$45 CFR 3830. A response to this request is required in accordance with the statute to obtain your benefit.

Mill and tunnel sites may also be listed upon this waiver and be waived from payment of the maintenance fee. A notice of intent to hold for these sites is required to be filed by the December 30th following the filing of this waiver.

BLM would like you to know that you do not have to respond to His, or any other, Federal agency-sponsored information collection unless it displays a currently valid OMB control number.

Public reporting burden for this form is estimated to average 20 minutes (.33 hours) per response, including time to review instructions, gathering and maintaining data, and completing and reviewing the form. Direct comments regarding this burden estimate, or any other aspect of this form, to the U.S. Department of the Interior, Bureau of Land Management, (1004-0114) Bureau Information Collection Clearance Officer (WO-630), Mail Stop 401 LS, 1849 C St., N.W., Washington, D.C. 20240.

FOR OFFICIAL USE ONLY

AMC	356454
	356566

R 3	499 ST	STEPHENS RATFIELD DR. F. GA. 303/9			23	0100
	and the same of th	is a change of address.				
Telepho	ne: <u>4-64</u>	-262-0386				
E-mail a	ddress: KES	TEP543326 Ad	· con			
	RSTE	EPS 43326 ACL	, com			
	· ·					co.
A ===== A					D 3	
AFFIDA	VII OF PERFO	ORMANCE OF ANNUAL W	ORK		- A	A TR
1 State	of Arizona, Co	unty of VAVAOA			*	- SIGN
	-	I E STEPHENS	ss:	BLM Date	HOENIX. ARIZON	S F
	/	, , ,		Stamp	170	OFF OFF
s. Resid	e at (Address)	2799 S/KAIPI	ELD DRIVE		HA	FFICE 2: 3:
						UN III
City A	TLANTI	County D	=KOLB			
eighteen J.S.C. 1 correct a l. Owner	ccording to the r's name and a	and that all of the facts set if to the filing of false, fictitious best of my knowledge, infoddress (If not shown in Item ATAL SYSTEMS acquainted with the mining of said claim(s). Said control	s, or fraudulent statemen ormation and belief his 1-3 above). A PO V Claim(s). The work and in iguous group of claims, li	ect to the provision to with the United  ANCED E  TRATFIEL  Inprovements were sted on this docur	ns and pend States, are NERS DAMA e made by ment, are si	alties of 18 true and
	No. and an analysis	_ (optional) Mining District;		County	, Arizona.	
Line No.	AMC NUMBER	CLAIM/SITE NAME	COUNTY RECORDER DATA (If available)	TWP	RNG	SEC
1	356454	CAMBLOT #1	YAVAPAI BK	349 T8N	R/W	11
2	356554	CAMELOT#2	XAVAPAI B.K.	1999 T8N	RIW	11
3	356555	CAMPLOT#3	WAVANDI BK3	459 TEN	0/4)	11

11

11

11

1,

11

Form: MCF108 Revised Jan. 2006 Page 1 of 2

11

SN

TBN

14

14



5

	OFFIC 2: 3
	<b>6</b>
7	
8	
9	
10	
upon said claim(s) or upon one or more of a contiguous a contiguous group of claims for the benefit of all, not income of the following persons were employed to perform DAVE BURNS, ROBERT MO	The work and improvements described herein:  CELVAIN, PLASMACHEM, FNC  ESTABLISHING MARKINGS, STUDYING  GING, ESTABLISHING ROADS, Photography)  ENG, & EW, Sys, INC. By Roy & Stychus
Bureau of Land Management Arizona State Office www.az.blm.gov	No. of Clarins

This form is available from the Arizona Department of Mines & Mineral Resources and may be reproduced.

Form: MCF108 Revised Jan. 2006 Page 2 of 2

BLM Date Stamp R. S. Stephens
3499 Strate OFFICE BY STATE OF STATE OF







ATLANTA GA AUG 13. 14 AMOUNT

US Dept of Outerior

BLM
AZ State OSSICE
ONE MORTH CENTRAL AVE
S-800

Phoenix, AZ 85009-4427

B. S. Stephens
BLM AZ STATE OFFICENS
BLM AUG IS P. 2. 3. Stratfield 1327

OHOENIX. ARIZONA

OHOENIX. A







1000



85004

U.S. POSTAGE : PAID ATLANTA GA AUG 13.14 AMOUNT \$3.79

5 Dept of Orterion 85004

BLM

AZ State OSSICE

AZ State OSSICE

One MORTH CENTRAL AVE


S-800

Phoenix, 172 85009-4427

6

## United States Department of the Interior Bureau of Land Management

LANDS/RECREATION & PLANNING ONE N CENTRAL AVE PHOENIX, AZ 85004 -2203 Phone: 602-417-9200



No:

3103960

**Transaction #:** 3195548

Date of Transaction: 08/18/2014

### CUSTOMER:

ROY E STEPHENS

3499 STRATFIELD DR NE ATLANTA,GA 30319-2530 US

LINE #	QTY	DESCRIPTION	REMARKS	UNIT PRICE	TOTAL
1	1.00	LOCATABLE MINERALS / MINING CLAIMS-NOT NEW-UNADJUD,ONE AUTH NO. ONLY / MINING CLAIM MONEY RECEIVED CASES: AMC356454/\$60.00	MAINT FEE WAIVER (6) 2015 / POL (6) 2014	- n/a -	60.00
			TOTA	L:	\$60.00

	PAYMENT INFORMATION						
1	AMOUNT:	60.00	POSTMARKED:	08/13/2014			
	TYPE:	CHECK	RECEIVED:	08/15/2014			
	CHECK NO:	9278					
	NAME:	STEPHENS, ROY E					
		3499 STRATFIELD DR NE ATLANTA GA 30319-2530 US					

REMARKS	

This receipt was generated by the automated BLM Collections and Billing System and is a paper representation of a portion of the official electronic record contained therein.

Form 3830-2 (September 2010)

# UNITED STATES DEPARTME OF THE INTERIOR BUREAU OF LAND MANAGEMENT

### MAINTENANCE FEE WAIVER CERTIFICATION

AH.

Amc356454 Amc356554 FORM APPROVED OMB NO. 1004-0114 Expires: August 31, 2013

Amc 356 566

#### SEE INSTRUCTIONS ON PAGE 2


- . This small miner waiver is filed for the assessment year beginning on September 1, 2014 and ending on September 1, 2014
- 2. The undersigned and all related parties owned ten or fewer mining claims, mill, or tunnel sites located and maintained on Federal lands in the United States of America on September 1, 2013.
- 3. The undersigned have performed the assessment work required by law for each mining claim listed prior to filing this waiver and understand that by filing this form, an affidavit of assessment work must be recorded by the December 30th following the filing of this waiver.
- 4. The undersigned understand that if the assessment work obligation has not yet come due under 30 U.S.C. 28 (for those claims in their first assessment year only), a notice of intent to hold reciting this condition must be recorded by the December 30th following the filing of this waiver.
- 5. The undersigned understand that mill and tunnel sites may also be listed upon this waiver and be waived from payment of the maintenance fee, and that a notice of intent to hold for these sites is required to be recorded by the December 30th immediately following the filing of this waiver.
- 6. The undersigned understand and acknowledge that pursuant to 43 U.S.C. 1212 and 18 U.S.C. 1001, the filing or recording of a false, fictitious, or fraudulent document with the Bureau of Land Management may result in a fine of up to \$250,000, a prison term not to exceed five years, or both.

7. The mining claims, mill or t	ne Bureau of Land M Junnel sites for which	Ianagement may result h this waiver from payr	in a fine of up to \$25	50,000, a prison t	erm not to e	exceed five years,	or both.
	CLAIM OR SIT					SERIAL NUMB	ER
1. Camelat	#1		/	AMC	356	454	,
2. //	#2	7 7 7 7 7 7 7 7 7 7 7 7 7 7 7 7 7 7 7 7		And	356	554	
3. //	#3			AMO	356	555	
4.				7777			
5. Camelat	#7			AMO	35	65 106	
6.	#8			Amo	25	1567	
7. //	#9			AMO	35 1	5 18	
8.				1111	15 6	<i>p p s</i>	
9.							
10.	2.20						
ADVANCED E (Owner's I  3 4 9 STRAT (Street  ATLANTA (City)		30319 (Zip Code)	NO ,		r's Šignature		
(Owner's N	ame - Please Print)			(Owne	r's Signature	)	
(Stree	et or P.O. Box)				PHOENIX. AR	BLM AZE	
(City)	(State)	(Zip Code)				ECE SIV	
2 R.O. N. 14 .	ame - Please Print) et or P.O. Box)		CED	(Owne	r's Signature	TE OFFICE	
(City)	(State)	(Zip Code)		1 0 2010			
(Continued on page 2)			BV.	1			

(Owner's Name - Please Print)	(Own	er's Signature)	
(Street or P.O. Box)	(City)	(State)	(Zip Code)
(Owner's Name - Please Print)	(Own	ner's Signature)	
(Street or P.O. Box)	(City)	(State)	(Zip Code)
(Owner's Name - Please Print)	(Own	ner's Signature)	
(Street or P.O. Box)	(City)	(State)	(Zip Code)
(Owner's Name - Please Print)	(Own	er's Signature)	
(Street or P.O. Box)	(City)	(State)	(Zip Code)

#### INSTRUCTIONS

- 1. This certification is made under the provisions of §1744 of Title 43 and § 28-28k of Title 30 of the United States Code; and the regulations thereunder (43 CFR Part 3830).
- 2. The claimant(s) must fill in the dates in paragraph 1 for the beginning and ending of the assessment year for which this waiver is sought.
- 3. The claimant(s) must fill in the date in paragraph 2 for the beginning of the assessment year for which this waiver is sought.
- 4. All claim and site names and Bureau of Land Management (BLM) serial numbers must be listed for the mining claims, mill sites, and tunnel sites for which the waiver is sought.
- 5. All owners of the mining claims, mill sites, and tunnel sites and their addresses must be given.
- 6. This waiver form must be signed by all the claimants or their designated agent, in original form. If an agent is designated, a notarized designation of agent, signed by all of the claimants with proper address given, must be submitted with this waiver.
- 7. This form must be filed no later than September 1st for the upcoming assessment year in the BLM State Office where the mining claims or sites are recorded, or the waiver cannot be granted by the BLM. (Example: To obtain a waiver for the assessment year 2012, which begins on September 1, 2011, you must qualify for and file for a waiver no later than September 1, 2011, in the proper BLM State Office.)
- 8. For all mining claims which require assessment work, you must record an affidavit of labor on or before the December 30th immediately following the filing of this waiver. For all other mining claims or sites waived, you must record a notice of intent to hold on or before the December 30th immediately following the filing of this waiver.
- 9. Mill and tunnel sites may also be listed upon this waiver and be waived from payment of the maintenance fee. A notice of intent to hold for these sites is required to be filed by the December 30th following the filing of this waiver.



Whe	n Recorded Ret	urn Document to:				
		TEPHENS tratfuld Dr.				
	ATLA	NTA. GA 20319				
	Check here is th	is is a change of address.	b			
Telep	hone: 404	-262-0386				
E-ma	il address: <u>R</u> த	TEP54732 @ AOL	Com			
	8					
771	g 3					
AFF	DAVIT OF PERF	FORMANCE OF ANNUAL V	WORK	Control of the state of the state of	e e e e e e e e e e e e e e e e e e e	Sharing the state of the state of the
. 4	<b>.</b> .	and the second s			31 31	
1. Sta	te of Arizona, Co	ounty of Varapa	SS: I	BLM	A IS	>
2. I (N	ame) ADVA	NCED ENERGY	X ENI PON ME TAI I	Date	WIX. ARIZONA	SEC
3. Res	side at (Address)	ms, INC -By;	teritorio de la grafica de la grafigación de la companya del companya de la companya de la companya del companya de la companya del la companya de la compan	Stamp	AR	<b>₹</b>
	3499	STRATFIELD I	PIVE		D 3	90
City _		County D			NA O	i i
y skien	O UDST to White	[49] [1] M. M. Harris and M. M. Mariner and M. M. M. M. Mariner and M.	The season of th	San Francis	100 × 100	I drawn
U.S.C. correct	1001 pertaining according to the	being duly sworn, do and that all of the facts set in to the filing of false, fictitiouse best of my knowledge, info	is, or fraudulent statements	citizen of the U t to the provisi with the Unite	Inited States ions and per ed States, ar	, more than nalties of 18 e true and
4. Own	er's name and a	address (If not shown in Item	ns 1-3 above).	Buch	Service.	
			To Sea Section 1988	Programme Company	in the second	N. S.
5. That	I am personally	acquainted with the mining  of said claim(s), Said cont	claim(s) The work and im-	of Dear Low		
expens	e of the owner(s	s) of said claim(s). Said cont	iguous group of claims, liste	ed on this docu	ere made by ument, are s	and at the ituated in the
1 1 1 1 1 1 1 1 1 1 1 1 1 1 1 1 1 1 1	• 30 - 2 - 2	_ (optional) Mining District;	and the service of the section		y, Arizona.	
Line	AMC		COUNTY RECORDER	ara Hamilana	y, Anzona.	
No		CLAIM/SITE NAME	DATA (If available)	TWP	RNG	SEC
1	356454	CAMELOT #1	YAKAPAI, AZ 13K3947 P. 87	1	RIW	11
2	356554	11 #2	BK 3959 8.94	9 T8N	RIW	11
3	756555	11 #3	MU XX XX NO	16 T8N	RIW	1)
4	356566	11 47	SAME AS ABO BK 39619.3	T8N	RIN	14
5	356567	11 #8	CHARLES AS ABO	Ca. J. Sp. comm	RIW	14

Form: MCF108 Revised Jan. 2006 Page 1 of 2



					BLM Date: 25, 25 Stamp		i i	ZEL A
2	4.00			78	AND MINER	T 1014 x	HIX. ARIZONA	AUG 20 P 3 0
-	Success	****						- iff
S. L.	T	10 10 10 10 10 10 10 10 10 10 10 10 10 1		TO CAN DE TO	· · · · ·		100 X 3	
	S	2 h	77	V 600 12 10 -			1 1 2	
rigit)	U			15	nber 1, 20 <u>/2</u>	, in the second		

Notary Public Was Milleans

My Commission Expires

Bureau of Land Management Arizona State Office www.az.blm.gov No. of Claims: x \$10 = 60.80Check No.: 908 Init. x \$10 = 60.80Receipt No.: 2860202

For BLM Use Only

Form: MCF108 Revised Jan. 2006 Page 2 of 2 Roy Stephens 3499 Stratfield Dr. Odeanta, Da 30319

RETURN RECEIPT







15 Dept of Interior Bureau of Sand Management SEE Orizona State Office To The One north Central are states Phoenix, arigona 85004- 4427

Roy Stephens 3499 Stratfield Dr. Oceanta, Da 30319



7012 1640 0002 0794 0898



Bureau of Sand Management Strate Office Origonia State Office One north Central are to 32 7 Phoenix, arigona 85004-4427

Պբլլ/Ոլբլիիթվիլ/կվիթՈվիայրարկվիցըՈւյժվիլի/

## United States Department of the Interior Bureau of Land Management

Receipt

LANDS/RECREATION & PLANNING ONE N CENTRAL AVE PHOENIX, AZ 85004 -2203 Phone: 602-417-9200

No:

2860702

Transaction #: 2946563
Date of Transaction: 08/21/2013

CUSTOMER:

ADVANCED ENERGY & ENVIRONMENTAL SYSTEMS INC
3499 STRATFIELD DR NE
ATLANTA,GA 30319-2530 US

LINE #	QTY	DESCRIPTION	REMARKS	UNIT PRICE	TOTAL		
1	1.00	1	MAINT FEE WAIVER (6) 2014 / POL (6) 2013	- n/a -	60.00		
	TOTAL:						

	PAYMENT INFORMATION								
1	AMOUNT:	60.00	POSTMARKED:	08/17/2013					
	TYPE:	CHECK	RECEIVED:	08/20/2013					
	CHECK NO:	9008							
	NAME:	STEPHENS, LOIS M							
		3499 STRATFIELD DR NE							
		ATLANTA GA 30319-2530 US	,						

REMARKS	

This receipt was generated by the automated BLM Collections and Billing System and is a paper representation of a portion of the official electronic record contained therein.

Form 3830-2 (September 2010)

## UNI STATES DEPARTMENT OF THE INTERIOR BUREAU OF LAND MANAGEMENT

#### **MAINTENANCE FEE WAIVER CERTIFICATION**

A.A.

FORM APPROVED OMB NO. 1004-0114
Expires: August 31, 2013

Expires: August 31, 2013

356454 356554 356566

SEE	INSTRU	<b>ICTIONS</b>	ON	PAGE	2
-----	--------	----------------	----	------	---

- 1. This small miner waiver is filed for the assessment year beginning on September 1, 1012 and ending on September 1, 2013.
- 2. The undersigned and all related parties owned ten or fewer mining claims, mill, or tunnel sites located and maintained on Federal lands in the United States of America on September 1, 2012.
- 3. The undersigned have performed the assessment work required by law for each mining claim listed prior to filing this waiver and understand that by filing this form, an affidavit of assessment work must be recorded by the December 30th following the filing of this waiver.
- 4. The undersigned understand that if the assessment work obligation has not yet come due under 30 U.S.C. 28 (for those claims in their first assessment year only), a notice of intent to hold reciting this condition must be recorded by the December 30th following the filing of this waiver.
- 5. The undersigned understand that mill and tunnel sites may also be listed upon this waiver and be waived from payment of the maintenance fee, and that a notice of intent to hold for these sites is required to be recorded by the December 30th immediately following the filing of this waiver.
- 6. The undersigned understand and acknowledge that pursuant to 43 U.S.C. 1212 and 18 U.S.C. 1001, the filing or recording of a false, fictitious, or fraudulent document with the Bureau of Land Management may result in a fine of up to \$250,000, a prison term not to exceed five years, or both.

  7. The mining claims, mill or tunnel sites for which this waiver from payment of the maintenance fees is requested are:

	CLAIM OR SIT	E NAME		BLM RECORDATION SERIAL NUMBER
1. Camelo	+ + 1		/	FIMC 356454
2. / ' / /	#2			AMC 35 65 54
3.	#3			AMC 35 6555
4.				
5. Camelot	# 7			AMC 35 6566
6. / / /	H 8			PMC 35 65 67
7.	#9			AMC 35 65 68
8.				3 - 4 - 4 - 4 - 4 - 4 - 4 - 4 - 4 - 4 -
9.				
10.				
The owner(s) (claimants) of the			SUTEM S	CED ENERGY SENVIROMENTAL
FOVANCED ENE	S Name - Please Print)	PENMENTAL TO	13 Y:	(Owner's Signature)
				(Owner's dignature)
3499 Str.	reet of P.O. Box)	rine		
a tlanta	Ma	30319		
(City)	(State)	(Zip Code)		
(Owner's	Name - Please Print)			(Owner's Signature)
(6)				
(Si	reet or P.O. Box)			509
(City)	(State)	(Zip Code)		Owner's Signature ARI
				EN ACR
(Owner's	Name - Please Print)		4,00	(Owner's Signature)
				AFIE
(St	reet or P.O. Box)			o <del>o</del> H
(City)	(State)	(Zip Code)	SHOPLER, & Michael Grant States, Printer States, and an address of the Control of	
(Continued on page 2)	, y		ENTEREDIA	COMPUTER
Re			R2 0	1-13-12

Che	499 St. Utlanta, GF	ratfield Drune 1 20319 a change of address. 262-0386 2654332 e ase.	com				
AFFIDA	VIT OF PERFOR	RMANCE OF ANNUAL WO	RK				23
3. Heside	e at (Address) _	tratfield Drives  County [	Pres.	BLM Date Stamp	PHOENIX, ARIZONA	1117 VNB 20 VX IO:	RECEIVED
U.S.C. 1 correct a	or years or age, at 001 pertaining to according to the l	19 being duly sworn, dep nd that all of the facts set for o the filing of false, fictitious, best of my knowledge, inforr Idress (If not shown in Items	ith in this affidavit, subjection fraudulent statement: mation and belief	ct to the pri	or isions	and pena	Ities of 18
expense	of the owner(s)	acquainted with the mining of said claim(s). Said contig	uous group of claims, lis	ted on this	cocum	ent, are sit	ind at the uated in the
Line No.	AMC NUMBER	CLAIM/SITE NAME	COUNTY RECORDER DATA (If available)	т	N.b	RNG	SEC
1	356454	Camelot #1	yarapai, AZ 13K3949 P. 87	3 T	3N	RILU	//
2	35 65 54	" " #2	BK3989 p. 92	19 7	8 N	RIW	11
3	3 5 6 5 5 5	Camelot It 3	BK 3959P. 9	50 T	8 N	RIW	11
4	25 45 66	Camelot # 7	Same as above		- 51)	RIAL	14

Same as above

BK 3961 P. 4 Jame es abore BK 3961 P. 5

Camelot # 3 Camelot # 9

5

6

356557

35 65 68

When Recorded Return Documer

Form: MCF108 Revised June 2005 Page 1 of 2

RIW

RIW

14

14

ENTERED IN COMPUTER

TON

TZN

**Bureau of Land Management** 

Arizona State Office www.az.blm.gov

					BLM Date Stamp		PHOENIX, ARIZ	BLM AZ STATE	·
7							0.00		
8									many managed .
9									÷
10									
<ul><li>7. That</li><li>8. That</li></ul>	the following	persons wei  Da improvemen	re employed to  ME Burms  Its performed	all, not including the perform the work  Rober  were: Establic  analysis	and improvement Markva	ents descrit سۇر			
9. Date	d: 8-15-1	2 Signatur	e. Po	1 E Stock	o L	HOVA	SAN EX	FRGY +	
SUBSC	THE COURT AND	SWORN TO	, neiore me, a	Notary Public, this	PRESIDENT	Engine day of _cos	NOTAA)	O Tyste	$m \leq T$
Notary i	Public	1C					UBLIC	/ /	
My Com	nmission Expir	es	9-2	9-2012			UNTY, GI	**************************************	
				No. of	Claims: Le	:: \$a	5=\$101	0,00	

Form: MCF108 Revised June 2005 Page 2 of 2

This form is available from the Arizona Department of Mines & Mineral Resources and may be reproduced.

Check No.: S

For BLM Use Only

Receipt No.: 2/a3

R Stephens 3499 Stratfield Dr. Citeante, Da 30319

ATLANTA GA 303 15 ALKS 3012 FM 8 L



BLM one n. Contral are of 2003

Phoenix, A2 85004-2203

AHN: affidarit

For 2012-2013

85004442700

R Stephens
3499 Stratfield Dr.
Citeante, Da 30319

EVE AD ATHALITA

Justice Equality
FOREVER FOREVER

BLM One, n. Contral and of 1203

Phoenix, A2 85004-12203

IAHN: affidarit

Sexemption

4012-2013

85004442700

Halabilladhadaldaldaldadhadhadhadhadhadhad

# United States Department of the Interior Bureau of Land Management

Receipt

LANDS/RECREATION & PLANNING ONE N CENTRAL AVE PHOENIX, AZ 85004 -2203

No:

2635006

Phone: 602-417-9200

Transaction #: 2715568
Date of Transaction: 08/20/2012

CUSTOMER:

ROY E STEPHENS
3499 STRATFIELD DR NE
ATLANTA,GA 30319-2530 US

LINE #	QTY	DESCRIPTION	REMARKS	UNIT PRICE	TOTAL
1	1.00	N()   N(EW/~  N(A )    ) ()N(E A   H N() ()N(E V /	MAINT FEE WAIVER (6) 2013 / POL (6) 2012	- n/a -	60.00
			TOTA	L:	\$60.00

		PAYMENT INFORMATION		
. 1	AMOUNT:	60.00	POSTMARKED:	N/A
	TYPE:	CHECK	RECEIVED:	08/20/2012
	CHECK NO:	8768		
		STEPHENS, ROY E 3499 STRATFIELD DR NE ATLANTA GA 30319-2530 US		

REMARKS	

This receipt was generated by the automated BLM Collections and Billing System and is a paper representation of a portion of the official electronic record contained therein.

Form 3830-2 (March 2007)

## UNITED STATES DEPARTMENT OF THE INTERIOR BUREAU OF LAND MANAGEMENT

# AMC356564 AMC356554

OMB NO. 1004-0114 Expires: February 28, 2010

MAINTENANCE FEE WAIVER CERTIFICATION

SEE INSTRUCTIONS	ON	REV	/ER	SE
------------------	----	-----	-----	----

- 1. This small miner waiver is filed for the assessment year beginning at noon on September 1, 2011 and ending at noon on September 1, 2015
- 2. The undersigned and all related parties owned ten or fewer mining claims, mill, or tunnel sites located and maintained on Federal lands in the United States of America on September 1, 2011.
- 3. The undersigned have performed the assessment work **required by law** for each mining claim listed **prior to filing this waiver** and understand that by filing this form; an affidavit of assessment work **must** be recorded by the December 30th following the filing of this waiver.
- 4. The undersigned understand that if the assessment work obligation has not yet come due under 30 U.S.C. 28 (for those claims in their first assessment year only); a notice of intent to hold reciting this condition **must** be recorded by the December 30th following the filing of this waiver.
- 5. The undersigned understand that mill and tunnel sites may also be listed upon this waiver and be waived from payment of the maintenance fee; and that a notice of intent to hold for these sites is required to be recorded by the December 30th immediately following the filing of this waiver.
- 6. The undersigned understand and acknowledge that pursuant to 43 U.S.C. 1212 and 18 U.S.C. 1001; the filing or recording of a false, fictitious, or fraudulent document with the Bureau of Land Management may result in a fine of up to \$250,000, a prison term not to exceed five years, or both.
- 7. The mining claims, mill or tunnel sites for which this waiver from payment of the maintenance fees is requested are:

outline, min or		mis waiver from payment of the in	faintenance fees is requested are:
	CLAIM OR SIT	TE NAME	BLM RECORDATION SERIAL NUMBER
1. CAMELOT	#1		1 AMC 35 64.54
2. CAME LOT	#2		AMA 36 15 54
B. CAMELOT ,	43		AMO 35 65 55
1.			111103,00,00
OAMELOT #	+7		AMC 35,65,66
CAMELOT #	¥8		AMC 35.65.67
CAMELOT #	2-9		AMC 35/11/8
3.	/		1111000,00,00
).			
10.			
The owner(s) (claimants) of th	e above mining claims	and sites are:	
ADVANCED E Owner's 3499 STRAT	NERGY PERSONAL PRINTERS Name - Please Print)	NVIRONMENTALS	STEMS INC. Pay & Styphus of
(Str	reet or P.O. Box)		
HILDNTA (City)	<u> </u>	30319	
(City)	(State)	(Zip Code)	
(Owner's	s Name - Please Print)		(Owner's Signature)
(Str	reet or P.O. Box)	, 200	AZ S
(C;t.)	(0:)	(7) O I)	G 3
(City)	(State)	(Zip Code)	
			A FED
(Owner's	Name - Please Print)		(Owner's Signature)
/C+	root on B.O. D		D 39 ICE
(Sir	reet or P.O. Box)		
(City)	(State)	(Zip Code)	and the second s
(Continued on page 2)			11.00.V., U
			D5 9-8-11
			RC 1011

(Owner's Name - Please Print)	(Own	er's Signature)	
(Street or P.O. Box)	(City)	(State)	(Zip Code)
(Owner's Name - Please Print)	(Own	er's Signature)	
(Street or P.O. Box)	(City)	(State)	(Zip Code)
(Owner's Name - Please Print)	(Own	er's Signature)	
(Street or P.O. Box)	(City)	(State)	(Zip Code)
(Owner's Name - Please Print)	(Own	er's Signature)	
(Street or P.O. Box)	(City)	(State)	(Zip Code)

#### INSTRUCTIONS

- This certification is made under the provisions of § 1744 of Title 43 and § 28-28k of Title 30 of the United States Code; and the regulations thereunder (43 CFR Part 3830).
- The claimant(s) must fill in the dates in paragraph 1 for the beginning and ending of the assessment year for which this waiver is sought.
- The claimant(s) must fill in the date in paragraph 2 for the beginning of the assessment year for which this waiver is sought.
- All claim and site names and Bureau of Land Management (BLM) serial numbers must be listed for the mining claims, mill sites, and tunnel sites for which the waiver is sought.
- All owners of the mining claims, mill sites, and tunnel sites and their addresses must be given.
- 6. This waiver form must be signed by all the claimants or their designated agent, in original form. If an agent is designated, a notarized designation of agent, signed by all of the claimants with proper address given, must be submitted with this waiver.
- 7. This form must be filed no later than September 1st for the upcoming assessment year in the BLM State Office where the mining claims or sites are recorded, or the waiver cannot be granted by the BLM. (Example: to obtain a waiver for the assessment year 2000, which begins at noon on September 1, 1999, you must qualify for and file for a waiver no later than September 1, 1999, in the proper BLM State Office).
- 8. For all mining claims which require assessment work, you must record an affidavit of labor on or before the December 30th immediately following the filing of this waiver. For all other mining claims or sites waived, you must record a notice of intent to hold on or before the December 30th immediately following the filing of this waiver.
- Mill and tunnel sites may also be listed upon this waiver and be waived from
  payment of the maintenance fee. A notice of intent to hold for these sites is
  required to be filed by the December 30th following the filing of this waiver.

#### NOTICE/BURDEN HOURS STATEMENT

The Privacy Act of 1974, as amended, and the regulation in 43 CFR 2.48(d) provide that you be furnished the following information in connection with the information required by this certification of waiver from rental fees.

**AUTHORITY:** 30 U.S.C. 28-28k; 43 U.S.C. 1201, 1457, 1740, and 1744; and 43 CFR 3830.

**PRINCIPLE PURPOSE:** This information is to be used to verify that the owner(s) (claimants) of a mining claim has complied with 30 U.S.C. 28f and is entitled to perform assessment work in lieu of paying the maintenance fee for the mining claims listed on this form.

ROUTINE USE: (1) Adjudication of the claimant(s) certification of waiver from paying the maintenance fee otherwise required by 30 U.S.C. 28f. (2) Disclosure may be made to appropriate Federal agencies when location is made within the agency's geographic area of responsibility. (3) Information from the record and/or the record will be transferred to the appropriate Federal, State, or local agency, or a member of the public in response to a specific request for pertinent information. (4) Information may also be provided to the Department of Justice or in a proceeding before a court or adjudicative body; or to Federal, State, local or foreign agencies when needed for enforcement of civil or criminal codes or applicable regulations concerning title rights upon the public land.

EFFECT OF NOT PROVIDING INFORMATION: Disclosure of this information is required by 30 U.S.C. 28f and 43 CFR Part 3830 for those qualified claimants wishing to take the small miner waiver allowed. Failure to supply the information required in this form to support the claimants certification of waiver from payment of the otherwise required maintenance fees will result in the waiver being disallowed and the mining claims subject to forfeiture by BLM under 30 U.S.C. 28i.

The Paperwork Reduction Act of 1995 requires us to inform you that:

This information is being collected to allow the BLM to determine if you qualify for a waiver from the payment of \$100 per mining claim or site maintenance fee established in 30 U.S.C. 28f and the implementing regulations at 43 CFR 3830. A response to this request is required in accordance with the statute to obtain your benefit.

BLM would like you to know that you do not have to respond to this, or any other, Federal agency-sponsored information collection unless it displays a currently valid OMB control number.

Public reporting burden for this form is estimated to average 20 minutes (.33 hours) per response, including time to review instructions, gathering and maintaining data, and completing and reviewing the form. Direct comments regarding this burden estimate, or any other aspect of this form, to the U.S. Department of the Interior, Bureau of Land Management (1004-0114) Bureau Information Collection Clearance Officer 4WO-6389 Mail Step 401 LS, 1849 C St, N.W., Washington, D.C. 20240.

	[T]		S.T.
FOR OFFICI	; >>	ONLY	ECEIV STATI
	30	$\triangleright$	
	3	لب	T
•	>	م	CE

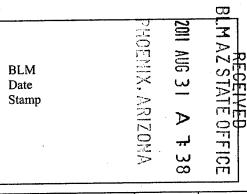
Ra 34 A7 □ Che Telepho	eck here is this	rn Document to: $CEPNENS$ $CAFFIEL$ $SAFFIEL$	86	2.com				
AFFIDA	VIT OF PERF	ORMANCE OF A	ANNUAL W	ORK				<u> </u>
1. State	of Arizona, Co	unty of Un						M A
2. I (Nan	ne) alva	unty of <u>fa</u> need on Rose stepher,	eren g	Cotem N 2	BLM Date		E NOO	
3. Resid	e at (Address)	Roge Stylus,	PRES,	, She	Stamp		HOENIX, ARIZON/	- AU
	3449	STRATFIE	ELD D	PR			0218	
City		VTA Co		=KALB			> u	OFFICE
U.S.C. 1	001 pertaining coording to the	to the filing of fal	s racts set ro Ise, fictitious vledge, infor	pose and say that I am a orth in this affidavit, subj s, or fraudulent statemer rmation and belief. s 1-3 above).	act to th	ne provicio	ac and none	altica of 10
5. That I expense	am personally of the owner(s	o salu ciaim(s)	. Said contiç	claim(s). The work and i	isted or	ments were	e made by ment, are si	and at the tuated in the
	T	(optional) Mini	ng District; _	Yarapai		County	Arizona.	
Line No.	AMC NUMBER	CLAIM/SITE	NAME	COUNTY RECORDER DATA (If available)	₹	TWP	RNG	SEC
1	356454	CAMELOT	#1	YAVAPAILE	42	TSN	R. W	//
2	356554	11 11	#2	BK3959 P.9		18N	RIW	//
3	356555	011	#3		BOVE	TBN	R.W	11
4	356566	11 //	#7	BK3961 P. 3	BOUE	TRN	R.W	14
5	356567	11 /1	#8	BK 3961 P.4	SOVE	78N	R.W	14
6	3565-68	1 11	49	BK3961 P.5	BOVE	TEN	RIW	14

Form: MCF108 Revised Jan. 2006 Page 1 of 2

T8N

RE 9-8-11

## AFFIDAVIT OF PERFORMANCE OF ANNUAL WORK - page 2



7				
8		 		
9				
<u> </u>				
10			<u> </u>	<u> </u>

6. That between the dates starting at 12 o'clock noon on September 1, 20 11 and ending at 12 o'clock noon on September 1, 20 12 at least \$ 2,000 dollars worth of work and improvements were done and performed upon said claim(s) or upon one or more of a contiguous group of claims for the benefit of all, wholly or partly outside of a contiguous group of claims for the benefit of all, not including the location work.

7. That the following persons were employed to perform	
DAVE BURNS & RO	BERT MCELVAIN
DATA TOTALLA	
8. That the work and improvements performed were:	
Establishing markings, &	tudering terrain, sampling,
Establishing Markings, & digging, & lengthing, & lengthing Pe	C Altanke
9. Dated: 3-9-1/ Signature:	on E signo
SUBSCRIBED AND SWORN TO before me, a Notary P	Public, this 9th day of august 20 11
By: ROY & STEPHERS	
Notary Public Paresera Wardll	
My Commission Expires July 28, 2012	
P. A. DOEC	No. of Claims: $x $10 = 60$
Bureau of Land Management Arizona State Office	Check No.: 8497 Init.
Arizona State Office www.az.blm.gov	Receipt No.: <u>2421248</u>
A SAB THE SAB	For BLM Use Only

Form: MCF108 Revised Jan. 2006 Page 2 of 2 Roy E. Stephens 3499 Stratfield Dr. Ottanta, Sa 30319

AN AZ STATE OFFICE 2011 AUG 30 P 12: 27 PHSENIX, ARIZONA CERTIFIED IVIAILTE

7010 2780 0001 9448 3963



1000



U.S. POSTAGE PAID ATLANTA GA 3034! AUG 25, 11 AMOUNT

\$3.29 85004 \$00050253-

Dureau of Land Management Origina State Office One north Central Quenue Suite 800 Phoenif, AZ 85004-4427

## United States Depa t of the Interior Bureau of Land Management

LANDS/RECREATION & PLANNING ONE N CENTRAL AVE PHOENIX, AZ 85004 -2203

Phone: 602-417-9200

Receipt

No:

2421248

**Transaction #: 2496689** 

Date of Transaction: 08/31/2011

CUSTOMER:

ROY E STEPHENS

3499 STRATFIELD DR NE ATLANTA,GA 30319-2530 US

LINE #	QTY	DESCRIPTION	REMARKS	UNIT PRICE	TOTAL
1	1.00	MONEY DECELLED	POL 2011/6 WAV	- n/a -	60.00
		·	TOTA	L:	\$60.00

	1	PAYMENT INFORMATION		
1	AMOUNT:	60.00	POSTMARKED:	08/25/2011
	TYPE:	CHECK	RECEIVED:	08/31/2011
	CHECK NO:	8497		
	[]	STEPHENS, ROY E 3499 STRATFIELD DR NE ATLANTA GA 30319-2530 US		

REMARKS	
KEWAKKS	

This receipt was generated by the automated BLM Collections and Billing System and is a paper representation of a portion of the official electronic record contained therein.

Amo 356454 Amc 356566

Form 3830-2 (March 2007)

#### UNITED STATES DEPARTMENT OF THE INTERIOR BUREAU OF LAND MANAGEMENT



FORM APPROVED OMB NO. 1004-0114 Expires: February 28, 2010

## MAINTENANCE FEE WAIVER CERTIFICATION

## SEE INSTRUCTIONS ON REVERSE

- 1. This small miner waiver is filed for the assessment year beginning at noon on September 1, 2016 and ending at noon on September 1, 2016 2. The undersigned and all related parties owned ten or fewer mining claims, mill, or tunnel sites located and maintained on Federal lands in the United
- 3. The undersigned have performed the assessment work required by law for each mining claim listed prior to filing this waiver and understand that by filing this form; an affidavit of assessment work must be recorded by the December 30th following the filing of this waiver.
- 4. The undersigned understand that if the assessment work obligation has not yet come due under 30 U.S.C. 28 (for those claims in their first assessment year only); a notice of intent to hold reciting this condition must be recorded by the December 30th following the filing of this waiver.
- 5. The undersigned understand that mill and tunnel sites may also be listed upon this waiver and be waived from payment of the maintenance fee; and that a notice of intent to hold for these sites is required to be recorded by the December 30th immediately following the filing of this waiver.
- 6. The undersigned understand and acknowledge that pursuant to 43 U.S.C. 1212 and 18 U.S.C. 1001; the filing or recording of a false, fictitious, or fraudulent document with the Bureau of Land Management may result in a fine of up to \$250,000, a prison term not to exceed five years, or both.

	CLAIM OR S	SITE NAME	BLM RECORDATION SERIAL NUMBER
1.	CAMELOT	# 1	
2.	01 n 1	<i>t</i> 2	35 6454
3.		+ 3	35 65 54
4.	11 11 1		35 65 55
5.	" " H	8	35, 45, 66
6.	41 11 11	9	35, 65, 67
7.	W	7	35, 65, 68
8.			
9.			
10.		,	
3499 Stx Atlanta (City)	(Street or P.O. Box) (State)  er's Name - Please Print)	30319 (Zip Code)	(Owner's Signature)  PHOEN ALC  ARE
	Street or P.O. Box)		THE STATE OF THE S
\	Succe of F.O. Box)		ARI:
(City)	(State)	(Zip Code)	OFF OFF
PROEN	X, ARIZONA		IVED TE OFFICE A 8: 20 ARIZONA
Owne SOID VAC	r's Name - Please Print)		(Owner's Signature)
(S	Street or P.O. Box)		
(City)	(State)	(Zip Code)	9/12/22
Continued on page 2)			TERFO INTO COMPUTED

	(Owne	r's Signature)	
(Owner's Name - Please Print)			
	(City)	(State)	(Zip Code)
(Street or P.O. Box)			
(Owner's Name - Please Print)	(Owne	r's Signature)	
(0 1100 0 1100 0	(City)	(State)	(Zip Code)
(Street or P.O. Box)	(City)		
(Owner's Name - Please Print)	(Own	er's Signature)	
(Street or P.O. Box)	(City)	(State)	(Zip Code)
	. (Own	er's Signature)	
(Owner's Name - Please Print)	(Own	V. U 0.5	_
(Street or P.O. Box)	(City)	(State)	(Zip Code)

#### INSTRUCTIONS

- 1. This certification is made under the provisions of § 1744 of Title 43 and § 28-28k of Title 30 of the United States Code; and the regulations thereunder (43 CFR Part 3830).
- 2. The claimant(s) must fill in the dates in paragraph 1 for the beginning and ending of the assessment year for which this waiver is sought.
- 3. The claimant(s) must fill in the date in paragraph 2 for the beginning of the assessment year for which this waiver is sought.
- All claim and site names and Bureau of Land Management (BLM) serial numbers must be listed for the mining claims, mill sites, and tunnel sites for which the waiver is sought.
- All owners of the mining claims, mill sites, and tunnel sites and their addresses must be given.
- This waiver form must be signed by all the claimants or their designated agent, in original form. If an agent is designated, a notarized designation of agent, signed by all of the claimants with proper address given, must be submitted with this waiver.
- This form must be filed no later than September ist for the upcoming assessment year in the BLM State Office where the mining claims or sites are recorded, or the waiver cannot be granted by the BLM. (Example: to obtain a waiver for the assessment year 2000, which begins at noon on September 1, 1999, you must qualify for and file for a waiver no later than September 1, 1999, in the proper BLM State Office).
- For all mining claims which require assessment work, you **must** record an affidavit of labor on or before the December 30th immediately following the filing of this waiver. For all other mining claims or sites waived, you must record a notice of intent to hold on or before the December 30th immediately following the filing of this waiver.
- Mill and tunnel sites may also be listed upon this waiver and be waived from payment of the maintenance fee. A notice of intent to hold for these sites is required to be filed by the December 30th following the filing of this waiver.

#### NOTICE/BURDEN HOURS STATEMENT

The Privacy Act of 1974, as amended, and the regulation in 43 CFR 2.48(d) provide that you be furnished the following information in connection with the information required by this certification of waiver from rental fees.

**AUTHORITY:** 30 U.S.C. 28-28k; 43 U.S.C. 1201, 1457, 1740, and 1744; and 43 CFR 3830.

**PRINCIPLE PURPOSE:** This information is to be used to verify that the owner(s) (claimants) of a mining claim has complied with 30 U.S.C. 28f and is entitled to perform assessment work in lieu of paying the maintenance fee for the mining claims listed on this form.

ROUTINE USE: (1) Adjudication of the claimant(s) certification of waiver from paying the maintenance fee otherwise required by 30 U.S.C. 28f. (2) Disclosure may be made to appropriate Federal agencies when location is made within the agency's geographic area of responsibility. (3) Information from the record and/or the record will be transferred to the appropriate Federal, State, or local agency, or a member of the public in response to a specific request for pertinent information. (4) Information may also be provided to the Department of Justice or in a proceeding before a court or adjudicative body; or to Federal, State, local or foreign agencies when needed for enforcement of civil or criminal codes or applicable regulations concerning title rights upon the public land.

EFFECT OF NOT PROVIDING INFORMATION: Disclosure of this information is required by 30 U.S.C. 28f and 43 CFR Part 3830 for those qualified claimants wishing to take the small miner waiver allowed. Failure to supply the information required in this form to support the claimants certification of waiver from payment of the otherwise required maintenance fees will result in the waiver being disallowed and the mining claims subject to forfeiture by BLM under 30 U.S.C. 28i.

The Paperwork Reduction Act of 1995 requires us to inform you that:

This information is being collected to allow the BLM to determine if you qualify for a waiver from the payment of \$100 per mining claim or site maintenance fee established in 30 U.S.C. 28f and the implementing regulations at 43 CFR 3830. A response to this request is required in accordance with the statute to obtain your

BLM would like you to know that you do not have to respond to this, or any other, Federal agency-sponsored information collection unless it displays a currently valid OMB control number.

Public reporting burden for this form is estimated to average 20 minutes (.33 hours) per response, including time to review instructions, gathering and maintaining data, and completing and reviewing the form. Direct comments regarding this burden estimate, or any other aspect of this form, to the U.S. Department of the Interior, Bureau of Land Management, (1004-0114) Bureau Information Collection Clearance Officer (WO-630), Mail Stop 401 LS, 1849 C St, N.W., Washington, D.C. 20240.

FOR OFFICIAL USE ONLY

02:8 A PI 3UA 0105

BLM AZ STATE OFFICE BECFIAFO

						2	
AFFI	DAVIT OF PER	FORMANCE OF ANNUAL	WORK		<u> </u>		_
1. Sta	ite of Arizona (	County of Garapa nesse Energy & Environ Roy & Stephens, Press 5)			HOENIX. ARIZONA	REC 7 S	
2.1(N	lame) adva	richel Energy of Engage	ss:	BLM Date	1.X.	CEIVED STATE OFFICE	
3 Po	By	· Roy E Stephens Pre	ardinate	Stamp	RID	EO E	
J. Res	side at (Address	3)			10Z	퓌	
	3499 SRA	TFIELD DR			20 AA	CE	
City _	AtLANTA	. County _ E	Detalo		_		
			111-17				
State	64 7in 300	1 @ boins dut					
State Seighted U.S.C.	EA Zip 303 en years of age 1001 pertaining	being duly sworn, o	depose and say that I am a forth in this affidavit, subject	citizen of the U	nited States	s, more tha	an
State c eighted U.S.C. correct	EA Zip 303 En years of age 1001 pertaining according to the	being duly sworn, of and that all of the facts set g to the filing of false, fictition he best of my knowledge in the	depose and say that I am a forth in this affidavit, subjected us, or fraudulent statements	citizen of the U ct to the provision s with the Unite	nited States ons and per d States, ar	s, more than nalties of 1 re true and	an 18
State correct	EA Zip 303 En years of age 1001 pertaining according to the	being duly swom, o	depose and say that I am a forth in this affidavit, subjected us, or fraudulent statements	citizen of the U ct to the provision s with the Unite	nited States ons and per d States, ar	s, more than alties of 1 re true and	an 18 1
State ceighted U.S.C. correct 4. Own	EA Zip 303 en years of age 1001 pertaining according to the	being duly sworn, of and that all of the facts set g to the filling of false, fictition be best of my knowledge, infaddress (If not shown in Iter	depose and say that I am a forth in this affidavit, subjectus, or fraudulent statements formation and belief.  ms 1-3 above).	s with the Unite	ons and per d States, ar	nalties of 1 re true and	18
State Seighted U.S.C. correct 4. Own	en years of age 1001 pertaining according to the ler's name and	being duly sworn, of and that all of the facts set g to the filing of false, fictition he best of my knowledge, infladdress (If not shown in Iter	depose and say that I am a forth in this affidavit, subjectus, or fraudulent statements formation and belief.  ms 1-3 above).	s with the Unite	ons and per d States, ar	nalties of 1 re true and	18
State Seighted U.S.C. correct 4. Own	en years of age 1001 pertaining according to the ler's name and	being duly sworn, of and that all of the facts set go to the filing of false, fictition he best of my knowledge, infaddress (If not shown in Iter of acquainted with the mining s) of said claim(s). Said contributed	depose and say that I am a forth in this affidavit, subjectus, or fraudulent statements formation and belief.  ms 1-3 above)	provements wered on this docu	ons and per d States, ar	nalties of 1 re true and	18
State Seighted U.S.C. correct 4. Own	en years of age 1001 pertaining according to the ler's name and	being duly sworn, of and that all of the facts set go to the filing of false, fictition he best of my knowledge, infaddress (If not shown in Iter of acquainted with the mining s) of said claim(s). Said contributed	depose and say that I am a forth in this affidavit, subjectus, or fraudulent statements formation and belief.  ms 1-3 above).	provements were	ons and per d States, ar	nalties of 1 re true and	18
State Geighter U.S.C. correct 4. Own  5. That expense	en years of age 1001 pertaining according to the er's name and l am personally e of the owner(s	being duly sworn, of and that all of the facts set go to the filing of false, fictition he best of my knowledge, infaddress (If not shown in Iter of acquainted with the mining s) of said claim(s). Said contributed	depose and say that I am a forth in this affidavit, subjectus, or fraudulent statements formation and belief.  This 1-3 above).  Claim(s). The work and implications group of claims, list	provements were don't county	re made by ment, are s	and at the	18
State ceighted U.S.C. correct 4. Own 5. That expense	P Zip 303 en years of age 1001 pertaining according to the er's name and I am personally e of the owner(s	being duly sworn, of and that all of the facts set go to the filing of false, fictition he best of my knowledge, infaddress (If not shown in Iter of acquainted with the mining s) of said claim(s). Said configure (optional) Mining District;	depose and say that I am a forth in this affidavit, subjectus, or fraudulent statements formation and belief.  Ins 1-3 above).  claim(s). The work and implications group of claims, list  GOUNTY RECORDER DATA (If available)	provements were	re made by	nalties of 1 re true and	18
State Geighter U.S.C. correct 4. Own  5. That expense	en years of age 1001 pertaining according to the er's name and l am personally e of the owner(s	being duly sworn, of and that all of the facts set go to the filing of false, fictition he best of my knowledge, infaddress (If not shown in Iter of acquainted with the mining s) of said claim(s). Said configure (optional) Mining District;	depose and say that I am a forth in this affidavit, subjectus, or fraudulent statements formation and belief.  This 1-3 above).  Claim(s). The work and implications group of claims, list	provements were don this docu	re made by ment, are s	and at the ituated in	18
State Geighter U.S.C. correct 4. Own  5. That expense	P Zip 303 en years of age 1001 pertaining according to the er's name and I am personally e of the owner(s	being duly sworn, of and that all of the facts set go to the filing of false, fictition he best of my knowledge, infraddress (If not shown in Iter acquainted with the mining s) of said claim(s). Said configure (optional) Mining District;  CLAIM/SITE NAME	claim(s). The work and implications group of claims, list  COUNTY RECORDER DATA (If available)  YA VA PAI, AZ BK 3949 P, 873	provements were ded on this docu	re made by ment, are s	and at the ituated in	18
State Geighter U.S.C. correct 4. Own  5. That expense	Zip 303 en years of age 1001 pertaining according to the er's name and  I am personally e of the owner(s)  AMC NUMBER	being duly sworn, of and that all of the facts set g to the filing of false, fictition in best of my knowledge, infladdress (If not shown in Iter acquainted with the mining s) of said claim(s). Said configuration (optional) Mining District;  CLAIM/SITE NAME	claim(s). The work and implications group of claims, list  COUNTY RECORDER DATA (If available)  YAVAPAI, AZ BK3939 P, 273	provements were don this docu  TWP	re made by ment, are so, Arizona.	and at the ituated in	18
State Geighter U.S.C. correct 4. Own  5. That expense	A Zip 303 en years of age 1001 pertaining according to the er's name and  I am personally e of the owner(s)  AMC NUMBER  35 6454  35 6454	being duly sworn, of and that all of the facts set go to the filing of false, fictition he best of my knowledge, infladdress (If not shown in Iter acquainted with the mining s) of said claim(s). Said configuration (optional) Mining District;  CLAIM/SITE NAME  CAMELOT # 1	claim(s). The work and implications group of claims, list  COUNTY RECORDER DATA (If available)  YAVAPAI, HZ BK3919 P, 273  Same above	provements were don't this docu	re made by ment, are s	and at the ituated in	18

Form: MCF108 Revised Jan. 2006 Page 1 of 2

R·W

RIND

TZN

14

14



# 9

Same above Br 3961 p.5

35,65,68

	BLM Date Stamp	RECEIVED BLM AZ STATE OFFICE 2010 AUG 19 A 8: 20 PHOENIX. ARIZONA
7	•	
8		
9		
10		
That between the dates starting at 12 o'clock noon or september 1, 20 10 at least \$ 3,000. Indicated a dollar pon said claim(s) or upon one or more of a contiguous contiguous group of claims for the benefit of all, not in the following persons were employed to perform PAVE BURNS + PONSER.  That the work and improvements performed were:  Latelulus markings alinding to amolyzing.  Dated: 8-10 Signature:	the work and improvements of meglin the Work.	described herein:
. Dated: 8-16-10 Signature:	Alipha Pris	Car. Eng & Co.
SUBSCRIBED AND SWORN TO before me, a Notary F	Public, this day of	of ling 200 1 C
ly:	014	

Form: MCF108 Revised Jan. 2006 Page 2 of 2

## United States Department of the Interior Bureau of Land Management

LANDS/RECREATION & PLANNING ONE N CENTRAL AVE PHOENIX, AZ 85004 -2203

No:

2195222

Receipt

Phone:

**Transaction #: 2265054** 

Date of Transaction: 08/19/2010

CUSTOMER: ROY E STEPHENS

3499 STRATFIELD DR NE ATLANTA,GA 30319-2530 US

LINE #	QTY	DESCRIPTION	REMARKS	UNIT PRICE	TOTAL
1	1.00	LOCATABLE MINERALS / MINING CLAIMS-NOT NEW-UNADJUD,ONE AUTH NO. ONLY / MINING CLAIM MONEY RECEIVED CASES: AMC356454/\$60.00	POL/WAIVER- 6	- n/a -	60.00
TOTAL:					\$60.00

		PAYMENT INFORMATION		
1	AMOUNT:	60.00	POSTMARKED:	N/A
	TYPE:	CHECK	RECEIVED:	08/19/2010
	CHECK NO:	8247		
	II I	STEPHENS, ROY E 3499 STRATFIELD DR NE ATLANTA GA 30319-2530 US		

REMARKS	

This receipt was generated by the automated BLM Collections and Billing System and is a paper representation of a portion of the official electronic record contained therein.

Form 3830-2 (March 2007)

## UNITED STATES DEPARTMENT OF THE INTERIOR BUREAU OF LAND MANAGEMENT

350

FORM APPROVED OMB NO. 1004-0114 Expires: February 28, 2010

#### MAINTENANCE FEE WAIVER CERTIFICATION

#### SEE INSTRUCTIONS ON REVERSE

- 1. This small miner waiver is filed for the assessment year beginning at noon on September 1, 2009 and ending at noon on September 1, 2010
- 2. The undersigned and all related parties owned ten or fewer mining claims, mill, or tunnel sites located and maintained on Federal lands in the United States of America on September 1, 2004.
- 3. The undersigned have performed the assessment work **required by law** for each mining claim listed **prior to filing this waiver** and understand that by filing this form; an affidavit of assessment work **must** be recorded by the December 30th following the filing of this waiver.
- 4. The undersigned understand that if the assessment work obligation has not yet come due under 30 U.S.C. 28 (for those claims in their first assessment year only); a notice of intent to hold reciting this condition **must** be recorded by the December 30th following the filing of this waiver.
- 5. The undersigned understand that mill and tunnel sites may also be listed upon this waiver and be waived from payment of the maintenance fee; and that a notice of intent to hold for these sites is required to be recorded by the December 30th immediately following the filing of this waiver.
- 6. The undersigned understand and acknowledge that pursuant to 43 U.S.C. 1212 and 18 U.S.C. 1001; the filing or recording of a false, fictitious, or fraudulent document with the Bureau of Land Management may result in a fine of up to \$250,000, a prison term not to exceed five years, or both.
- 7. The mining claims, mill or tunnel sites for which this waiver from payment of the maintenance fees is requested are:

	CLAIM OR SIT	E NAME	BLM RECORDATION SERIAL NUMBER
Camelot			Ame 356454
Camelof			PMC 3 5 65 54
Camelot			AM e 35 65 55
1.			7111/0 23
. Camele	+ # 7		AMC 356566
5. Coumelo	t # 7 t # 8 t # 9		AMC 35 65 66 AMC 35 65 67 AMC 35 65 68
1. Camela	t # 9		14mc 35 65 68
3.	2		
). ,			
10.			
The owner(s) (claimants) of the Hausuced En (Owner's		and sites are:  20 n Mental  34 stems, TNC  e  30319	Systems, Inc 134! Pay & Environmental Owner's Signature!
Cot anto (Str	reel or P.O. Box)	30319	
(City)	(State)	(Zip Code)	
			2009 PHO
(Owner's	s Name - Please Print)	_	(Owner's Signature)
(Str	reet or P.O. Box)		CCEI STA 24 X. A
(City)	(State)	(Zip Code)	TERM OF
			(Owner's Signature)
(Owner's	s Name - Please Print)	_	(Owner's Signature)
(Str	reet or P.O. Box)		
(City)	(54-4-)	(7: - C - 1-)	
(CILV)	(State)	(Zip Code)	

(Owner's Name - Please Print)	(Owner's Signature)				
(Street or P.O. Box)	(City)	(State)	(Zip Code)		
(Owner's Name - Please Print)	(Own	er's Signature)			
(Street or P.O. Box)	(City)	(State)	(Zip Code)		
(Owner's Name - Please Print)	(Own	er's Signature)			
(Street or P.O. Box)	(City)	(State)	(Zip Code)		
(Owner's Name - Please Print)	(Owne	er's Signature)			
(Street or P.O. Box)	(City)	(State)	(Zip Code)		

#### INSTRUCTIONS

- This certification is made under the provisions of § 1744 of Title 43 and § 28-28k of Title 30 of the United States Code; and the regulations thereunder (43 CFR Part 3830).
- 2. The claimant(s) must fill in the dates in paragraph 1 for the beginning and ending of the assessment year for which this waiver is sought.
- 3. The claimant(s) **must** fill in the date in paragraph 2 for the beginning of the assessment year for which this waiver is sought.
- All claim and site names and Bureau of Land Management (BLM) serial numbers must be listed for the mining claims, mill sites, and tunnel sites for which the waiver is sought.
- 5. All owners of the mining claims, mill sites, and tunnel sites and their addresses must be given.
- 6. This waiver form must be signed by all the claimants or their designated agent, in original form. If an agent is designated, a notarized designation of agent, signed by all of the claimants with proper address given, must be submitted with this waiver.
- 7. This form must be filed no later than September 1st for the upcoming assessment year in the BLM State Office where the mining claims or sites are recorded, or the waiver cannot be granted by the BLM. (Example: to obtain a waiver for the assessment year 2000, which begins at noon on September 1, 1999, you must qualify for and file for a waiver no later than September 1, 1999, in the proper BLM State Office).
- 8. For all mining claims which require assessment work, you must record an affidavit of labor on or before the December 30th immediately following the filing of this waiver. For all other mining claims or sites waived, you must record a notice of intent to hold on or before the December 30th immediately following the filing of this waiver.
- Mill and tunnel sites may also be listed upon this waiver and be waived from payment of the maintenance fee. A notice of intent to hold for these sites is required to be filed by the December 30th following the filing of this waiver.

#### NOTICE/BURDEN HOURS STATEMENT

The Privacy Act of 1974, as amended, and the regulation in 43 CFR 2.48(d) provide that you be furnished the following information in connection with the information required by this certification of waiver from rental fees.

**AUTHORITY:** 30 U.S.C. 28-28k; 43 U.S.C. 1201, 1457, 1740, and 1744; and 43 CFR 3830.

PRINCIPLE PURPOSE: This information is to be used to verify that the owner(s) (claimants) of a mining claim has complied with 30 U.S.C. 28f and is entitled to perform assessment work in lieu of paying the maintenance fee for the mining claims listed on this form.

ROUTINE USE: (1) Adjudication of the claimant(s) certification of waiver from paying the maintenance fee otherwise required by 30 U.S.C. 28f. (2) Disclosure may be made to appropriate Federal agencies when location is made within the agency's geographic area of responsibility. (3) Information from the record and/or the record will be transferred to the appropriate Federal, State, or local agency, or a member of the public in response to a specific request for pertinent information. (4) Information may also be provided to the Department of Justice or in a proceeding before a court or adjudicative body; or to Federal, State, local or foreign agencies when needed for enforcement of civil or criminal codes or applicable regulations concerning title rights upon the public land.

**EFFECT OF NOT PROVIDING INFORMATION:** Disclosure of this information is required by 30 U.S.C. 28f and 43 CFR Part 3830 for those qualified claimants wishing to take the small miner waiver allowed. Failure to supply the information required in this form to support the claimants certification of waiver from payment of the otherwise required maintenance fees will result in the waiver being disallowed and the mining claims subject to forfeiture by BLM under 30 U.S.C. 28i.

The Paperwork Reduction Act of 1995 requires us to inform you that:

This information is being collected to allow the BLM to determine if you qualify for a waiver from the payment of \$100 per mining claim or site maintenance fee established in 30 U.S.C. 28f and the implementing regulations at 43 CFR 3830. A response to this request is required in accordance with the statute to obtain your benefit.

BLM would like you to know that you do not have to respond to this, or any other, Federal agency-sponsored information collection unless it displays a currently valid OMB control number.

Public reporting burden for this form is estimated to average 20 minutes (.33 hours) per response, including time to review instructions, gathering and maintaining data, and completing and reviewing the form. Direct comments regarding this burden estimate, or any other aspect of this form, to the U.S. Department of the Interior, Bureau of Land Management, (1004-0114) Bureau Information Collection Clearance Officer (WO-630), Mail Stop 401 LS, 1849 C St, N.W., Washington, D.C. 20240.

FOR OFFICIAL USE ONLY

Rey E. Stephens

3499 Stratfield Drive

atlanta, Ma 30319

Check here is this is a change of address.

Telephone: 404-262-0386

E-mail address: R56p54332@ADL.Com

When Recorded Return Document to:

AFFID#	VIT OF PERF	DRMANCE OF ANNUAL W	ORK -			O
		ANTICAL V	OKK		709	Process .
3. Resid	le at (Address)			BLM Date Stamp	AUG 24 A ENIX, ARIZI	RECEIVED AZ STATE OF
City	ateasta	Stratfield Dru County De	at all-		WWO S	Ē
U.S.C. 1 correct a 4. Owne 5. That I expense	on pertaining according to the r's name and a service mental am personally of the owner(s	being duly sworn, de and that all of the facts set for the filing of false, fictitious best of my knowledge, information decrease (If not shown in Item acquainted with the mining of said claim(s). Said continuous (optional) Mining District;	orth in this affidavit, subjects, or fraudulent statement mation and belief.  Is 1-3 above)	ect to the provision to with the United when the United when the United when the United when the United States on	States, are	alties of 18 true and
Line No.	AMC NUMBER	CLAIM/SITE NAME	COUNTY RECORDER DATA (If available)	IVVP	RNG	SEC
1	AMC 356454	Camelet # 1	Yavapac 3449	813 TEN	R/W	1(
2	Amc 356 554	Camelot # 1  Camelot # 2  Camelot # 3	yarapai 3959	949 TON	NW	1 (
3	356555	Camelot # 3	yarapa 3959 p.	150 T8N	RIN	(1
4						
5				Manager 1		
6						

Form: MCF108 Revised Jan. 2006 Page 1 of 2



				BLM Date Stamp				
	Τ			<u></u>		<u> </u>		
7								
8								
9							ļ <u> </u>	· i
10								
7. Tha	t the following Robert 7	persons were employed to persons to be able to persons to be a persons to	perform the work a	Plasma C	ents descri	c atuda	in to	<u></u>
By: Notary My Co	Public ommission Exp au of Land Ma na State Offic az.bim.gov	PUBLIC PUBLIC	7 2013  No. of C  Check N  Receipt	laims: 3	· · · · · · · · · · · · · · · · · · ·	\$10 = <u> </u>	30 MC	

Form: MCF108 Revised Jan. 2006 Page 2 of 2

		Document to:					
3	499 Strat	freld Prive					
(	atlanton &	18 36319					
		is a change of address.					
elepho	ne: <u>(404)</u>	262-0386	_				
-maii a	adress: KSC	p 54332 @ abs. C	om				
					energy	-	CO.
FFIDA	VIT OF PERFO	RMANCE OF ANNUAL WO	ORK		Total and the second		7
State	of Asimona Cour	inty of <u>Yarapai</u>			Marriago.	AUG	RE
L (Nom	or Arizonia, Cou	y E. Stephens	ss:	BLM Date	X. ARIZONA	2	SA
		4	0.0	Stamp	RIZ	D	四百
reside	e at (Address)_	3499 Stratfie	ed Pr			Ċ	77
	010 1 to	County De	trall			2	M
		county					
,	yours or ago, a	being duly sworn, depend that all of the facts set for	irin in this attidavit elibi	act to the prov	licione of	nd nana	14:00 04 40
0.0. 10	or pertaining t	o the filing of false, fictitious best of my knowledge, infor	Or traudulent statemen	nts with the Ur	nited Sta	tes, are	true and
Owner	's name and ac	ddress (If not shown in Items	s 1-3 above). <u>Cldva</u>	nced Ener	gg &		
buruns	mental S	ddress (If not shown in Items	99 Stratfield	Prive a	tlanta	Isa	3031
That I a	am personally a	acquainted with the mining o	laim(s) The work and i	mnrovemente	Woro me	ado by o	
porioe (	or the owner(s)	or said claim(s). Said contig	duous group of claims,	isted on this d	ocumen	t, are sit	uated in the
_ Ca	lumbrá	_ (optional) Mining District; _	Garapeii	Co	unty, Ari	zona.	
Line No.	AMC NUMBER	CLAIM/SITE NAME	COUNTY RECORDE DATA (If available)	R TW	P	RNG	SEC
1	35, 65, 66	Camelat #7	3961 P3	TB	NI	2/10	14
2	35,65,67	Camelot # 8	yarmai 396104	48	September 198	2/10	14
3	35,65,68	Camelot # 8  Camelot # 9	yarapai	el ^s	2. 1	7) w	14
4	,		3961 53				¥ ,
5					Town Mark	A STATE OF THE STA	,1 ²
					VA IA	A	

Form: MCF108 Revised Jan. 2006 Page 1 of 2



				BLM Date Stamp			
			T-11-11-11-11-11-11-11-11-11-11-11-11-11				
7							
8							
9							
10							
8. Tha	Robert Ma	improvements performed we draging, establish.	ere: Establus,	hung mar photogra	kings,	studzu	ż terraci
a	malyzing	samples  99 Signature: Ray 2	E Stunto	2.			
9. Date	CDIRED AND	Sworn To before me, a N	lotary Public, this	17th	day of	August	2009
Ву:	CRIBLO	Ano				-0-	
	/ Public	DAS MAN DAN				.*	
Му Со	ommission_xp	bireser Jaly 10	2013 No. of C	Tlaima:	₹ ₹	\$10 = <b>3</b>	30
	au of Lant M na State Off az.blm.db	ALB COUNTY	Check N Receipt	Vo.: 79-7	I Init.	4	mc

Form: MCF108 Revised Jan. 2006 Page 2 of 2

## . United States Depart t of the Interior Bureau of Land Management

**BUSINESS & SUPPORT SVCS DIV** ONE N CENTRAL AVE SUITE 800 PHOENIX, AZ 85004 -4427

Phone: (602) 417-9200

Receipt

No:

1987994

Transaction #: 2052170

Date of Transaction: 08/26/2009

CUSTOMER: ROY E STEPHENS

3499 STRATFIELD DR NE ATLANTA,GA 30319-2530 US

LINE #	QTY	DESCRIPTION	REMARKS	UNIT PRICE	TOTAL
1	1.00	,	POL 2009/6 WAV	- n/a -	60.00
			TOTA	L:	\$60.00

PAYMENT INFORMATION						
1	AMOUNT:	60.00	POSTMARKED:	08/18/2009		
	TYPE:	CHECK	RECEIVED:	08/24/2009		
	CHECK NO:	7971				
	II I	STEPHENS, LOIS M 3499 STRATFIELD DR NE ATLANTA GA 30319-2530 US				

F		
	REMARKS	

This receipt was generated by the automated BLM Collections and Billing System and is a paper representation of a portion of the official electronic record contained therein.

Form 3830-2 (November 2007)

(Continued on page 2)

#### UND STATES DEPARTMENT OF THE INTERIOR BUREAU OF LAND MANAGEMENT

MAINTENANCE FEE WAIVER CERTIFICATION

FORM APPROVED OMB NO. 1004-0114

Expires: February 28, 2010

#### SEE INSTRUCTIONS ON PAGE 2

This small miner waiver is filed for the assessment year beginning at noon on September 1, OS and ending at noon on September 1,

2. The undersigned and all related parties owned ten or fewer mining claims, mill, or tunnel sites located and maintained on Federal lands in the United States of America on September 1, 08

3. The undersigned have performed the assessment work required by law for each mining claim listed prior to filing this waver and understand that by filing this form; an affidavit of assessment work must be recorded by the December 30th following the filing of this waiver.

4. The undersigned understand that if the assessment work obligation has not yet come due under 30 U.S.C. 28 (for those claims in their first assessment year only); a notice of intent to hold reciting this condition must be recorded by the December 30th following the filing of this waiver.

5. The undersigned understand that mill and tunnel sites may also be listed upon this waiver and be waived from payment of the maintenance fee; and that a notice of intent to hold for these sites is required to be recorded by the December 30th immediately following the filing of this waiver.

6. The undersigned understand and acknowledge that pursuant to 43 U.S.C. 1212 and 18 U.S.C. 1001; the filing or recording of a false, fictitious, or fraudulent document with the Bureau of Land Management may result in a fine of up to \$250,000, a prison term not to exceed five years, or both. 7. The mining claims, mill or tunnel sites for which this waiver from payment of the maintenance fees is requested are: BLM RECORDATION SERIAL NUMBER CLAIM OR SITE NAME 1. 2. 3. 35 65 68 4. 5. 6. 7. 8. 9. 10. Advanced Energy + Environmental Systems TNC. By. Por Estephino, Pres.

(Owner's Name - Please Print)


(Owner's Signature) The owner(s) (claimants) of the above mining claims and sites are: (Street or P.O. Box) atlanta GA 30319 (City) (State) (Zip Code) (Owner's Name - Please Print) (Owner's Signature) (Street or P.O. Box) (City) (Zip Code) (State) (Owner's Name - Please Print) (Street or P.O. Box) (Zip Code) (City) (State)

(Owner's Name - Please Print)	(Owner's Signature)				
(Street or P.O. Box)	(City)	(State)	(Zip Code		
(Owner's Name - Please Print)	(Own	er's Signature)			
(Street or P.O. Box)	(City)	(State)	(Zip Code)		
(Owner's Name - Please Print)	(Own	er's Signature)			
(Street or P.O. Box)	(City)	(State)	(Zip Code)		
(Owner's Name - Please Print)	(Owner's Signature)				
(Street or P.O. Box)	(City)	(State)	(Zip Code)		

agency of the United States any false, fictitious or fraudulent statements or representations as to any matter within its jurisdiction.

#### **INSTRUCTIONS**

- This certification is made under the provisions of §1744 of Title 43 and § 28-28k of Title 30 of the United States Code; and the regulations thereunder (43
- The claimant(s) must fill in the dates in paragraph 1 for the beginning and ending of the assessment year for which this waiver is sought.
- The claimant(s) must fill in the date in paragraph 2 for the beginning of the assessment year for which this waiver is sought.
- All claim and site names and Bureau of Land Management (BLM) serial numbers must be listed for the mining claims, mill sites, and tunnel sites for which the waiver is sought.
- All owners of the mining claims, mill sites, and tunnel sites and their addresses must be given.
- This waiver form must be signed by all the claimants or their designated agent, in original form. If an agent is designated, a notarized designation of agent, signed by all of the claimants with proper address given, must be submitted with this waiver.
- This form must be filed no later than September 1st for the upcoming assessment year in the BLM State Office where the mining claims or sites are recorded, or the waiver cannot be granted by the BLM. (Example: to obtain a waiver for the assessment year 2000, which begins at noon on September 1, 1999, you must qualify for and file for a waiver no later than September 1, 1999, in the proper BLM State Office).
- For all mining claims which require assessment work, you must record an affidavit of labor on or before the December 30th immediately following the filing of this waiver. For all other mining claims or sites waived, you must record a notice of intent to hold on or before the December 30th immediately following the filing of this waiver.
- Mill and tunnel sites may also be listed upon this waiver and be waived from payment of the maintenance fee. A notice of intent to hold for these sites is required to be filed by the December 30th following the filing of this waiver.



Fram 3830-2 (November 2007)

(City)

(Continued on page 2)

#### **ED STATES** DEPARTMENT OF THE INTERIOR BUREAU OF LAND MANAGEMENT

#### MAINTENANCE FEE WAIVER CERTIFICATION

FORM APPROVED OMB NO. 1004-0114

Expires: February 28, 2010
AMC 356454

by

SEE INSTRUCTIONS ON PAGE 2	AMC 356554 Q46
<ol> <li>This small miner waiver is filed for the assessment year beginning at noon on Septer 2. The undersigned and all related parties owned ten or fewer mining claims, mill, or United States of America on September 1, 08</li> <li>The undersigned have performed the assessment work required by law for each mining this form; an affidavit of assessment work must be recorded by the December 4. The undersigned understand that if the assessment work obligation has not yet come assessment year only); a notice of intent to hold reciting this condition must be recorded by the December 4. The undersigned understand that mill and tunnel sites may also be listed upon this state a notice of intent to hold for these sites is required to be recorded by the December 4. The undersigned understand and acknowledge that pursuant to 43 U.S.C. 1212 and fraudulent document with the Bureau of Land Management may result in a fine of 1. The mining claims, mill or tunnel sites for which this waiver from payment of the recorded series.</li> </ol>	runnel sites located and maintained on Federal lands in the AMC 35656 ning claim listed prior o filing this waver and understand that by a 30th following the filing of this waiver. The due under 30 U.S.C. 28 (for those claims in their first corded by the Decembe. 30th following the filing of this waiver, waiver and be waived from payment of the maintenance fee; and other 30th immediately following the filing of this waiver.  18 U.S.C. 1001; the filing or recording of a false, fictitious, or up to \$250,000, a prison term not to exceed five years, or both, maintenance fees is requested are:
CLAIM OR SITE NAME	BLM RECORDATION SERIAL NUMBER
Camelot #1	Ame 356454
Camelot #2	Ame 356554
Camelot #3	Ame 356555
1.	
).	
7	
<b>}</b>	
).	
0.	
The owner(s) (claimants) of the above mining claims and sites are:  Advances Fnerqy + Emulion mental Systems, Dre 2  (Owner's Name - Please Print)  3499 Stratfield Druie  (Street or P.O. Box)  Atlanta GA 30319	BY! Dog E. Stepheno, Presaent (Owner's Signature)
(City) (State) (Zip Code)	
(Owner's Name - Please Print)	(Owner's Signature)
(Street or P.O. Box)	700 P
(City) (State) (Zip Code)	DOB AUG
(Owner's Name - Please Print)	(Ow ier's Signature)
(Street or P.O. Box)	ON _A OFF

(Zip Code)

(State)

Wher	Recorded Re	eturn Document to:				
	3499	Stephens Straffield DR. TA, GA 30319				
		his is a change of address.				
		4-262-6386	•			
E-mail	l address:/	Rstep 54332 ea	od, com			
	-					
AFFID	AVIT OF PER	FORMANCE OF ANNUAL	WORK			.co
		County of YAVAPA		BLM	<b>2008 AUG</b> PHOENI	3
2. I (Na	ame)	Roy E. Stephen	2	Date ** Stamp	2 5	REC AZ s
3. Resi	de at (Address	s) 3499 Stratfie	ld Pruie	Statup	DB AUG I LI A 7: PHOENIX, ARIZONA	CEIVED STATE (
City	atlan	ta County 1	Derall		7 2 0NA	OFFICE
U.S.C.	1001 pertaining	being duly sworn, d, and that all of the facts set g to the filing of false, fictition be best of my knowledge, infraddress (If not shown in Item	Torus and avit, Subje	oct to the provis	sions and per	naities of 18
m	rronmenta	I Systems, Inc	, 34 99 Stratfi	eld Dr. Oct	laria M	a 30319
expense	am personaliv	acquainted with the mining s) of said claim(s). Said cont (optional) Mining District;	claim(s). The work and in iguous group of claims, lis			
	T	(Optional) withing District;	- favapai	Coun	ty, Arizona.	
Line No.	AMC NUMBER	CLAIM/SITE NAME	COUNTY RECORDER DATA (If available)	TWP	RNG	SEC
1	356454	Camelot # 1 Camelot # 2 Camelot # 3	Yarapa 13k	T81	R/W	1111
2	35 65 54	Camelot # 2	Yarapon BK 3959 PG. 94	19 181	RIW	11
3	356555	Camelot #3	yarapai BK 3959 pg 950	TEN	J	11
4						
5						
6	12 to	4				<u>. %</u>
	t		the state of the s	1		[

Form: MCF108 Revised Jan. 2006 Page 1 of 2

				BLM Date Stamp		HOENIX. ARIZONA	BAUGIU A 7:25	RECEIVED M AZ STATE OFFICE
7								
8								
9								
10								
7. That  Pool  8. That	guous group of the following pave Burn the work and increasing.	upon one or more of a contige of claims for the benefit of all, is persons were employed to pers	not including the larger the work as a larger place of the larger	ocation work and improvem wha Chen when y ahing y	ents describ , buc. k narkmys	ed herei	n: \$tep	hens
9. Date	ed: <i>X-/l-08</i>	Signature:/ VO	1 2 scepe	12.12		^		
		, , , , , , , , , , , , , , , , , , ,	tani Bublia this	Willia.	D'ANTANA	160	20 0	> &
SUBSOBSOBSOBSOBSOBSOBSOBSOBSOBSOBSOBSOBSOB	CRIBED AND	SWORN TO before me, a No Agrawal - Vijeta f	farancel.	A SON EXPINED	ALIVATORINIS AND THE PARTY OF T	KAEB KIN	_200	8

Form: MCF108 Revised Jan. 2006 Page 2 of 2

	STEPHENS				
ALLANT	STRATFIELO DR. TA,GA 30319				
	this is a change of address.				
1	1-262-6386 Petep 54332 @ ac	. P. a. Amaa			
	TO WARRINGTON TO THE PROPERTY AND ADMINISTRATION OF			~	B. <u></u>
AFFIDAVIT OF PE	RFORMANCE OF ANNUAL	WORK			La Algorithm (Control of the Control
	County of <u>YAVAPA</u>		BLM Date	AUG ILI A THE	RECEIVED AZ STATE
	3499 STRATE		Stamp	PIZC P	LED OF
s. Needlas at (Addis)	1 3 (CA)	LLU PR		₽ PA	OFFICE
	County C			S	
U.S.C. 1001 pertaining correct according to the	being duly sworn, one, and that all of the facts set one to the filling of false, fictition the best of my knowledge, information and the saddress (if not shown in Item Lal Systems, Americal Systems, Americal Systems, American shown in Item Lal S	us, or fraudulent statemer	ect to the provisi Its with the Unite	ons and per id States, ar	naities of 18 re true and
Environment	al Systems, Dre	-3499 Stratfre	expr.a	tlarta l	Ja 30319
5. That I am personal expense of the owner	y acquainted with the mining (s) of said claim(s). Said cont (optional) Mining District;	claim(s). The work and in liguous group of claims, it	ew i themevorent sted on this soci		
Line AMC	CLAIM/SITE NAME	COUNTY RECORDER	**************************************		<del></del>
No. NUMBER	The state of the s	DATA (If available)	TV/P	RNG	SEC
1 35,65,66	Camelat # 7	Garapai Pg 3	TON	RIW	14
2 35,65,67	Camelot # 8	0/2 3961 Pg. 4	T8N	R/W	
3 35, 45,68	Camelat # 7 Camelat # 8	1342 3961 pg 5	TZN	RIW	14
4		and the second s		NIW	14
5		فالمرافقة والمرافقة والمرا			
6	Miles and the constitute to the state of the	and the second seco			
Manager L	•				1

Form: MCF108 Revised Jan. 2006 Page 1 of 2

en e	ļ -	L.M ate amp	PHOENIX, ARIZONA	REQI
		Telligi i sa Sengar i sa Maran sengar	u A ARIZO	TATE OFF
<ul> <li>A second control of the control of the</li></ul>			D Z	
				and the second of the company of the second
7			aguanta a francisco de la constitución de la consti	A THE STREET OF THE STREET, ST.
8	nganakan dalah daga kalam kecamatan dari permetuan dan dari dan dari dan dari dan dari dan dari dari dan dari d			
10		The American Street, and the S		
September 1, 20 08 at least \$ 2, 250,000 Golfa upon said claim(s) or upon one or more of a contiguous a contiguous group of claims for the benefit of all, not in  7. That the following persons were employed to perform  Pare Burns, Robert Mac Elvain  B. That the work and improvements performed were:  Studying terrain, sampling,  analyzing samples.  P. Detert Esternic Signature:	s group or claims neluding the loca in the work and in Plasina C	tion work nprovements de	scribed herein	: Stephens
BUBSCRIBED AND SWORN TO before me, a Notary	100 8	A DAGEN T	Elux	
Visita Amaria al	Public, wild		sand-	20 0 8
Notary Public Vijeta Agranal	Public, Village GA	NAGA NOISE		20 0 3

Form: MCF108 Revised Jan 2006 Page 2 of 2

# United States Department of the Interior Bureau of Land Management

BUSINESS & SUPPORT SVCS DIV ONE N CENTRAL AVE SUITE 800 PHOENIX, AZ 85004 -4427

Phone: (602) 417-9200

No:

1761729

Receipt

Transaction #: 1819265

Date of Transaction: 08/14/2008

CUSTOMER: ROY STEPHENS

3499 STRATFIELD DR ATLANTA,GA 30319

LINE #	QTY	DESCRIPTION	REMARKS	UNIT PRICE	TOTAL
1	1.00	LOCATABLE MINERALS / MINING CLAIMS-NOT NEW- UNADJUD,ONE AUTH NO. ONLY / MINING CLAIM MONEY RECEIVED (455) CASES: AMC356454/\$60.00	POL 2008/6 WAV	- n/a -	60.00
			TOTA	L:	\$60.00

		PAYMENT INFORMATI	ION	
1	AMOUNT:	\$60.00	POSTMARKED:	8/11/08 0:00
	TYPE:	CHECK	RECEIVED:	08/14/2008
	CHECK NO:	4437		
		STEPHENS, ROY E 3499 STRATFIELD DR ATLANTA GA 30319		

REMARKS	

This receipt was generated by the automated BLM Collections and Billing System and is a paper representation of a portion of the official electronic record contained therein.

Form 3830-2 (March 2007)

#### UNITED STATES DEPARTMENT OF THE INTERIOR BUREAU OF LAND MANAGEMENT

FORM APPROVED OMB NO. 1004-0114 Expires: February 28, 2010

## MAINTENANCE FEE WAIVER CERTIFICATION

## SEE INSTRUCTIONS ON REVERSE

1. This small miner waiver is filed for the assessment year beginning at noon on September 1, or and ending at noon on September 1, or 2. The undersigned and all related parties owned ten or fewer mining claims, mill, or tunnel sites located and maintained on Federal lands in the United

3. The undersigned have performed the assessment work required by law for each mining claim listed prior to filing this waiver and understand that by filing this form; an affidavit of assessment work must be recorded by the December 30th following the filing of this waiver.

4. The undersigned understand that if the assessment work obligation has not yet come due under 30 U.S.C. 23 (for those claims in their first assessment year only); a notice of intent to hold reciting this condition must be recorded by the December 30th following the filing of this waiver.

5. The undersigned understand that mill and tunnel sites may also be listed upon this waiver and be waived from payment of the maintenance fee; and that a notice of intent to hold for these sites is required to be recorded by the December 30th immediately following the filing of this waiver.

6. The undersigned understand and acknowledge that pursuant to 43 U.S.C. 1212 and 18 U.S.C. 1001; the filing or recording of a false, fictitious, or fraudulent document with the Bureau of Land Management may result in a fine of up to \$250,000, a prison term not to exceed five years, or both. 7 The mining claims milt or tunnel sites for which this waiver &

CLAIM OR SI		or me mannenance tees	
	IE NAME		BLM RECORDATION SERIAL NUMBER
1. Camelot #			AMC 356454
2. Camelot # 2			Ame 356554
3. camelot # 3			AMC 356555
4.			
5.			
6.	No. As a resident and the second seco		And the second of the second o
7.			
8.	Martin programme (All Control of All Control of All Control of All Control of Control of All Con	The state of the s	
9.	· · · · · · · · · · · · · · · · · · ·	Andrew Strategic St. Chickenson at 1912 Style Schools and made 1922 Style Schools and the Style Style Schools and the Style St	August State August State College State College State
10.	n telephone de la		
The owner(s) (claimants) of the above mining claims	s and sites are:		- Designation - Designation - Property and the Property of the
Advanced Energy & Enu	wonmental	BY: 7E	E Strapens Pros
Advanced Energy & Env (Owner's Name - Please Print	59 Stems, INC	Water and the same of the same	Owner's Signature)
3499 Stratfield Dry (Street or P.O. Box)	Conferences and another control of the second street and the second street		
atlata, Sa 30	319		
(City) (State)	(Zip Code)		
4 - 3			
(Owner's Name - Please Print	C SACONDERM TO THE CONTROL OF THE THE PROPERTY OF THE THE PROPERTY OF THE		(Owler's Signature)
<u> </u>			(Owilor's Signature)
(Street or P.O. Box)	Article of the second of the s		
(City) (State)	(Zip Code)		
(Owner's Name - Please Print)	ANOSIRA,	ZIM30Hd	(Owr er's Signature)
(Street or P.O. Box)	0E :8 A F	SOOJ VNG S.	
(City) (State)	With a commenced, morning addressed by a proposition of a second	RECEI B.L.M. AZ ST	
(Continued on page 2)		ALCOUNTY IN IN IN	

(Owner's Name - Please Print)	(Owner	(Own r's Signature)			
(Street or P.O. Box)	(City)	(State)	(Zip Code)		
(Owner's Name - Please Print)	(Own r	's Signature)			
(Street or P.O. Box)	(City)	(State)	(Zip Code)		
(Owner's Name - Please Print)	(Own-r	's Signature)	The second of th		
(Street or P.O. Box)	(City)	(State)	(Zip Code)		
(Owner's Name - Please Print)	(Own-r	's Signature)			
(Street or P.O. Box)	(City)	(State)	(Zip Code)		

#### INSTRUCTIONS

- This certification is made under the provisions of § 1744 of Title 43 and § 28-28k of Title 30 of the United States Code; and the regulations thereunder (43 CFR Part 3830).
- The claimant(s) must fill in the dates in paragraph 1 for the beginning and ending of the assessment year for which this waiver is sought.
- The claimant(s) must fill in the date in paragraph 2 for the beginning of the assessment year for which this waiver is sought.
- All claim and site names and Bureau of Land Management (BLM) serial numbers must be listed for the mining claims, mill sites, and tunnel sites for which the waiver is sought.
- All owners of the mining claims, mill sites, and tunnel sites and their addresses must be given.
- 6. This waiver form must be signed by all the claimants or their designated agent, in original form. If an agent is designated, a notarized designation of agent, signed by all of the claimants with proper address given, must be submitted with this waiver.
- 7. This form must be filed no later than September 1st for the upcoming assessment year in the BLM State Office where the mining claims or sites are recorded, or the waiver cannot be granted by the BLM. (Example: to obtain a waiver for the assessment year 2000, which begins at noon on September 1, 1999, you must qualify for and file for a waiver no later than September 1, 1999, in the proper BLM State ( ffice).
- 8. For all mining claims which require assessment work, you must record an affidavit of labor on or before the December 30th immediately following the filing of this waiver. For all ther mining claims or sites waived, you must record a notice of intent to hold on or before the December 30th immediately following the filing of this waiver.
- 9. Mill and tunnel sites may also be listed upon this waiver and be waived from payment of the maintenance f.e. A notice of intent to hold for these sites is required to be filed by the December 30th following the filing of this waiver.

#### NOTICE/BURDEN HOURS STATEMENT

The Privacy Act of 1974, as amended, and the regulation in 43 CFR 2.48(d) provide that you be furnished the following information in connection with the information required by this certification of waiver from rental fees.

AUTHORITY: 30 U.S.C. 28-28k; 43 U.S.C. 1201, 1457, 1740, and 1744, and 43 CFR 3830.

PRINCIPLE PURPOSE: This information is to be used to verify that the owner(s) (claimants) of a mining claim has complied with 30 U.S.C. 28f and is entitled to perform assessment work in lieu of paying the maintenance fee for the mining claims listed on this form.

ROUTINE USE: (1) Adjudication of the claimant(s) certification of waiver from paying the maintenance fee otherwise required by 30 U.S.C. 28f. (2) Disclosure may be made to appropriate Federal agencies when location is made within the agency's geographic area of responsibility. (3) Information from the record and/or the record will be transferred to the appropriate Federal, State, or local agency, or a member of the public in response to a specific request for pertinent information. (4) Information may also be provided to the Department of Justice or in a proceeding before a court or adjudicative body; or to Federal. State, local or foreign agencies when needed for enforcement of civil or crimmal codes or applicable regulations concerning title rights upon the public land.

EFFECT OF NOT PROVIDING INFORMATION: Disclosure of this information is required by 30 U.S.C. 28f and 43 CFR Part 3830 for those qualified claimants wishing to take the small miner waiver allowed. Failure to supply the information required in this form to support the claimants certification of waiver from payment of the otherwise required maintenance fees will result in the waiver being disallowed and the mining claims subject to forfeiture by BLM under 30 U.S.C. 28i.

The Paperwork Reduction Act of 1995 requires us to inform you that:

This information is being collected to allow the BLM to determine if you qualify for a waiver from the payment of \$100 per mining claim or site maintenance fee established in 30 U.S.C. 28f and the implementing regulations at 43 CFR 3830. A response to this request is required in accordance with the statute to obtain your benefit.

BLM would like you to know that you do not have to respond to this, or any other, Federal agency-sponsored information collection unless it displays a currently valid OMB control number.

Public reporting burden for this form is estimated to average 20 minutes (.33 hours) per response, including time to review instructions, gathering and maintaining data, and completing and reviewing the form. Direct comments regarding this burden estimate, cr any other aspect of this form, to the U.S. Department of the Interior, Bureau of Land Management, (1004-0114) Bureau Information Collection Clearance C fficer (WO-630), Mail Stop 401 LS, 1849 C St., N.W., Washington, D.C. 20240.

FOR OFFICIAL USE ONLY

PHOENIX, ARIZONA

18:8 A FS OUA FOOS

B.L.M. AZ STATE OFFICE

(Form 3830-2, page 2)

Form 3830-2 (March 2007)

#### UNITED STATES DEPARTMENT OF THE INTERIOR BUREAU OF LAND MANAGEMENT

FORM APPROVED OMB NO. 1004-0114 Expires: February 28, 2010

## MAINTENANCE FEE WAIVER CERTIFICATION

## SEE INSTRUCTIONS ON REVERSE

AMC

1. This small miner waiver is filed for the assessment year beginning at noon on September 1, 27 and ending at noon on September 1, 2. The undersigned and all related parties owned ten or fewer mining claims, mill, or tunnel sites located and maintained on Federal lands in the United

3. The undersigned have performed the assessment work required by law for each mining claim listed prior to filing this waiver and understand that by filing this form; an affidavit of assessment work must be recorded by the December 30th following the filing of this waiver.

4. The undersigned understand that if the assessment work obligation has not yet come due under 30 U.S.C. 23 (for those claims in their first assessment year only); a notice of intent to hold reciting this condition must be recorded by the December 30th following the filing of this waiver.

5. The undersigned understand that mill and tunnel sites may also be listed upon this waiver and be waived from payment of the maintenance fee; and that a notice of intent to hold for these sites is required to be recorded by the December 30th immediately following the filing of this waiver.

6. The undersigned understand and acknowledge that pursuant to 43 U.S.C. 1212 and 18 U.S.C. 1001; the filing or recording of a false, fictitious, or fraudulent document with the Bureau of Land Management may result in a fine of up to \$250,000, a prison term not to exceed five years,

7. The mining claims, mill or	The state of the s		ent of the maintenance	
	CLAIM OR SITE	NAME	-	BLM RECORDATION SERIAL NUMBER
1. Came	lot # 1			AMC 356454
2. Canel	CONTRACTOR OF THE PROPERTY OF			Ame 356554
3. camel	# # 3			AMC 356555
4.				
5.				
6.				
7.				
8.				
9.		The section is the section of the se		
10.				
The owner(s) (claimants) of the	e above mining claims a	nd sites are:		
Advanced 89	IERGY & Envo	un ment 44	RV:	Por & Straken Pras
Advanced En Owner's 3499 Strath	Name - Please Print)	59 stems, II	vc,	Por E Stophens, Pres.
atlanta, Ir	eet or P.O. Box)	19		
(City)	(State)	(Zip Code)	****************	
(Owner's	Name - Please Print)		***************************************	(Owner's Signature)
(Stre	eet or P.O. Box)			
(City)	(State)	(Zip Code)		
(Owner's	Name - Please Print)	ANOSIA	A .XIM30Hq-	(Owi er's Signature)
15.				
(Stre	eet or P.O. Box)	UE :8 A	FS JUA FOOS	
(City)	(State)			
(Continued on page 2)			R.L.M. RECEIVE	
		O	TUIDOUG	1 1

RE 9/7/07

(Owner's Name - Please Print)	(Own		
(Street or P.O. Box)	(City)	(State)	(Zip Code)
(Owner's Name - Please Print)	(Own	r's Signature)	
(Street or P.O. Box)	(City)	(State)	(Zip Code)
(Owner's Name - Please Print)	awO)	r's Signature)	· · · · · · · · · · · · · · · · · · ·
(Street or P.O. Box)	(City)	(State)	(Zip Code)
•			
(Owner's Name - Please Print)	(Own	er's Signature)	
(Street or P.O. Box)	(City)	(State)	(Zip Code)

#### INSTRUCTIONS

- This certification is made under the provisions of § 1744 of Title 43 and § 28-28k of Title 30 of the United States Code; and the regulations thereunder (43 CFR Part 3830).
- The claimant(s) must fill in the dates in paragraph 1 for the beginning and ending of the assessment year for which this waiver is sought.
- The claimant(s) must fill in the date in paragraph 2 for the beginning of the assessment year for which this waiver is sought.
- All claim and site names and Bureau of Land Management (BLM) serial numbers must be listed for the mining claims, mill sites, and tunnel sites for which the waiver is sought.
- All owners of the mining claims, mill sites, and tunnel sites and their addresses must be given.
- 6. This waiver form must be signed by all the claimants or their designated agent, in original form. If an agent is designated, a notarized designation of agent, signed by all of the claimants with proper address given, must be submitted with this waiver.
- 7. This form must be filed no later than September 1st for the upcoming assessment year in the BLM State Office where the mining claims or sites are recorded, or the waiver cannot be granted by the BLM. (Example: to obtain a waiver for the assessment year 2000, which begins at noon on September 1, 1999, you must qualify for an i file for a waiver no later than September 1, 1999, in the proper BLM State (ffice).
- 8. For all mining claims which require assessment work, you must record an affidavit of labor on or before the December 30th immediately following the filing of this waiver. For all cther mining claims or sites waived, you must record a notice of intent to hold on or before the December 30th immediately following the filing of this waiver.
- 9. Mill and tunnel sites may also be listed upon this waiver and be waived from payment of the maintenance fi.e. A notice of intent to hold for these sites is required to be filed by the December 30th following the filing of this waiver.

#### NOTICE/BURDEN HOURS STATEMENT

The Privacy Act of 1974, as amended, and the regulation in 43 CFR 2.48(d) provide that you be furnished the following information in connection with the information required by this certification of waiver from rental fees.

AUTHORITY: 30 U.S.C. 28-28k; 43 U.S.C. 1201, 1457, 1740, and 1744; and 43 CFR 3830.

PRINCIPLE PURPOSE: This information is to be used to verify that the owner(s) (claimants) of a mining claim has complied with 30 U.S.C. 28f and is entitled to perform assessment work in lieu of paying the maintenance fee for the mining claims listed on this form.

ROUTINE USE: (1) Adjudication of the claimant(s) certification of waiver from paying the maintenance fee otherwise required by 30 U.S.C. 28f. (2) Disclosure may be made to appropriate Federal agencies when location is made within the agency's geographic area of responsibility. (3) Information from the record and/or the record will be transferred to the appropriate Federal, State, or local agency, or a member of the public in response to a specific request for pertinent information. (4) Information may also be provided to the Department of Justice or in a proceeding before a court or adjudicative body; or to Federal, State, local or foreign agencies when needed for enforcement of civil or criminal codes or applicable regulations concerning title rights upon the public land.

EFFECT OF NOT PROVIDING INFORMATION: Disclosure of this information is required by 30 U.S.C. 28f and 43 CFR Part 3830 for those qualified claimants wishing to take the small miner waiver allowed. Failure to supply the information required in this form to support the claimants certification of waiver from payment of the otherwise required maintenance fees will result in the waiver being disallowed and the mining claims subject to forfeiture by BLM under 30 U.S.C. 28i.

The Paperwork Reduction Act of 1995 requires us to inform you that:

This information is being collected to allow the BLM to determine if you qualify for a waiver from the payment of \$100 per mining claim or site maintenance fee established in 30 U.S.C. 28f and the implementing regulations at 43 CFR 3830. A response to this request is required in accordance with the statute to obtain your benefit.

BLM would like you to know that you do not have to respond to this, or any other, Federal agency-sponsored information collection unless it displays a currently valid OMB control number.

Public reporting burden for this form is estimated to average 20 minutes (.33 hours) per response, including time to review instructions, gathering and maintaining data, and completing and reviewing the form. Direct comments regarding this burden estimate, cr any other aspect of this form, to the U.S. Department of the Interior, Bureau of Land Management, (1004-0114) Bureau Information Collection Clearance C fficer (WO-630), Mail Stop 401 LS, 1849 C St., N.W., Washington, D.C. 20240.

FOR OFFICIAL USE ONLY

PHOENIX, ARIZONA

1E :8 A LS 9NA FOOS

B.L.M. AZ STATE OFFICE

03Λ13038 (Form 3830-2, page 2)

	Recorded Retu	rn Document to:				
	Oy E Ste					
		full Dr.				
	France,	Beogla 30319				
☐ Ch	eck here is this	s is a change of address				
		s is a change of address.				
		62 - 03 86				
L-man a	address/C	554332 enos.	com		AAA	~ ( ) ( ) N
					AMC 3	•
				•		56554
AFFIDA	VIT OF PERE	ORMANICE OF ANNUAL W	10 m17		AMC 35	56566
	WI OI FERT	OVERVICE OF ANNUAL M	ORK			B.L.
1. State	of Arizona, Co	unity of V d A and a				3 3
2 I (Nar	ne) 7	ounty of Yarapas Roy E. Stephe	ss:	BLM Date	PHOENIX, ARIZONA	AUG ARE
2. 1 (11d)		2. Stephe.	ns'	Stamp	$\Xi$	27 27
3. Resid	e at (Address)	3499 Strate	cell arise		AR!	STATE OFFIC
					70	89 OFF
City	atlani	County Def	tall		D	FICE
		. ^				
U.S.C. 1	001 pertaining	being duly sworn, de and that all of the facts set fi to the tiling of false, fictitious best of my knowledge, info	s, or fraudulent statemen	nts with the Uni	sions and peni ited States, are	alties of 18 true and
U.S.C. 1 correct a 4. Owner	001 pertaining according to the r's name and a	to the tiling of false, fictitious best of my knowledge, info ddress (If not shown in Item	s, or fraudulent statement or and belief. as 1-3 above).	act to the provi	ited States, are	alties of 18 e true and
U.S.C. 1 correct a 4. Owner	001 pertaining according to the r's name and a	to the tiling of false, fictitious best of my knowledge, info ddress (If not shown in Item	s, or fraudulent statement or and belief. as 1-3 above).	act to the provi	ited States, are	alties of 18 e true and
U.S.C. 1 correct a 4. Owner	001 pertaining according to the r's name and a tems	to the filing of false, fictitious best of my knowledge, info ddress (If not shown in Item	s, or fraudulent statement in and belief. as 1-3 above) at large	ect to the provints with the United Avanced Ta, Ya	sions and pendited States, are  Energy  30319	alties of 18 etrue and
U.S.C. 1 correct a 4. Owner System 5. That I	001 pertaining according to the r's name and a tems of the ample am personally	to the filing of false, fictitious best of my knowledge, info ddress (If not shown in Item 3499 Strong false) acquainted with the mining	s, or fraudulent statement rmation and belief. is 1-3 above).  A dela Ph. Adela.	ats with the United Avanced	sions and pen- ited States, are	alties of 18 e true and
U.S.C. 1 correct a 4. Owner System 5. That I	001 pertaining according to the r's name and a tems of the ample am personally	to the filing of false, fictitious best of my knowledge, inforderess (If not shown in Item 3499 Stratf acquainted with the mining) of said claim(s). Said continuous	s, or fraudulent statement of the statem	mprovements visted on this do	sions and pen- ited States, are 2 Energy 30 319 were made by ocument, are s	alties of 18 e true and
U.S.C. 1 correct a 4. Owner System 5. That I	on pertaining according to the r's name and a terms of the owner(s	to the filing of false, fictitious best of my knowledge, info ddress (If not shown in Item 3499 Strong false) acquainted with the mining	rmation and belief. is 1-3 above).  Cello Ph. Atlanticum (s). The work and in iguous group of claims,	mprovements visted on this do	sions and pen- ited States, are	alties of 18 e true and
U.S.C. 1 correct a 4. Owner System 5. That I	001 pertaining according to the r's name and a tems of the ample am personally	to the filing of false, fictitious best of my knowledge, inforderess (If not shown in Item 3499 Stratf acquainted with the mining) of said claim(s). Said continuous	s, or fraudulent statement of the statem	mprovements visted on this do	were made by ocument, are s	alties of 18 e true and
U.S.C. 1 correct a 4. Owner 5. That I expense	am personally of the owner(s	to the filing of false, fictitious best of my knowledge, inforderess (If not shown in Item 3499 Strong facquainted with the mining of said claim(s). Said continuous (optional) Mining District;  C.AIM/SITE NAME	claim(s). The work and iguous group of claims,	mprovements visted on this do	sions and penited States, are 2 2 2 3 2 9 were made by ocument, are somety, Arizona.	alties of 18 at true and at the ituated in the
U.S.C. 1 correct a 4. Owner 5. That I expense	am personally of the owner(s	to the filing of false, fictitious best of my knowledge, inforderess (If not shown in Item 3499 Strong facquainted with the mining of said claim(s). Said continuous (optional) Mining District;  C.AIM/SITE NAME	claim(s). The work and iguous group of claims, iguous group of claims, iguous de COUNTY RECORDE DATA (If available)	mprovements visted on this do	were made by ocument, are somety, Arizona.	and at the ituated in the
U.S.C. 1 correct a 4. Owner 5. That I expense Line No.	am personally of the owner(s	to the filing of false, fictitious best of my knowledge, inforderess (If not shown in Item 3499 Strate) acquainted with the mining of said claim(s). Said continuous (optional) Mining District;	claim(s). The work and iguous group of claims,  COUNTY RECORDE DATA (If available)	mprovements visted on this do	sions and pendited States, are served as a sign of the states, are served as a sign of the states and sign of the states are served as a sign of the states	alties of 18 e true and at the ituated in the
U.S.C. 1 correct a 4. Owner  5. That I expense  Line No.  1	am personally of the owner(s	to the filing of false, fictitious best of my knowledge, inforderess (If not shown in Item 3499 Strong facquainted with the mining of said claim(s). Said continuous (optional) Mining District;  C.AIM/SITE NAME	claim(s). The work and iguous group of claims,  COUNTY RECORDE DATA (If available)  Gravapai RR39	mprovements visted on this do  R  TWI  TA  TA  TWI  TA  TA  TA  TA  TA  TA  TA  TA  TA  T	sions and pendited States, are served as a sign of the states, are served as a sign of the states and sign of the states are served as a sign of the states	alties of 18 e true and at the ituated in the
U.S.C. 1 correct a 4. Owner  5. That I expense  Line No. 1 2 3	am personally of the owner(s	to the filing of false, fictitious best of my knowledge, inforderess (If not shown in Item 3499 Strong facquainted with the mining of said claim(s). Said continuous (optional) Mining District;  C.AIM/SITE NAME	claim(s). The work and iguous group of claims,  COUNTY RECORDE DATA (If available)  Gravapai RR39	mprovements visted on this do  R  TWI  TA  TA  TWI  TA  TA  TA  TA  TA  TA  TA  TA  TA  T	sions and pendited States, are served as a sign of the states, are served as a sign of the states and sign of the states are served as a sign of the states	alties of 18 e true and at the ituated in the

Form: MCF108 Revised Jan. 2006 Page 1 of 2

RE 9/7/07

	BLM Date Stamp	B.L.M. AZ STATE OFF  2001 AUG 27 A 8:  PHOENIX. ARIZONA
7		
8		
9		
10		
7. That the following persons were employed to performed Daye Burns, Robert Mac  8. That the work and improvements performed were:  terrain, sampling, digging, esta  analyzing Samples  9. Dated: 8-18-07 Signature:  advanse	Establishing Markings which troods, photos	By Pan E Stushus Pres
By: KER WIN Hollan	Public this 70	1 20 20 (Carandonne
Notary Public Control Control	101	STATE OF MYN HOLD
My Commission Expires 300 27200	O.A.	JAN. 27, 27, 2008
Bureau of Land Management Arizona State Office www.az.blm.gov	No. of Claims: 3 x Check No.: 4308 Ini. Receipt No.: 1554657 For BLM Use Only	\$10 3000 POTARY PUBLICATION

Form: MCF108 Revised Jan. 2006

Page 2 of 2

This form is available from the Arizona Department of Mines & Mineral Resources and may be reproduced.

E-mail	address: RE	554332 €ase, Co	m				
AFFID	AVIT OF PERF	ORMANCE OF ANNUAL W	VORK			8	
					PHOENIX, ARIZONA	001 A	
1. State	e of Arizona, Co	ounty of Jarapsa	ss: BI			AZ ST	1000
2.1 (Na	ame)	Roy E. Stephens 3499 Stratpe	Sta		, A	STATE 27 A	- 4
3. Resi	de at (Address)	3499 Stratpu	ed Dr.		RIZO	A E OF	
	0.62				ANA	0FFICE A 8: 31	1
		County S	epose and say that I am a citi	-		and the same of the same of the same of	
5. That expense	I am personally of the owner(s	acquainted with the mining of said claim(s). Said conti	gg Stratfield In claim(s). The work and improject iguous group of claims, listed yarapai.	vements ver	e made by nent, are s		76
			- Pril	Coi inty	Arizona.	· · · · · · · · · · · · · · · · · · ·	
Line No.	INIMARED	CLAIM/SITE NAME	COUNTY RECORDER DATA (If available)	TWP	RNG	SEC	
1	35,65,66		Yarapai Bk3961	TEN	R/W	14	
2	30.00						
-	35,65,67	Camelot #8	yampai Bk, 3461	T8N	R/W	14	١
3		Camelot # 9	yarapai 13k, 3461	T8N T8N	R/W R/W	14	
		Camelat # 8	yampai 13k, 3461 yawapai 13k, 3461	T8N		7	
3		Camelat # 8	yampai 13k, 3461 yawapai 13k, 3461	T8N		7	

Form: MCF108 Revised Jan. 2006 Page 1 of 2

When Recorded Return Document to:

Telephone: 404-262-0386

ROY E STEPHENS

3499 Stratfield Fr.

Atlanta, GA. 30319

Check here is this is a change of address.

# AFFIDAVIT OF PERFORNANCE OF ANNUAL WORK - page 2

	BLM Date Stamp	B.L.M. AZ STATE OFFICE 2001 AUG 27 A 8: 3 PHOENIX, ARIZONA
7		
8		
9		
10		
September 1, 20 2 at least \$ 2, 250,00 doll upon said claim(s) or upon one or more of a contiguous a contiguous group of claims for the benefit of all, not in the following persons were employed to perform the Burns, Robert Mac Elvers.  8. That the work and improvements performed were:  Studying torrain, sampling, a phalography a canalyzing of the performed were:  9. Dated: 8-17-07 Signature: Pen 9.	including the location work.  In the work and improvements describe  The plasma Chim, Duc.  Establishing corner in  Lagrang, establishing amples  Clarker, Pres Clar. Eng. 4	ed herein:  arkings  roads,  En Syst. 1 Die.
SUBSCRIBED AND SWOR I TO before me, a Notary		20 Opposit AI WYN
Notary Public Superior Superio	) Y	COMMISSION EXPIRES
Bureau of Land Management Arizona State Office www.az.bim.gov	No. of Claims: 3 x \$10 Check No.: 4303 Init. Receipt No.: 1554657 For BLM Use Only	Description of the state of the

Form: MCF108 Revised Jan. 2006 Page 2 of 2

## United States Department of the Interior

## Bureau of Land Management

BUSINESS & SUPPORT SVCS DIV ONE N CENTRAL AVE SUITE 800 PHOENIX, AZ 85004 -4427

Phone: (602) 417-9200

No:

1554657

Receipt

**Transaction #:** 1606246

Date of Transaction: 08/28/2007

CUSTOMER: ROY STEPHENS

3499 STRATFIELD DR ATLANTA,GA 30319

LINE #	QTY	DESCRIPTION	REMARKS	UNIT PRICE	TOTAL
1	1.00	CLADA MONIEW DECEMBER (455)	POL/WAIVER (6)	- n/a -	60.00
			ТОТА	L:	\$60.00

	PAYMENT INFORMATION				
1	AMOUNT:	\$30.00	POSTMARKED:	8/20/07 0:00	
	TYPE:	CHECK	RECEIVED:	08/27/2007	
	CHECK NO:	4302			
		STEPHENS, ROY E 3499 STRATFIELD DR ATLANTA GA 30319			
2	AMOUNT:	\$30.00	POSTMARKED:	8/20/07 0:00	
	TYPE:	CHECK	RECEIVED:	08/27/2007	
	CHECK NO:	4303			
	NAME:	STEPHENS, ROY E 3499 STRATFIELD DR ATLANTA GA 30319			

REMARKS	

This receipt was generated by the automated BLM Collections and Billing System and is a paper representation of a portion of the official electronic record contained therein.

Form 3830-2 (January 2004)

## UNITED STATES DEPARTMENT OF THE INTERIOR BUREAU OF LAND MANAGEMENT

MAINTENANCE FEE WAIVER CERTIFICATION AME 356566

FORM APPROVED OMB NO. 1004-0114 Expires: December 31, 2006 AMC 35654

1. This small miner waiver is filed for the assessment year beginning at noon on September 1, 2006 and ending a noon on September 1, 2007

 The undersigned and all related parties owned ten or fewer mining claims, mill, or tunnel sites located and maintained on Federal lands in the United States of America on September 1, 2006.

3. The undersigned have performed the assessment work required by law for each mining claim listed prior to filing this waiver and understand that by filing this form; an affidavit of assessment work must be recorded by the December 30th following the filing of this waiver.

4. The undersigned understand that if the assessment work obligation has not yet come due under 30 U.S.C. 28 ( or those claims in their first assessment year only); a notice of intent to hold reciting this condition must be recorded by the December 30th following the filling of this waiver.

5. The undersigned understand that mill and tunnel sites may also be listed upon this waiver and be waived from I ayment of the maintenance fee; and that a notice of intent to hold for these sites is required to be recorded by the December 30th immediately following the filing of this waiver.

6. The undersigned understand and acknowledge that pursuant to 43 U.S.C. 1212 and 18 U.S.C. 1001; the fill ig or recording of a false, fictitious, or fraudulent document with the Bureau of Land Management may result in a fine of up to \$250,000, a prison term not to exceed five years, or both.

7. The mining claims, mill or tunnel sites for which this waiver from payment of the maintenance fees is requested are:

arte, art an sind repris proprieta part de la Alfre de Alfre de la	CLAIM OR SI	TE NAME	BLM RECORDATION SERIAL NUMBER
Camelot	# 1	kente mil 18.4 km, inimir i 1860 (1869) 18.6 km de igd enn gang ryndyr degrygddod firmbyrdon o o'i biblioso y syddod bai'n i indi	AMC 35,64,54
. Camelot	#2		Ame 25 65 54
Camelet	#3	A CONTRACTOR OF THE CONTRACTOR	AMC 35.65.55
			Description of the second of t
. Camelet	#7		1 mc 35 65, 66
. Camplet	# 8		Ame 3565, 37
. Camelot	H Q		AMC 35, 65 68 3
			NATA 6 MARE
·.			700 F 8AM
0.	The state of the s	The state of the s	RETA D GOE
The owner(s) (claimants) of the		and sites are:	TIC. Peop E Stephens Pr
3799 5 +R	ect or P.O. Box)	and balling the state of the same of the s	advanced Energy &
ATLANTA	GN	30319	Environment Septems, Due
(City)	(State)	(Zip Code)	
1. Free WASTER S.	Fifther P. L.		
(Owner's	Name - Please Print	)	(Owner's Signature)
(Str	eet or P.O. Box)		
(City)	(State)	(Zip Code)	
(Owner's	Name - Please Print		(Owner's Signature)
(Stre	eet or P.O. Box)	Martingarian consistencia de la consistencia de la consistencia de la consistencia del cons	
(City)	(State)	(Zip Code)	
(Continued on page 2)			ENTERED IN COMPUTER 8/18/06 Mayer

		•		•
==				•
	(Owner's Name - Please Print)	(Own to	r's Signature)	
	(Street or P.O. Box)	(City)	(State)	(Zip Code)
	(Owner's Name - Please Print)	(Own)	's Signature)	oka utera apraktira kiran eran <del>grapaga yan da tabuna a</del>
	(Street or P.O. Box)	(City)	(State)	(Zip Code)
	Owner's Name - Please Print)	(Own ::	's Signature)	
	(Street or P.O. Box)	(City)	(State)	(Zip Code)
	(Owner's Name - Please Print)	(Own :r	's Signature)	
	(Street or P.O. Box)	(City)	(State)	(Zip Code)
<ul><li>2.</li><li>3.</li><li>4.</li><li>5.</li></ul>	This certification is made under the provisions of § 1744 of Title 43 and § 28-28k of Title 30 of the United States Code; and the regulations thereunder (43 CFR Part 3830).  The claimant(s) must fill in the dates in paragraph 1 for the beginning and ending of the assessment year for which this waiver is sought.  The claimant(s) must fill in the date in paragraph 2 for the beginning of the assessment year for which this waiver is sought.  All claim and site names and Bureau of Land Management (BLM) serial numbers must be listed for the mining claims, mill sites, and tunnel sites for which the waiver is sought.  All owners of the mining claims, mill sites, and tunnel sites and their addresses must be given.  This waiver form must be signed by all the claimants or their designated agent, in original form. If an agent is designated, a notarized designation of agent, signed by all of the claimants with proper address given, must be submitted with this waiver.	7. This form must be filed no la assessment year in the BLM State recorded, of the waiver cannot be waiver for the assessment year. I 1999, you must qualify for and 1999, in the proper BLM State (office of the state of the sta	granted by the BLM. (In 1000, which begins at the file for a waiver no late file).  quire assessment work, the December 30th immediate mining claims or site on or before the December 11 the December 12 the December 13 the December 14 the December 15 the December 15 the December 16 the December 16 the December 16 the December 17 the December 18 the	Example: to obtain a con on September I, or than September I, you must record andiately following the is waived, you must ser 30th immediately and be waived from old for these sites is
orov info	Privacy Act of 1974, as amended, and the regulation in 43 CFR 2.48(d) vide that you be furnished the following information in connection with the irrnation required by this certification of waiver from rental fees.  THORITY: 30 U.S.C. 28-28k; 43 U.S.C. 1201, 1457, 1740, and 1744; and 43	The Paperwork Reduction Act of 1990. This information is being collected to for a waiver from the payment of 110 established in 30 USC. 28f and the irresponse to this request is required in benefit.	allow the BLM to dete 00 per mining claim or implementing regulations	rmine if you qualify site maintenance fee at 43 CFR 3830. A
PRI	INCIPLE PURPOSE: This information is to be used to verify that the ter(s) (claimants) of a mining claim has complied with 30 U.S.C. 28f and is tled to perform assessment work in lieu of paying the maintenance fee for the	BLM would like you to know that you Federal agency-sponsored information OMB control number.	do not have to respond collection unless it disp	to this, or any other, lays a currently valid

mining claims listed on this form.

ROUTINE USE: (1)Adjudication of the claimant(s) certification of waiver from paying the maintenance fee otherwise required by 30 U.S.C. 28f. (2) Disclosure may be made to appropriate Federal agencies when location is made within the agency's geographic area of responsibility. (3) Information from the record and/or the record will be transferred to the appropriate Federal, State, or local agency, or a member of the public in response to a specific request for pertinent information. (4) Information may also be provided to the Department of Justice or in a proceeding before a court or adjudicative body; or to Federal, State, local or foreign agencies when needed for enforcement of civil or criminal codes or applicable regulations concerning title rights upon the public land.

EFFECT OF NOT PROVIDING INFORMATION: Disclosure of this information is required by 30 U.S.C. 28f and 43 CFR Part 3830 for those qualified claimants wishing to take the small miner waiver allowed. Failure to supply the information required in this form to support the claimants certification of waiver from payment of the otherwise required maintenance fees will result in the waiver being disallowed and the mining claims subject to forfeiture by BLM under 30 U.S.C. 28i.

Public reporting burden for this form is estimated to average 8 minutes (0 133 hours) per response, including time to review instructions, gathering and maintaining data, and completing and reviewing the form. Direct comments regarding this burden estimate, or any other aspect of this form, to the U.S. Department of the Interior, Bureau of Land Management, (1004-0114) Bureau information Collection Clearance of ficer (WO-630) Mail Stop 401 LS, 1849 C St. N.W., Washington, D.C. 20240.

500 m FOR OFFICIAL USE ONLY BEK m

RECEIVED BUREAU OF LAND MANAGEMENT

2006 AUG 14 P 1: 11

ARIZONA STATE OFFICE PHOENIX, ARIZONA

JUP WE THE DIET

-	3	Recorded Ret Poy Steph 499 Stnet Citlanta, C	turn Document to:						
			nis is a change of address.						
			-262-038 <b>6</b> tep 54332@ad.Com						
_	FFID	N/IT OF DED							
1. 2. 3.	State I (Nar Resid	e of Arizona, Come) Roy Ede at (Address	ounty of Jarapai  Stephens y % adraws & PRES.  TELED LOR.	ss:  of Environments  conergy systems, Fre	BLM Date Stam		ARIZONA STATE OFFIC	PE 1 H	AND MANAGEMEN
Sta eig U.S	ate <u>6,</u> hteen S.C. 1 rrect a	✓Zip 363 years of age, 001 pertaining according to the	County Co	pose and say that I am a orth in this affidavit, subject, or fraudulent statemen	a citize ect to t ts with	en of the Un the provision the United	ited States ns and pen I States, are	, more tha	an
5. 7	That I	A $\mathcal{E}$ $\mathcal{E}$ $\mathcal{E}$ $\mathcal{E}$ $\mathcal{E}$ $\mathcal{E}$ am personally	acquainted with the mining of	s 1-3 above).					_
exp	ense	of the owner(s	s) of said claim(s). Said conti (optional) Mining District;	guous group of claims, lis	nprove sted o	n this docui	e made by ment, are s , Arizona.	and at the ituated in	e the
	Line No.	AMC NUMBER	CLAIM/SITE NAME	COUNTY RECORDER DATA (If available)	1	TWP	RNG	SEC	7
	1	356454	CAMOLOT #1	garapai, A2 BK3949 p \$7		TBN	RIW	11	
-	2	35 65 54	CAMelot # 2	garapai. A2. BK 3959 p. 9 Getapani , 12		T 8N	RIN	l (	
		3565,66	#.3	OK 3959 P.9.	50	F3N	Rin	11	-

avara: 142 43961 p.4

CAMElot 4 B

CAme/ot

35, 65,68

Form: MCF108 Revised Jan. 2006 Page 1 of 2

Riw

R, W

14

-8a

	BLM Date Stamp
7	
8	
9	
10	
8. That the work and improvements performed were:  terrain, Dampling, dragging, po	Establising marking; Studying
9. Dated: 8 Signature:	y Public this G day of AUG 2006
SUBSCRIBED AND SWORN TO BEIOLE ME, a Notal	, , , , , , , , , , , , , , , , , , , ,
By: Linda R Mills Notary Public Finds LML	
Notary Public And Mills  My Commission Expires Sure 39, 30	010
7. 7.6 7.	No. of Claims: x \$10 =

Form: MCF108 Revised Jan. 2006 Page 2 of 2

This form is available from the Arizona Department of Mines & Mineral Resources and may be reproduced.

## **United States Department of the Interior Bureau of Land Management**

**BUSINESS & SUPPORT SVCS DIV** ONE N CENTRAL AVE PHOENIX, AZ 85004 -2203

Phone: (602) 417-9200

Receipt

No:

1334725

**Transaction #: 1379816** 

Date of Transaction: 08/15/2006

CUSTOMER: ROY STEPHENS

3499 STRATFIELD DR ATLANTA,GA 30319

LINE #	QTY	DESCRIPTION	REMARKS	UNIT PRICE	TOTAL
1	1.00		WAIVER / POL 2006 (6)	- n/a -	60.00
TOTAL: S					\$60.00

		PAYMENT INFORMATION		
1	AMOUNT:	\$60.00	POSTMARKED:	08/11/2006
	TYPE:	CHECK	RECEIVED:	08/14/2006
	CHECK NO:	4156		
		STEPHENS, ROY E 3499 STRATFIELD DR ATLANTA GA 30319		

REMARKS	

This receipt was generated by the automated BLM Collections and Billing System and is a paper representation of a portion of the official electronic record contained therein.

F cm 3830-2 (_January 2004)

## UNITED STATES DEPARTMENT OF THE INTERIOR BUREAU OF LAND MANAGEMENT

## MAINTENANCE FEE WAIVER CERTIFICATION AMC 356 454

FORM APPROVED OMB NO. 1004-0114 Expires: December 31, 2006

SEE INSTRUCTIONS ON REVERSE

AMC 356 554

1_ This small miner waiver is filed for the assessment year beginning at noon on September 1, 05_ and ending at noon on September 1, 06_.

2_ The undersigned and all related parties owned ten or fewer mining claims, mill, or tunnel sites located and maintained on Federal lands in the United States of America on September 1,2005.

3_ The undersigned have performed the assessment work **required by law** for each mining claim listed **prior to filing this waiver** and understand that by filing this form; an affidavit of assessment work **must** be recorded by the December 30th following the filing of this waiver.

4_ The undersigned understand that if the assessment work obligation has not yet come due under 30 U.S.C. 28 (for those claims in their first assessment year only); a notice of intent to hold reciting this condition must be recorded by the December 30th following the filing of this waiver.

5. The undersigned understand that mill and tunnel sites may also be listed upon this waiver and be waived from payment of the maintenance fee; and that a notice of intent to hold for these sites is required to be recorded by the December 30th immediately following the filing of this waiver.

6. The undersigned understand and acknowledge that pursuant to 43 U.S.C. 1212 and 18 U.S.C. 1001; the filing or recording of a false, fictitious, or fraudulent document with the Bureau of Land Management may result in a fine of up to \$250,000, a prison term not to exceed five years, or both.

7. The mining claims, mill or tunnel sites for which this waiver from payment of the maintenance fees is requested are:

	CLAIM OR SIT	TE NAME		BLM RECOR	DATIO	N SERIA	AL NUMBER
1. Comelot	#1			AMC	35	64	54
2. Camelot	+42			AMC	25	65	54
3. Camelot	++3			AMC	3.5	65	55
4.							
5.							
6.							
7.	2						
8.	a						
9.							
10.							
The owner(s) (claimants) of the	ne above mining claims	and sites are:					
(Owner'	s Name - Please Print)	ONMENTAL Q	avances	Energy +	EM74	isons	nental Sy teshens, Pr
3499 STRATT	FIELD, DRIVE reet or P.O. Box)	= O JOIZING, TIVE		(e mier e sign	BYS	0 1	And D
ATIANTA (Str	reet or P.O. Box)	20210			100	18.5	Cephins, Pr
(City)	(State)	(Zip Code)					
(Owner's	Name - Please Print)			(Owner's Sign	nature)		
(Str	reet or P.O. Box)						
(City)	(State)	(Zip Code)					
(Owner's	Name - Please Print)			(Owner's Sign	nature)		Page 1
				H		<u> </u>	P
(Stre	eet or P.O. Box)			m i	TA	2005 AUG	5 B 22
(City)	(State)	(Zip Code)		<u>&gt;</u>	TR.		AREA AREA
(Continued on page 2)				2	70		ACK.
				Z	S A	U	395
	EN	TERED IN COL	PUTER	N. A.	1	بب 0	
		122105 MAN				_	
		10000					

(Owner's Name - Please Print)	(Ow	ner's Signature)	
(Street or P.O. Box)	(City)	(State)	(Zip Code)
(Owner's Name - Please Print)	(Ow	ner's Signature)	
(Street or P.O. Box)	(City)	(State)	(Zip Code)
(Owner's Name - Please Print)	(Ow	ner's Signature)	
(Street or P.O. Box)	(City)	(State)	(Zip Code)
(Owner's Name - Please Print)	(Own	ner's Signature)	
(Street or P.O. Box)	(City)	(State)	(Zip Code)

#### INSTRUCTIONS

- This certification is made under the provisions of § 1744 of Title 43 and § 28-28k of Title 30 of the United States Code; and the regulations thereunder (43 CFR Part 3830).
- The claimant(s) must fill in the dates in paragraph 1 for the beginning and ending of the assessment year for which this waiver is sought.
- The claimant(s) must fill in the date in paragraph 2 for the beginning of the assessment year for which this waiver is sought.
- All claim and site names and Bureau of Land Management (BLM) serial numbers must be listed for the mining claims, mill sites, and tunnel sites for which the waiver is sought.
- All owners of the mining claims, mill sites, and tunnel sites and their addresses must be given.
- This waiver form must be signed by all the claimants or their designated agent, in original form. If an agent is designated, a notarized designation of agent, signed by all of the claimants with proper address given, must be submitted with this waiver.
- 7. This form must be filed no later than September 1st for the upcoming assessment year in the BLM State Office where the mining claims or sites are recorded, or the waiver cannot be granted by the BLM. (Example: to obtain a waiver for the assessment year 2000, which begins at noon on September 1, 1999, you must qualify for and file for a waiver no later than September 1, 1999, in the proper BLM State Office).
- 8. For all mining claims which require assessment work, you **must** record an affidavit of labor on or before the December 30th immediately following the filing of this waiver. For all other mining claims or sites waived, you must record a notice of intent to hold on or before the December 30th immediately following the filing of this waiver.
- Mill and tunnel sites may also be listed upon this waiver and be waived from
  payment of the maintenance fee. A notice of intent to hold for these sites is
  required to be filed by the December 30th following the filing of this waiver.

#### NOTICE/BURDEN HOURS STATEMENT

The Privacy Act of 1974, as amended, and the regulation in 43 CFR 2.48(d) provide that you be furnished the following information in connection with the information required by this certification of waiver from rental fees.

**AUTHORITY:** 30 U.S.C. 28-28k; 43 U.S.C. 1201, 1457, 1740, and 1744; and 43 CFR 3830.

PRINCIPLE PURPOSE: This information is to be used to verify that the owner(s) (claimants) of a mining claim has complied with 30 U.S.C. 28f and is entitled to perform assessment work in lieu of paying the maintenance fee for the mining claims listed on this form.

ROUTINE USE: (1) Adjudication of the claimant(s) certification of waiver from paying the maintenance fee otherwise required by 30 U.S.C. 28f. (2) Disclosure may be made to appropriate Federal agencies when location is made within the agency's geographic area of responsibility. (3) Information from the record and/or the record will be transferred to the appropriate Federal, State, or local agency, or a member of the public in response to a specific request for pertinent information. (4) Information may also be provided to the Department of Justice or in a proceeding before a court or adjudicative body; or to Federal, State, local or foreign agencies when needed for enforcement of civil or criminal codes or applicable regulations concerning title rights upon the public land.

EFFECT OF NOT PROVIDING INFORMATION: Disclosure of this information is required by 30 U.S.C. 28f and 43 CFR Part 3830 for those qualified claimants wishing to take the small miner waiver allowed. Failure to supply the information required in this form to support the claimants certification of waiver from payment of the otherwise required maintenance fees will result in the waiver being disallowed and the mining claims subject to forfeiture by BLM under 30 U.S.C. 28i.

The Paperwork Reduction Act of 1995 requires us to inform you that:

This information is being collected to allow the BLM to determine if you qualify for a waiver from the payment of \$100 per mining claim or site maintenance fee established in 30 U.S.C. 28f and the implementing regulations at 43 CFR 3830. A response to this request is required in accordance with the statute to obtain your benefit.

BLM would like you to know that you do not have to respond to this, or any other, Federal agency-sponsored information collection unless it displays a currently valid OMB control number.

Public reporting burden for this form is estimated to average 8 minutes (0.133 hours) per response, including time to review instructions, gathering and maintaining data, and completing and reviewing the form. Direct comments regarding this burden estimate, or any other aspect of this form, to the U.S. Department of the Interior, Bureau of Land Management, (1004-0114) Bureau Information Collection Clearance Officer (WO-630), Mail Stop 401 LS, 1849 C St, N.W., Washington, D.C. 20240.

ANOZINA ARIZONA ARIZONA ARIZONA ARIZONA

10 € d h- 900 5002

LAND MANAGEMENT

3499 STRATFIELD DR. OTLANTA.GA. 30319			
☐ Check here is this is a change of address.  Telephone: 404 - 362 - 0386  E-mail address: RStop 54332 Caol · Com			
	AMO	2 356.	454
	AMC	3565	54
AFFIDAVIT OF PERFORMANCE OF ANNUAL WORK			
1. State of Arizona, County of YAVAPAI ss:  2. I (Name) Roy E. STEPHENS	BLM Date Stamp	ARI STATE PHOENIX	LAND MY
3. Reside at (Address) 3499 STRATFIELD DRIVE  City Ottoward County DEKALB		ZONA OFFICE ARIZONA	-4 P 3: (
State AZip 303/9 being duly sworn, depose and say that I am eighteen years of age, and that all of the facts set forth in this affidavit, sub U.S.C. 1001 pertaining to the filing of false, fictitious, or fraudulent statemed correct according to the best of my knowledge, information and belief.  4. Owner's name and address (If not shown in Items 1-3 above). Using the statement of the shown in Items 1-3 above).	ents with the Unite	ed States, are	more than alties of 18 at true and men
5. That I am personally acquainted with the mining claim(s). The work and expense of the owner(s) of said claim(s). Said contiguous group of claims,  Columbia (optional) Mining District;	improvements we listed on this doc )		and at the ituated in the
Line No. AMC NUMBER CLAIM/SITE NAME COUNTY RECORDE DATA (If available)	ER TWP	RNG	SEC
1 356454 Camelot #1 Yavapai Bk39	149,99873 781	V RIW	[[
2 356534 Camelot#2 yavapai Bb395	949 78 N	RIW	[]
3 356555 Camelot #3 Yavapu Blo39	59pg950 T8N	RIW	//
5			
. 6			

When Recorded P, turn Document

Form: MCF108 Revised June 2005 Page 1 of 2

ENTERED IN COMPUTER

RECEIVED BUREAU OF LAND MANAGEMENT

2005 AUG -4 P 3: 01

BLM


		BLM Date Stamp	ARIZ STATE ( PHOENIX,	ONA OFFICE ARIZONA		
7	·					
8						
9						
10						
8. That the work and improvements performed were: a suppling digging establish analying Danuples.  9. Dated: 8-2-05 Signature: Advanced	lars worth of wor us group of claim including the loc  The work and  I Plasma  Establish  Ing raals  Energy  Energy	k and improse for the bation work improvements of the windows of t	ovements venefit of all, ents describents	vere done a wholly or p	nd perform artly outsid	ed e of  was  vigas  ain),
SUBSCRIBED AND SWORN TO before me, a Notary	Public, this <u>In</u>	nd "	day of Aug	gist 20	505 .	
Notary Public haya G. Woodcof  My Commission Expires 4 - 9 - 08					Olimbia E	NE NE
Bureau of Land Management Arizona State Office www.az.blm.gov	No. of Clain Check No.: Receipt No.: For BLM Use	4080	x \$5 Init(	5=15, v	ON 20	
				TC	Mona	•

Form: MCF108 Revised June 2005

Page 2 of 2

### United States Department of the Interior Bureau of Land Management

BUSINESS & SUPPORT SVCS DIV 222 N CENTRAL AVE PHOENIX, AZ 85004 -2203 Phone: (602) 417-9200



**Transaction #:** 1162448

Receipt . . . F

**Date of Transaction:** 08/08/2005

**CUSTOMER: ROY STEPHENS** 

3499 STRATFIELD DR ATLANTA,GA 30319

INE #	QTY	DESCRIPTION	REMARKS	UNIT PRICE	TOTAL
1	1.00	LOCATABLE MINERALS / MINING CLAIMS-NOT NEW-UNADJUD,ONE AUTH NO. ONLY / MINING CLAIM MONEY RECEIVED (455) CASES: AMC356566/\$30.00	WAIVER/POL 2005 -	- n/a -	30.00

	PAYMENT INFORMATION	V	
1 AMOUNT:	\$30.00	POSTMARKED:	08/02/2005
TYPE:	CHECK	RECEIVED:	08/05/2005
CHECK NO:	4000		
	STEPHENS, ROY E 3499 STRATFIELD DR ATLANTA GA 30319		

# REMARKS

This receipt was generated by the automated BLM Collections and Billing System and is a paper representation of a portion of the official electronic record contained therein.

ENTERED IN COMPUTER

4110 356566 356454 354554

Ms. Mary Hyde,

Mary, I am enclosing 4 documents concerning claims we label as Camelot I, 2, 3, 7,8 & 9.

We hope the attached might help in your examination of the title to these claims. If we can help further, please advise.

Roy E. Stephens, President

Advanced Energy and Environmental Systems, Inc. 404 262 0386 Tele 404 846 0189 Fax RStep54332@aol.com

SRP's sent 3/28/05 px+

ANOZIZA STATE OFFICE PHOENIX, ANIZONA

8E : SI CJ SS HAM 2001

THEMESO DA SAUR THEMESO ANAM CHA.J Ms. Mary Hyde Bureau of Land Management 222 N. Central Ave. Phoenix, AZ 85004-2203

Dear Mary,

June 21, 2002

Enclosed please find 52 copies of Notification 3814-4 "Notice of Intent to Locate a Lode or Placer Minning Claim on Lands Patented under the Stock Raising Homestead Act of 1916, as amended, that have as of this date been sent Certified Mail to the 52 surface owners, with return receipt requested.

Also enclosed is a copy of Yavapai County, AZ GIS Interactive Mapping Form, which has been attached to each of the above forms and sent to each of the 52 surface owners.

Further, each surface owner has been sent an area map, showing the location of the "Camelot" claims to be made, numbers I through 30 inclusive. Each lode claim is 600 feet by 1,500 feet in size.

No activity will be conducted on the "Camelot" claims until the proper time has expired, and notification of the status of each notification effort is reported to you.

Thank you for your cooperation.

Very truly yours,

Roy E. Stephens,

3499 Stratfield Drive NE

Atlanta, GA 30319

Tele: 404 262 0386

Fax: 404 846 0189 RStep54332@aol.com

PS: Also enclosed is my check for \$1,300 for the fee made payable to Department of the Interior & BLM, which represents a \$25.00 payment for each of the 52 surface owners.

ARIZONA STATE OFFICE ANOZINA SIMBOH¶

8E : SI d S S HAM 2005

THE WASHER BUNE OF THE MEMBER ON A LI Fax 602 417 9399



Attn: Tinac Marie

Jan 24, 2003

Would you kindly check the following:

I am faxing a copy of your print out recently sent to me:
On serial number 356454 Case type 38410l ROBERT MACELVAIN should be shown as living in Eufaula, AL (Not FL), and at 725 Randolph St. Eufaula, AL 36027.
I should be shown as: Roy Stephens, 3499 Stratfield Dr., Atlanta, GA 30319 on your records my name is spelled incorrectly, and the address is incorrect. We show this as Camelot #1. Would you kindly have this corrected. I attach a copy of Camelot #1.

I am also faxing copies of Camelot #'s 2 and 3. I do not have them as being listed With the BLM. I attach copies of these two claims also. Please list, or advise me what is needed to have these two claims properly listed. We believe these claims to be recorded, but we do not have BLM numbers for them. Please record, or advise what costs are needed, and I will send check to have these claims recorded, as shown in the copies attached.

On claim number AMC356566 is not shown on your print out. A copy of this claim Camelot #7 is attached. Will you please verify that this claim is current.

On claim number AMC 356567 Robert MacElvain is incorrectly shown as living In (FL), should be AL, I am shown correctly. It is correctly shown as Camelot #8.

My records show Camelot #9 has been recorded, under Number 356568. However, your print out does not show this claim at all.

I am sending copies of two claims: 356566 and 356568. These two claims are not shown on the print out sent to me (a copy of which is attached.)

To sum up: BLM's print out only shows 2 claims current (#1 & 8). Claims 2 & 3 have no number assigned (at least I have no number shown) Claims 7,3 and 9 have BLM Numbers, but contain certain clerical errors. BLM #8 is shown on your print out, but #9 Is not shown.

Please help us get these 6 claims in order, we will send whatever fee is needed.

Thank you.

Rdy Stephens, 404 262 0386, 404 846 0189 fax

RStep54332@aol.com.

AMOZINA STATE OPFICE AMOZINA "XINBOH¶

8E : 21 d SZ 8AM 2005

FORTHARY

BOKEVO OF

BOKEVO OF

				Yavapai Co Patsy Jenn 08/20/2004 PLASMA CHE RECORDING SURCHARGE POSTAGE	unty, A ey-Colo 03:02P M INC FEE	n, Recor	der OF
urn Occument to:	emphalise Melandria, manus prograf (richt), (richt) interescentioned, integréfa, up to see a quintific plus to and,	Egypping		urt minimiserierierie () () kield Mil. Z. zummandettendet tribale is find afglang und Miller in der Stelle () kield () k		· 1 (3441 201	15)
499 STRATFIELD	D.A.		NO. OF CLAIMS		_ x \$5 =	15	-
TLANTA, SA. 303	319	(	CHECK NO: _	817	INIT		
phone: 404-262-0	0386			FOR 3LM USE	ONLY	201	7.
LECT ONLY ONE:	·					so yo	
of this document.  NOTICE OF INTENTION  Also fill in Items1 through	N TO HOLD. I inte h 4 and Item 9 on th	and to hold the ne reverse sid	claims(s)/site e of this docur	(s) listed belov nent.	v for the	calendar	year
NUMBER   CLAIM/SITE NA	AME COU	NTY RECORI	DER DATA	The second second second	SEC	TNSP	RNG
6454 Camelo	+#1 1/1	4VADAI	Book	3949 aa 813	11	TEN	RIV
6554 Camelot	+ #2 VA	VARAL	Book.	3959 1g 949	//	TBN	RIV
-6555 Camelot	+ #3 YA	-VA PAI	_ 1	95917 950	11	18N	RIV
	/.			<u>'()                                    </u>			
				-			
		·					
		<del>,,,,,,,,,,,,,,,,,,,,,,,,,,,,,,,,,,,,,</del>					<del></del>
	service charge for e	each mining cl	aim,		2004		

(February 2003)

### DEPARTMENT OF THE INTERIOR BUREAU OF LAND MANAGEMENT

#### MAINTENANCE FEE WAIVER CERTIFICATION

- //4
FORM APPROVED
OMB NO. 1004-0114
Expires: November 30, 2003

SEE INSTRUCTIONS ON NEXT PAGE	
1. This small miner waiver is filed for the assessment year beginning at noon on September 1, and ending at	noon on September 1,
<ol> <li>The undersigned and all related parties owned ton or fewer mining claims, mill, or tunnel sites located and ma States of America on September 1.</li> </ol>	
3. The undersigned have performed the assessment work required by law for each mining claim listed prior to diffing this form; an affidavit of assessment work must be recorded by the December 30th following the fill 17 of	this waiver.
4. The undersigned understand that if the assessment work obligation has not yet come due under 30 U.S.C. 18 (for year only); a notice of intent to hold reciting this condition must be recorded by the December 30th follow 1 g the	e filing of this waiver.
5. The undersigned understand that mill and tunnel sites may also be listed upon this waiver and be waived from profile understand that mill and tunnel sites may also be listed upon this waiver and be waived from profile understand that mill and tunnel sites may also be listed upon this waiver and be waived from profile upon the same and the same also be listed upon this waiver and be waived from profile upon the same and the same also be listed upon this waiver and be waived from profile upon the same also be listed upon the same also be listed upon this waiver and be waived from profile upon the same also be listed upon the same also be upon the same also be listed upon th	syment of the maintenance lee; and that

fraudulent document with the Bureau of Land Management may result in a fine of up to \$250,000, a prison term not to exceed five years, or both.

a notice of intent to hold for these sites is required to be recorded by the December 30th immediately following the filing of this waiver. 6. The undersigned understand and acknowledge that pursuant to 43 U.S.C. 1212 and 18 U.S.C. 1001; the filing or recording of a false, fictitious, or 7. The mining claims, mill or tunnel sites for which this waiver from payment of the maintenance fees is requested are: RECORDATION SERIAL NUMBER CLAIM OR SITE NAME 4. 5. 6. 7. 8. 9. 10. The owner(s) (claimants) of the above mining claims and sites are: (C vner's Signature) (Owner's Name - Please Print) (Street or P.O. Box) (Zip Code) (State) (City) (Conner's Signature) (Owner's Name - Please Print) ZOO2 WAR 25 P 12: 34 (Street or P.O. Box) (Zip Code) (State) (City) (Continued on next page)

Form 3830-2 (February 2003)

# UNITED STATES DEPARTMENT OF THE INTERIOR BUREAU OF LAND MANAGEMENT

AMC 356454 AMC 356554

FORM APPROVED OMB NO. 1004-0114 Expires: November 30, 2003

#### MAINTENANCE FEE WAIVER CERTIFICATION

#### SEE INSTRUCTIONS ON NEXT PAGE

1. This small miner waiver is filed for the assessment year beginning at noon on September 1, 2003 and ending	g at noon on September 1,2004.
---------------------------------------------------------------------------------------------------------------	--------------------------------

 The undersigned and all related parties owned ten or fewer mining claims, mill, or tunnel sites located and maintained on Federal lands in the United States of America on September 1, ______.

- 3. The undersigned have performed the assessment work **required by law** for each mining claim listed **prior to filing this waiver** and understand that by filing this form; an affidavit of assessment work **must** be recorded by the December 30th following the filing of this waiver.
- 4. The undersigned understand that if the assessment work obligation has not yet come due under 30 U.S.C. 28 (for those claims in their first assessment year only); a notice of intent to hold reciting this condition **must** be recorded by the December 30th following the filing of this waiver.
- 5. The undersigned understand that mill and tunnel sites may also be listed upon this waiver and be waived from payment of the maintenance fee; and that a notice of intent to hold for these sites is required to be recorded by the December 30th immediately following the filing of this waiver.
- 6. The undersigned understand and acknowledge that pursuant to 43 U.S.C. 1212 and 18 U.S.C. 1001; the filing or recording of a false, fictitious, or fraudulent document with the Bureau of Land Management may result in a fine of up to \$250,000, a prison term not to exceed five years, or both.
- 7. The mining claims, mill or tunnel sites for which this waiver from payment of the maintenance fees is requested are:

CLAIM OR SIT	E NAME	BLM RECORDATION SERIAL NUMBE
# /		AMC 356454
# 2		AMC 35 6554
# 2		AMC 356555
		771113
eet or P.O. Box)  (State)		PHOFINIX
Name - Please Print)		(Owner's Signature)
eet or P.O. Box)		A IO
(State)	(Zip Code)	$\sim$
Name - Please Print)		(Owner's Signature)
et or P.O. Box)		
	(Zip Code)	
	above mining claims  OGY FIV VIRON  Name - Please Print)  Pet or P.O. Box)  (State)  Name - Please Print)  Pet or P.O. Box)  (State)	above mining claims and sites are:  2

ENTERED IN COMPUTER

(Owner's Name - Please Print)	(Ow	ner's Signature)	
(Street or P.O. Box)	(City)	(State)	(Zip Code)
(Owner's Name - Please Print)	(Ow	ner's Signature)	
(Street or P.O. Box)	(City)	(State)	(Zip Code)
(Owner's Name - Please Print)	(Ow	ner's Signature)	
(Street or P.O. Box)	(City)	(State)	(Zip Code)
(Owner's Name - Please Print)	(Ow	ner's Signature)	
(Street or P.O. Box)	(City)	(State)	(Zip Code)

#### INSTRUCTIONS

- This certification is made under the provisions of § 1744 of Title 43 and § 28-28k of Title 30 of the United States Code; and the regulations thereunder (43 CFR Part 3830).
- 2. The claimant(s) must fill in the dates in paragraph 1 for the beginning and ending of the assessment year for which this waiver is sought.
- The claimant(s) must fill in the date in paragraph 2 for the beginning of the assessment year for which this waiver is sought.
- All claim and site names and Bureau of Land Management (BLM) serial numbers must be listed for the mining claims, mill sites, and tunnel sites for which the waiver is sought.
- All owners of the mining claims, mill sites, and tunnel sites and their addresses must be given.
- 6. This waiver form must be signed by all the claimants or their designated agent, in original form. If an agent is designated, a notarized designation of agent, signed by all of the claimants with proper address given, must be submitted with this waiver.
- 7. This form must be filed no later than September 1st for the upcoming assessment year in the BLM State Office where the mining claims or sites are recorded, or the waiver cannot be granted by the BLM. (Example: to obtain a waiver for the assessment year 2000, which begins at noon on September 1, 1999, you must qualify for and file for a waiver no later than September 1, 1999 in the proper BLM State Office).
- 8. For all mining claims which require assessment work, you must record an affidavit of labor on or before the December 30th immediately following the filing of this waiver. For all other mining claims or sites waived, you must record a notice of intent to hold on or before the December 30th immediately following the filing of this waiver.
- 9. Mill and tunnel sites may also be listed upon this waiver and be waived from payment of the maintenance fee. A notice of intent to hold for these sites is required to be filed by the December 30th following the filing of this waiver.

#### NOTICE/BURDEN HOURS STATEMENT

The Privacy Act of 1974 and the regulations in 43 CFR 2.48(d) provide that you be furnished the following information in connection with the information required by this certification of waiver from rental fees.

**AUTHORITY:** 30 U.S.C. 28-28k; 43 U.S.C. 1201, 1457, 1740, and 1744; and 43 CFR 3830.

**PRINCIPLE PURPOSE:** This information is to be used to verify that the owner(s) (claimants) of a mining claim has complied with 30 U.S.C. 28f and is entitled to perform assessment work in lieu of paying the maintenance fee for the mining claims listed on this form.

ROUTINE USE: (1) Adjudication of the claimant(s) certification of waiver from paying the maintenance fee otherwise required by 30 U.S.C. 28f. (2) Disclosure may be made to appropriate Federal agencies when location is made within the agency's geographic area of responsibility. (3) Information from the record and/or the record will be transferred to the appropriate Federal, State, or local agency, or a member of the public in response to a specific request for pertinent information. (4) Information may also be provided to the Department of Justice or in a proceeding before a court or adjudicative body; or to Federal, State, local or foreign agencies when needed for enforcement of civil or criminal codes or applicable regulations concerning title rights upon the public land.

EFFECT OF NOT PROVIDING INFORMATION: Disclosure of this information is required by 30 U.S.C. 28f and 43 CFR Part 3830 for those qualified claimants wishing to take the small miner waiver allowed. Failure to supply the information required in this form to support the claimants certification of waiver from payment of the otherwise required maintenance fees will result in the waiver being disallowed and the mining claims subject to forfeiture by BLM under 30 U.S.C. 28i.

The Paperwork Reduction Act of 1995 requires us to inform you that:

This information is being collected to allow the BLM to determine if you qualify for a waiver from the payment of \$100 per mining claim or site maintenance fee established in 30 U.S.C. 28f and the implementing regulations at 43 CFR 3830. A response to this request is required in accordance with the statute to obtain your benefit.

BLM would like you to know that you do not have to respond to this, or any other, Federal agency-sponsored information collection unless it displays a currently valid OMB control number.

Public reporting burden for this form is estimated to average 8 minutes (0.133 hours) per response, including time to review instructions, gathering and maintaining data, and completing and reviewing the form. Direct comments regarding this burden estimate, or any other aspect of this form, to the U.S. Department of the Interior, Bureau of Land Management (1004-0114), Bureau Information Collection Clearance Officer (WO-630), Mail Stop 401 LS, 1849 C St., N.W., Washington, D.C. 20240.

FOR OFFICIAL USE ONLY

# AMC 356454 356554

Return Document to:	DAFNS			New York	A3850	)-1(Sept 20	03)
3499 STRATE	FIELD DR.		NO. OF CLAIM	лs: <u>З</u>	_ x \$5 =	_ 15	
ATLANTA, G	A. 30319		CHECK NO:	817	INIT	r: 0	
Telephone: 404 - 3	262-0386				ONLY		
SELECT ONLY ON	<b>E.</b>			FOR BLM USE		20J.	2
OLLLOT ONLY ON						0	
AFFIDAVIT O side of this document.	F PERFORMANC	E OF ANNUAL	. WORK. Als	o fill in Items 1 t	hrough	9 on the r	everse
NOTICE OF IN Also fill in Items	TENTION TO HOLE s1 through 4 and Item	<b>D</b> . I intend to hold to 9 on the reverse s	ne claims(s)/sit ide of this docu	e(s) listed below iment.	w for the	calendar	year
AMC NUMBER CLAIM	N/SITE NAME	COUNTY RECO	RDER DATA		SEC	TNSP	RNGE
356454 Ca	melot #1	VAVADA	1 Book	3949 pa 213	<i>i)</i>	TEN	RIW
	nelot #2	YAVAPA		3959 pg 949	11	T8N	RiW
356555 Ca	melot #3	YAVA PA	1 Book.	3959 pg 950		78N	RIW
		/		10 '			
						4	
BLM requires a \$5 nonrefumill site or tunnel site paya Mail to:	ındable service charge ıble on or before Dece	e for each mining o ember 30 th (not the	laim, 31 st ).			y.mit.s	
Bureau of Land Managen	nent				3.	2	

222 North Central Avenue Phoenix, Arizona 85004-2203

602-417-9200 www.az.blm.gov

**ENTERED INTO COMPUTER** 

10/19/04

BLM Date Stamp

Notices of Intention to Hold are fatigal sites, tunnel sites or mining claims we assessment work has not been done, regardless of whether the annual assessment has been suspended, deferred, or not yet accrued. The filing of a Notice of Intention to Hold shall not relieve the owner of complying with federal and state laws pertaining to the performance of annual assessment work. Notices of Intention to Hold for mill sites or tunnel sites need not be county recorded. For mining claims the form filed with the Bureau of Land Management must be identical to the one that was or will be filed with the county. All claims listed on a single affidavit must be contiguous.
Evidence of Annual Assessment Work or a Notice of Intention to Hold must be filed each calendar year following the calen dar year in which the claim/site was located.
1. State of Arizona, County of Y AVAPAI ss:
1. State of Arizona, County of YAVAPAI ss:  2. I, (Name) Roy E. STEPHENS
3. Reside at (Address) 3499 STRATF, ELD DR.
City ATLANTA, County DEKALB, State GA Zip 303/9 being duly sworn, deposes and says that he/she is a citizen of the United States, more than eighteen years of age, that all of the facts set forth in this affidavit/notice, subject to the provisions and penalties of 18 U.S.C. 1001 pertaining to the filing of false, fictitious, or fraudulent statements with the United States, are true and correct according to the best of my knowledge, information and belief.
4. Owner's name and address (If not shown in Items 1-3 above). afranced Energy & Environmental Systems, Onc. 3499 Stratfield Dr. Other. Mar. 30319
5. That I am personally acquainted with the mining claim(s). The work and improvements were made by and at the expense of the owner(s) of said claim(s). Said contiguous group of claims, listed on the reverse side of this document, are situated in the
6. That between the dates starting at 12 o'clock noon on September 1, $20 \underline{03}$ and ending at 12 o'clock noon on September 1, $20 \underline{04}$ at least \$\frac{2,100.00}{2}\$ Dollars worth of work and improvements were done and performed upon said claim(s) or upon one or more of a contiguous group of claims for the benefit of all, wholly or partly outside of a contiguous group of claims for the benefit of all, not including the location work.
7. That the following persons were employed to perform the work and improvements described herein:
Dave Burns, Robert MacElvain, Frank Dippett, Plasma Chem., Inc.
8. That the work and improvements performed were: Establishing marking pluding little.
sampling, digging, establishing roads, photographing & arealing
9. Dated: 7-28-04 Signature: By: Prof. Front Provided
SUBSCRIBED AND SWORN TO before me, a Notary Public, this 28 day of 1010 20 04
By: Partition of the Co. Co.
MY COMMISSION EXPIRES MAY 4,2007
This form is for the purpose of complying with the laws of the USDI, Bureau of Land Management and the State of Arizona pertaining to assessment work and/or notice of intention to hold. 30 U.S.C. 28, 43 CFR 3833.2, ARS 27-208. Subject to Paperwork Reduction Act and Privacy Act statements available at the AZ State Office. This form is not copyrighted and may be reproduced.

# **United States Department of the Interior Bureau of Land Management**

BUSINESS & SUPPORT SVCS DIV 222 N CENTRAL AVE PHOENIX, AZ 85004 -2203 Phone: (602) 417-9200 Receipt
No: 924973

Transaction #: 959112

Date of Transaction: 08/10/2004

**CUSTOMER: ROY STEPHENS** 

3499 STRATFIELD DR ATLANTA,GA 30319

LINE #	QTY	DESCRIPTION	REMARKS	UNIT PRICE	TOTAL
1	1.00	LOCATABLE MINERALS / MINING CLAIMS-NOT NEW-UNADJUD,ONE AUTH NO. ONLY / MINING CLAIM MONEY RECEIVED (455) CASES: AMC356454/\$15.00	WAIVER & POL 2004 (3)	- n/a -	15.00

		PAYMENT INFORMAT	ION	
1	AMOUNT:	\$15.00	POSTMARKED:	08/04/2004
	TYPE:	CHECK	RECEIVED:	08/09/2004
	CHECK NO:	817		
	NAME:	PLASMA CHEM, INC. 3499 STRATFIELD DR ATLANTA GA 30319		

### **REMARKS**

This receipt was generated by the automated BLM Collections and Billing System and is a paper representation of a portion of the official electronic record contained therein.

6 claim 2400 \$ 600 All

BLM

August 8, 2003

Gentlemen:

Please find \$600 check #750, for payment of Maintenance Fee for the following mining claims, in the names of Roy E. Stephen's, and Robert C. MacElvain:

AMC#

Camelot # I......356454 Camelot # 2.....356554 Camelot # 3......356555 Camelot # 7......356566 Camelot # 8..... 356567

Camelot # 9......356568

Would you kindly send receipt to: Roy E. Stephens

Thank you,

PlasmaChem, Inc., 3499 Stratfield Drive

Atlanta, Georgia 30319 Tele: 404 262 0386

Fax: 404 846 0189

AMC 35454 AMC 356554 AMC 356566

ENTERED IN COMPUTER

RE 8 21 03

## **United States Department of the Interior Bureau of Land Management**

**BUSINESS & SUPPORT SVCS DIV** 222 N CENTRAL AVE PHOENIX, AZ 85004 -2203 Phone: (602) 417-9200

	Receipt
No:	727721

Transaction #: 757074

Date of Transaction: 08/11/2003

**CUSTOMER: ROY STEPHENS** 

3499 STRATFIELD DR ATLANTA,GA 30319

LINE#	QTY	DESCRIPTION	REMARKS	UNIT PRICE	TOTAL
1	1.00	LOCATABLE MINERALS / MINING CLAIMS-NOT NEW-UNADJUD,ONE AUTH NO. ONLY / MINING CLAIM MONEY RECEIVED (455) CASES: AMC356454/\$600.00	MAIN 2004 (6)	- n/a -	600.00
			TOI	TAL:	\$600.00

		PAYMENT INFORMAT	ION	
1	AMOUNT:	\$600.00	POSTMARKED:	08/08/2003
	TYPE:	CHECK	RECEIVED:	08/11/2003
	CHECK NO:	750		
		PLASMA CHEM, INC. 3499 STRATFIELD DR ATLANTA GA 30319		

REMARKS

This receipt was generated by the automated BLM Collections and Billing System and is a paper representation of a portion of the official electronic record contained therein.

Receipt No	535631			LEAD FILE #'S	356 454		
Trans No.	559996						
AMC Numbe	r	Code	Amount	AMC Number		(Code	Amount
356454	муницент тим до на 1. година останице на 2 година расеј A2224 годин	482	100				
		100-	100				
2 2		-					
					,		3
						3	
englije 1932atte grabberov II rati							
TOTAL:			\$   50	TOTAL:			S
Date of Doc	8/7/02			Date Entered:	10/11/8/19	loa TK	
	1 8/7/02			Date Verified:			
Amount Rec	c'd			Sent to Accts:	11 11		
Amount Ear	ned <u>/</u> 00		*	Date Earned:	*		
480 481	POL			NOTES:			

482

396

MAINT

**TRANS** 

635 AMEND

MAINTE	NANCE FEE PAYMENT
Mining Claim Maintenance Fee Payment of \$100 pe assessment work for the upcoming assessment year	er claim or site is due on or before September 1, 20, in lieu of r beginning September 1 of the year noted above.
BUREAU OF LAND MANAGEMENT ARIZONA STATE OFFICE 222 NORTH CENTRAL AVENUE PHOENIX, AZ 85004 602-417-9200 www.az.blm.gov	FOR BLM USE ONLY  NO. OF CLAIMS: X \$100 = \$ /60  RECEIPT NO.: 535631 CHECK NO.: INIT:
The claims are situated in	County, Arizona.
BLM SERIAL NUMBERS	NAMES OF CLAIMS OR SITES
AMC THRU AMC	NAME:
	E NUMBERS LIST SEPARATELY BELOW
BLM SERIAL NAME OF CLAIMS/S NUMBERS	
AMCAMCAMCAMC	
CLAIMANT'S NAME: Roy Stephens ADDRESS: 3499 Stratfold De. PHONE:	CITY: Atlanta STATE: GA ZIP: 36319
Check here if this is a change of address	

BLM DATE STAMP

BLM SERIAL NUMBERS	NAME OF CLAIM	S/SITES	CO/BOOK DOCKET PAGE OR FEE NUM	
AMC				
AMC		····	<u> </u>	
AMC		· · · · · · · · · · · · · · · · · · ·		
AMC				
AMC				·
AMC		•		· · · · · ·
AMC				
AMC				
AMC	·			
AMC				
AMC	· · · · · · · · · · · · · · · · · · ·			
AMC		· .		
AMC	· .			
AMC				· .
AMC				
43 CFR 3833.0-5(e) (Augus identified on all instruments			ne owners and their current addresses tion, 43 CFR Subpart 3833.	s shall be
NAME:		ADDRESS:		
CITY:	STATE:	ZIP:	IS THIS A NEW ADDRESS	
NAME:		ADDRESS:		
CITY:	,		IS THIS A NEW ADDRESS	
NAME:		ADDRESS:	<u> </u>	·
CITY:	STATE:	ZIP:	IS THIS A NEW ADDRESS	
NAME:		ADDRESS:		
CITY:	STATE:	ZIP:	IS THIS A NEW ADDRESS	. 🗆 .
Signature: To record with the County, of agent must sign.	one claimant or an	· · · · · · · · · · · · · · · · · · ·	FOR BLM USE ONL	
			DATE ENTERED INTO COMPUTER: INITIALS: VERIFIED:	

Receipt

# United States Department of the Interior Bureau of Land Management

BUSINESS & SUPPORT SVCS DIV 222 N CENTRAL AVE PHOENIX, AZ 85004 -2203 Phone: (602) 417-9200 Receipt
No: 535631

Transaction #: 559996

Date of Transaction: 08/07/2002

CUSTOMER: AZ ABSTRACT

PO BOX 1448 PHOENIX,AZ 85001

LINE #	QTY	DESCRIPTION	REMARKS	UNIT PRICE	TOTAL
1	1.00	LOCATABLE MINERALS / MINING CLAIMS-NOT NEW-UNADJUD,ONE AUTH NO. ONLY / MINING CLAIM MONEY RECEIVED (455)  CASES: AMC356454/\$100.00	MAINT 2003 (1)	- n/a -	100.00
			TOTAL	: \$	100.00

		PAYMENT INFORMATIO	N	
1	AMOUNT:	\$100.00	POSTMARKED:	N/A
	TYPE:	CHECK	RECEIVED:	08/07/2002
	CHECK NO:	1685		
		AZ ABSTRACT PO BOX 1448 PHOENIX AZ 85001		

	REMARKS	
MAINTENANCE FEE/NEW CLAIM		

This receipt was generated by the automated BLM Collections and Billing System and is a paper representation of a portion of the official electronic record contained therein.

## **NOTICE!!**

These documents have been scanned!

Do not place un-scanned documents beneath this notice!

Do not remove this notice from this file!

GPO Jacket No. 560-102 Print Order 61540 Rise Business Services, LLC Job=AZ15 6/26/2019



Box Number= AZ15133



Claim Begin-End: AMC356454-AMC356454

5 Miscellaneous



Return To Ploy E. Stephens 3499 Stratfield Dr. Atlanta, GA 30319 2017-0033743 AFF 07/03/2017 10:49:00 HM Page: 1 of 2 Leslie M. Hoffman OFFICIAL RECORDS OF YAVAPAI COUNTY \$10.00 ROY STEPHENS

# **翻川 副八型 即7型 以"我小手"。"是"人"是"人"的"事件,"是以"。"我是不是有事的。"第111**

AMC 356454 356555 35**6**566 431562

**AFFIDAVIT** 

The State of Georgia

) SS.

)

)

County of DeKalb

NATECEIVED

IN JUL 28 P 2:5

I, Roy E. Stephens of DeKalb County, Georgia, the President of Advanced Engineering and Environmental Systems, Inc., MAKE OATH AND SAY THAT THE FOLLOWING FACTS ARE TRUE TO THE BEST OF MY KNOWLEDGE.

SUBSCRIBED AND SWORN TO BEFORE ME on the ___of June, 2017.

The aim of this document is to:

### Number (1):

That the mining documents/claims set out in a certain affidavit and recorded on 03/17/17 by Roy E. Stephens in the Recorders Office of the County of Yavapai Arizona are further identified as follows:

Lode Camelot #1 AMC 356454 Lode Camelot #2 AMC 356555 Lode Camelot #3 AMC 356556 Lode Camelot #7 AMC 356566 Lode Camelot #8 AMC 356567 Lode Camelot #9 AMC 356568 Lode Camelot #4 AMC 431562

and,

#### Number (2):

That Creighton F. Hampton has filed illegal claims involving the above described mining claims and that he has no legal claims involving the above listed mining claims.

That the Bureau of Land Management continues to accept fictitious documents, of Creighton F. Hampton, that are clearly not properly registered with title at the Yavapai County, Arizona Recorders Office. That such acceptance of clearly

fictitious claims is herewith demanded to be halted.

I SWEAR OR AFFIRM THAT THE ABOVE AND FOREGOING REPRESENTATIOINS ARE TRUE AND CORRECT TO THE BEST OF MY INFORMATION, KNOWLEDGE AND BELIEF.

June 22-2017

ROY E/STEPHENS

**PRESIDENT** 

ADVANCED ENERGY AND ENVIRONMENTAL SYSTEMS, INC.

STATE OF GEORGIA

CONTY OF DEKALB

I, the undersigned Notary Public, do hereby affirm that Roy E. Stephens personally appeared before me on the 20 of June, 2017 and signed the above affidavit as his free and voluntary act and deed.

Notary Public



2011 JUL 28 P 2: 53

To Stephena 3499 Stratfield Dr. atlata, Ma 30319

25 JUL 2017 PM IDIL



PHOENIX, ARIZONA

5011 70F 58 D 5: 23

BIN MY SIVIE DEFINE BEOFIAED

BLM

One north Central ane. 5'-200 Phoenix, AZ 85004-4427

Erie Dong

85004-442700

ով|||||լումիիգիինագրույիներիրերիիագիիների

The Stephens 3499 Stratfield Dr. atlata, Ma 30319 25 MU 2017 PM TO L

USAFOREVER

PHOENIX, ARIZONA

2011 JUL 28 P 2: 53

BON MY SINIE OFFICE BECEINED BLM

one north Central ane, 5-200

Phoenix, AZ 85004. 4427

-> attac! Erie Bong

85004-442700

Eric Gong,

Would you please file this Affidavit in general file of Advanced Energy and Environmental Systems, Inc.

Thank you.

Regards.

Roy Stephens

2017 JUL 28 P 2:53

Amc356 454 356566

**Authorized Date**05/01/2017

Instructions to Accounts AZ BLM REFUND \$10, TO ROY STEPHENS, FOR OVERPAYMENT OF FEES, ON AMC356454, RECEIPT #3789316. RM

Login ID 6222 Entry Date 05/01/2017 Total Amount \$10.00

AMC 356454 356566 431562

TO: ERIC GONG BLM Arizona State Office One North Central Avenue Phoenix, AZ 85004 - 4427

Re: Advanced Energy and Environmental Inc. Camelot 1,2 & 3 AMC 356454 - 356555 Camelot 7,8 & 9 AMC 356566 - 356568 Camelot 4 AMC 431562

Please file this attached Affidavit.

Also, please find \$10.00 check for payment of fee for filing.

Thank You,

Roy E. Stephens, President

Advanced Energy and Environmental Systems, Inc.

3499 Stratfield Drive

Roy Estastiens

Atlanta, Georgia 30319

AFFIDAVIT

The State of Georgia

)
SS.

County of DeKalb

AFFIDAVIT

I, Roy E. Stephens of DeKalb County, Georgia, the President of Advanced Engineering and Environmental Systems, Inc., MAKE OATH AND SAY THAT the following facts are true to the best of my knowledge.

SUBSCRIBED AND SWORN TO BEFORE ME on the <a href="https://xxx.px///>
\( \alpha \frac{7}{2} \) day of February, 2017.

The aim of this document is to force Mr. Creighton F. Hampton 4408 W. Echo Lane, Glendale Arizona,85302 to:

No 1. To cease to squat on the BLM mining claims of the true claim owner, which is [Advanced Engineering and Environmental Systems, Inc./Camelot] here after "Advanced".

A "NO Trespassing" notice has been served on Creighton F Hampton, demanding Squatters cease any physical contact with the true claims of Advanced.

- No 2. to demand Creighton F. Hampton here after "Hampton" to cease as a Squatter and filing Squatter documents on the mining claims of true owner Advanced, listed below and:
- No 3. to force Hampton to execute a release in favor of Advanced, a fully notarized release of any and all false claims, past or present that he may have filed on the mining claims of Advanced listed below.
- No 4. To have the said false squatter claims, listed below erased and to have said release executed and notarized in favor of Advanced, and said release to be delivered by certified mail to Advanced.
- No 5. Hampton has filed government forms that states thereon that he is the "owner" of the mining claims listed below. This is a false statement and demand is herewith made that Hampton acknowledge he is a squatter, and to do so in writing. A "Affidavit of Labor" has nothing whatsoever to do with ownership of a mining claim.
- No. 6. Hampton has filed no record of ownership on record at the legal depository of mining claims in Arizona: [Yavapai County AZ Recorder's Office], and a demand is herewith made that Hampton admit in writing that he has no mining claim recorded in Yavapai County Arizona Recorder's Court.
- No 7. That Arizona Attorney Scott Donaldson visited the Phoenix Office of the BLM, and was advised that the BLM had made a mistake in transferring a claim, that affected Advanced, and that the error would be corrected. Advanced has a letter to that effect.

[For the reader): US government law, and Arizona State Law, give jurisdiction to local mining claims to the Recorder's Office in the various counties of the State. The mining clamant is required, by law, to send a recorded copy of the document to

the BLM. (The BLM merely functions in having a notice of a claim being filed). Hampton has filed no notice of a claim, as required, in either the BLM or the Recorder's Office of Yavapai County, Arizona. Since a Squatter has no claim, it is impossible for him to send a recorded copy of his claim to the BLM. Squatters have no claim.

- No 8. Hampton has filed no notice of ownership in Yavapai County, hence he has not filed a mining claim with either the County or the US Government (BLM). Hampton has filed an Affidavit of labor that he did work on certain claims he has no claims to work. No claim document has been filed with the Recorder's Court of Yavapai County, Arizona; hence a copy of a legitimate legal claim cannot be, and is not, filed with the BLM. Hampton does not file a claim, as squatters have no claim to file.
- No 9. Records will show that Hampton has filed many forms of an "Affidavit of Labor", in which he has claimed himself as owner, and in these same filings Hampton has set out numerous Corporations, and unlisted Associations, and individuals as owners.. Many of these forms contained signatures that did not show the capacity of Hampton, and the many of the corporations listed by Hampton have no known address. On some, Hampton signed both sides of the forms as a principal. Also Hampton transferred by Quit Claim Deed certain mining claims and then transferred the claims out then back to himself. Hampton did not own any of these documents that he executed, and that he filed at Recorder's Gent of Yavapai County. Not one single document that Hampton filed is authentic on the captioned claims below
- No 10. On one occasion, on record, Hampton signed a Quit Claim deed for a mining claim to an individual, he signed for Mesa Holding Corporation, LLC. Hampton did not own the claim he signed for, did not transfer any claim to the corporation, and signed for the corporation. This document is filed in Yavapai Records' Court.

  There is no Mesa Holding Corporation, LLC listed in Arizona. Hampton signed as "owner" of the non-existent corporation. There is no record of this claim being assigned to Hampton.

  Hampton has no claims assigned to him recorded in Yavapai County. There is no one to sign a legitimate mining claim to Hampton, hence he is a squatter,
- No 11. Unless Advanced has all claims cleared by Hampton; Advance has every intention of bringing a civil suit against Hampton, and seeking a criminal charge for filing a government form (Affidavit of Labor), in which Hampton states falsely under oath that he is owner of the mining claims owned by Advanced as set-out herein.
- No 12. Hampton will be served with this affidavit. ... Advanced offers to RENT subject claims to Hampton herewith. This document will also be served on both the BLM and the Recorder's office of Yavapai County, and others.

The Mining Claims subject to this affidavit are:

"The seven (7) mining claims owned by Advanced Environmental and Engineering Systems, Inc. (Camelot), and Title legally filed continuously with both the BLM, and with the Recorder's Office, of Yavapai County, Arizona, from the years 2002 until the current filings of the above mining claims in 2016. Said claims having been filed continuously, by same stated true owner Advanced.

Hampton has NOT filed continuously or exclusively and as a squatter filed many different so-called owners. Hampton has no equitable 'right'.

Fake mineral claim jumpers, also called squatters, sometimes pretend land not occupied by buildings to be abandoned.

Nothing further from this could be shown to prove that Advanced has been alive and active in past activities and that we are exercising now, for instance:

Our expenditures have been more than two Hundred Thousand Dollars (\$200.000) and continue currently.

We have three file cabinets filled with documents concerning our claims.

Some of the contacts and copies of correspondence in our files include: BLM, Yavapai County, US and Arizona governments and copies in our files of contacts with hundreds of various companies, and individuals.

Our company has spent many years working with plasma patents and tests.

Our company tests materials for strategic metals, and we have worked with GeorgiaTech for over ten (10) years, and have subjected our plasma tests, to be further defined, to many other fire tests, magnetic examinations and atomic absorption examinations, other than our plasma tests.

We have compensated our Arizona associate each month for 12 years. He has staked claims, for us, and has sent samples from our claims to us. . We have pictures of our local associate in our files of him carrying large buckets of

of ore materials in his arms. Material later sent to our plasma furnaces, we have two such furnaces, and one conventional furnace We have had patent consultants,

I have spent 100 per cent of my working hours for over 14 years working with our claims. Our company geologist has spent a large part of his time working with us for the past 14 years. One principal working with us has constructed a proto type furnace used for testing. We have worked with consultants.

No legitimate claim can be made that Advanced Energy and Environmental Systems, Inc. a Georgia Corporation is good standing, has been anything but active. Several of our people have visited our Arizona claims.

PLM A RECEIVED FRIDE ON THE ENIX. ARIZOLLA

I SWEAR OR AFFIRM THAT THE ABOVE AND FOREGOING REPRESENTATIONS ARE TRUE AND CORRECT TO THE BEST OF MY INFORMATION, KNOWLEDE AND BELIEF.

February 2 /2017

Roy E. Stephens.

President,

Advanced Energy and Environmetal Systems, Inc.

STATE OF GEORGIA

COUNTY OF DEKALB

I, the undersigned Notary Public, do hereby affirm that Roy E. Stephens personally appeared before me on the February, 2017 and signed the above Affidavit as his free and voluntary act and deed.

Notary Public

R. Stephens
24498 Stratfield Dr.
Atlanta, D. 80 30 3199

ATLANTA METRO 300 14 MAR 2017 PM 9 L



Mr Eric Mong BLM AZ State office One north Central ave. One north Central ave. Phoenix, AZ 85004-4427

85004-442700

վորովիկուկներիությունիիկիովկինուկու

#### United States Department of the Interior Bureau of Land Management

Receipt

DIV OF LANDS, MINRLS & ENERGY ONE N CENTRAL AVE PHOENIX, AZ 85004 -4427 Phone: 602-417-9200

No:

3789316

**Transaction #: 3896608** 

Date of Transaction: 03/20/2017

**CUSTOMER:** 

ROY E STEPHENS

3499 STRATFIELD DR NE ATLANTA,GA 30319-2530 US

LINE #	QTY	DESCRIPTION	REMARKS	UNIT PRICE	TOTAL
1	1.00	LOCATABLE MINERALS / MINING CLAIMS- NOT NEW-UNADJUD,ONE AUTH NO. ONLY / MINING CLAIM MONEY RECEIVED CASES: AMC356454/\$10.00	AFFIDAVIT	- n/a -	10.00

TOTAL: \$10.00

PAYMENT INFORMATION							
1	AMOUNT:	10.00	POSTMARKED:	03/14/2017			
	TYPE:	CHECK	RECEIVED:	03/17/2017			
	CHECK NO:	1029					
* 1	NAME:	STEPHENS, ROY					
	* 4	3499 STRATFIELD DR NE					
		ATLANTA GA 30319-2530 US					

REMARKS	

This receipt was generated by the automated BLM Collections and Billing System and is a paper representation of a portion of the official electronic record contained therein.

PETUDD PROCESSED PROCESSED 51110017. FROM ": PLASMCHEM INC.

FAX NO. :4042620386

n. 28 2003 04:36PM P1

Paragraph #1 altached (below)

Fax 602 417 9399

Attn: Tinae Marie

Jan 24, 2003

Would you kindly check the following:

I am faxing a copy of your print out recently sent to me: On serial number 356454 Case type 384101 ROBERT MACELVAIN should be shown as living in Eufaula, AL (Not FL), and at 725 Randolph St. Eufaula, AL 36027. I should be shown as: Roy Stephens, 3499 Stratfield Dr., Atlanta, GA 30319 on your records my name is spelled incorrectly, and the address is incorrect. We show this as Camelot #1. Would you kindly have this corrected. I attach a copy of Camelot #1.

I am also faxing copies of Camelot #'s 2 and 3. I do not have them as being listed With the BLM. I attach copies of these two claims also. Please list, or advise me what is needed to have these two claims properly listed. We believe these claims to be recorded. but we do not have BLM numbers for them. Please record, or advise what costs are needed, and I will send check to have these claims recorded, as shown in the copies attached.

On claim number AMC356566 is not shown on your print out. A copy of this claim Camelot #7 is attached. Will you please verify that this claim is current.

On claim number AMC 356567 Robert MacElvain is incorrectly shown as living In (FL), should be AL, I am shown correctly. It is correctly shown as Camelot #8.

My records show Camelot #9 has been recorded, under Number 356568. However, your print out does not show this claim at all.

I am sending copies of two claims: 356566 and 356568. These two claims are not shown on the print out sent to me (a copy of which is attached.) Please show them.

To sum up: BLM's print out only shows 2 claims current (#1 & 8). Claims 2 & 3 have no number assigned (at least I have no number shown) Claims 7,8 and 9 have BLM Numbers, but contain certain clerical errors. BLM #8 is shown on your print out, but #9 Is not shown. Would you please list #9 as current.

Please help us get these 6 claims in order, we will send whatever fee is needed.

Thank you.

Roy Stephens, 404 262 0386, 404 846 0189 fax 3499 Strotfield Dr

RStep54332@aol.com.

Oxfente Ma 30319

Sent 2/13/03

FROM: PLASMCHEM INC.

FAX NO. :4042620386

n. 28 2003 05:01PM P1

at 10\$ 6

Fax 602 417 9399

Attn: Tinae Marie

Jan 24, 2003

Would you kindly check the following:

I am faxing a copy of your print out recently sent to me:
On serial number 356454 Case type 384101 ROBERT MACELVAIN should be shown as living in Eufaula, AL (Not FL), and at 725 Randolph St. Eufaula, AL 36027.
I should be shown as: Roy Stephens, 3499 Stratfield Dr., Atlanta, GA 30319 on your records my name is spelled incorrectly, and the address is incorrect. We show this as Camelot #1. Would you kindly have this corrected. I attach a copy of Camelot #1.

I am also faxing copies of Camelot #'s 2 and 3. I do not have them as being listed With the BLM. I attach copies of these two claims also. Please list, or advise me what is needed to have these two claims properly listed. We believe these claims to be recorded, but we do not have BLM numbers for them. Please record, or advise what costs are needed, and I will send check to have these claims recorded, as shown in the copies attached.

On claim number AMC356566 is not shown on your print out. A copy of this claim Camelot #7 is attached. Will you please verify that this claim is current.

On claim number AMC 356567 Robert MacElvain is incorrectly shown as living In (FL), should be AL, I am shown correctly. It is correctly shown as Camelot #8.

My records show Camelot #9 has been recorded, under Number 356568. However, your print out does not show this claim at all.

I am sending copies of two claims: 356566 and 356568. These two claims are not shown on the print out sent to me (a copy of which is attached.) Please show them.

To sum up: BLM's print out only shows 2 claims current (#1 & 8). Claims 2 & 3 have no number assigned (at least I have no number shown) Claims 7,8 and 9 have BLM Numbers, but contain certain clerical errors. BLM #8 is shown on your print out, but #9 Is not shown. Would you please list #9 as current.

Please help us get these 6 claims in order, we will send whatever fee is needed.

Thank you.

Roy Stephens, 404 262 0386, 404 846 0189 fax 34 9 9 5trotfield Dr.

RStep54332@aol.com.

Otlente, Ma 30319

FROM : PLASMCHEM INC.

FAX NO. :4042620386

n. 28 2003 05:06PM P

Rox Rox

ModA

Fax 602 417 9399

Attn: Tinae Marie

Jan 24, 2003

Would you kindly check the following:

I am faxing a copy of your print out recently sent to me:
On serial number 356454 Case type 384101 ROBERT MACELVAIN should be shown as living in Eufaula, AL (Not FL), and at 725 Randolph St. Eufaula, AL 36027.
I should be shown as: Roy Stephens, 3499 Stratfield Dr., Atlanta, GA 30319 on your records my name is spelled incorrectly, and the address is incorrect. We show this as Camelot #1. Would you kindly have this corrected. I attach a copy of Camelot #1.

I am also faxing copies of Camelot #'s 2 and 3. I do not have them as being listed With the BLM. I attach copies of these two claims also. Please list, or advise me what is needed to have these two claims properly listed. We believe these claims to be recorded, but we do not have BLM numbers for them. Please record, or advise what costs are needed, and I will send check to have these claims recorded, as shown in the copies attached.

On claim number AMC356566 is not shown on your print out. A copy of this claim Camelot #7 is attached. Will you please verify that this claim is current.

On claim number AMC 356567 Robert MacElvain is incorrectly shown as living In (FL), should be AL, I am shown correctly. It is correctly shown as Carnelot #8.

My records show Camelot #9 has been recorded, under Number 356568. However, your print out does not show this claim at all.

I am sending copies of two claims: 356566 and 356568. These two claims are not shown on the print out sent to me (a copy of which is attached.) Please show them.

To sum up: BLM's print out only shows 2 claims current (#1 & 8). Claims 2 & 3 have no number assigned (at least I have no number shown) Claims 7,8 and 9 have BLM Numbers, but contain certain clerical errors. BLM #8 is shown on your print out, but #9 Is not shown. Would you please list #9 as current.

Please help us get these 6 claims in order, we will send whatever fee is needed.

Thank you.

Roy Stephens, 404 262 0386, 404 846 0189 fax

RStep54332@aol.com. 3499 Stratfield Dr. Otlente Ma 30319

2007 2

Part #3

Attn: Tinae Marie

I have just faxed you 3 parts of a request to work over our 6 claims with the BLM That are in the name of Camelot 1, 2, 3, 7, 8 & 9. A total of 21 pages.

Each part has a copy of the request that we are making in regards to clerical errors, register and filing corrections.

Please communicate with me at:

Roy E. Stephens 3499 Stratfield Dr Atlanta, Georgia 30319 404 262 0386 404 846 0189 fax RStep54332@aol.com

I will telephone later this week. Thank you.

Roy E. Stephens

### **NOTICE!!**

These documents have been scanned!

Do not place un-scanned documents beneath this notice!

Do not remove this notice from this file!

GPO Jacket No. 560-102 Print Order 61540 Rise Business Services, LLC Job=AZ15 6/26/2019



Box Number= AZ15133



Claim Begin-End: AMC356454-AMC356454

6 Location Notices-Amendments and Supporting Documents

# MINING CLAIM STATUS REPORT

Tatus Checked By:

TP Checked By:

EO Checked By:

Preedjudication By:

Final Adjudication By:

1001456 281.KJ

LEAD SERIAL NO. AMC 356459 THROUGH	SH AMC
MILL SITE @\$100 = \$ 7.00.00  TUNNEL SITE \$ 2.35.00  ASSOCIATION \$39  PLACER \$ 2.35.39	Service Feecurable defect Claim Maintenance Fee Oz aucl o 3 TOTAL FEES Copy Fees, Overage D Shortage D TOTAL RECEIVED
OVER-THE-COUNTER: X MAIL:   Timely Filed:	YES X NO D
LEGAL DESCRIPTION:	
	R S
T R_:_ S T	RS
T R S T	R S
T R S T	RS
GENERAL JURISDICTION: BLM O NATIONAL FOREST	
SPLIT ESTATE LAND: SX [] PX [] SRHE [] OTHER []	NA
WILDERNESS AREA (WA):	4
	•
CLAIMS SUBJECT TO PL 359: YES  NO	
PROPER NOTICE FILED IF LOCATING ON SRHE: YES	
COMMENTS:	
	•
	4
	· · ·
	and the second s
STATUS: PARTIALLY VOID   VOID	•
PRIVATE MINERALS [] WITHDRAWN [] OTHER []	
COMMENTS:	
•	

County Recordation___rmation:

# NOTICE OF MINING CLAIM LOCATION

	TYPE OF NOTICE: \(\infty\) Location \( \section \) Amendment \( \section \) Relocation	_	<b>C</b> D ,
	TYPE OF CLAIM OR SITE: // Placer // Lode // Millsite // Tunnelsite	2002 A	B.L.M.
	TYPE OF CLAIM OR SITE: // Placer // Lode // Millsite // Tunnelsite  The name, address and telephone number of the name(s) to be considered owner(s) is PLEASE PRINT (show additional owners on attached sheet)  Name: Roy Stephens  Address: 3499 Stratfield DR	AUG - 7	RECEIVED AZ STATE
	Name: Roy StEPHENS	U	ED ED
	Address: 3499 STRATFIELD DR.	<u> </u>	OFFIC
	City/State/Zip Code: A+LANTA, GA 30319 Telephone Number (Include area code): (404) 262 0386	#	<del></del>
	The name of the claim: CAMELOT No. 1		N photographic districts de
•	The date of location is: 45/2007		***************************************
N.	The claim is $1500$ feet long and $600$ feet wide. The distance from monument to each end of the claim is $50$ feet in a $150$ feet in a $150$ direction and $1450$ feet in a $150$ feet in a	the loc	ation
	The South EHST corner of the claim is NORTH 1200 FEET		
	from a survey monument or permanent natural object described as The South QU OF SECTION 11, TSN, R/W, G&SRB&M, YAVAPAI COUNTY,	arti ARI	ER ZONA
;.	The general course of the claim is from the $\frac{FAS+}{}$ to the $\frac{WEST}{}$		Andrews of the Control of the Contro
÷,	The location of the claim is in Section(s) Quarter Section(s) Section(s)	ω <u>γ</u>	<u>4</u>
	River Meridian, YAVAPAI County, State of Arizona.	i and o	air
.0.	Is the claim filed under Public Law 359? / yes 📈 no	•	
÷j.	Monument types are AS PREVIOUSLY POSTED	<del></del> ,	****
			-
Date	Robert C. Mar Elvaur	tor t Only	-
	PAGE (DO) (2)		
	Robert C. Mac Elvaur	, Aze	n

# MC 356454

## MAP OF MINING CLAIM LOCATION

The name of the	e claim is CAMEL	ot #1		<del></del>		مندوا ليده همينتيسيس
The South Eas monument of p	1 corner of the claim is ernanent object as describil, TSN, R/W, G	1200 fee led as The 50 +3R B+M	tina <u>5007</u> CHA QUART YAVAPAI	FR C	rection to CORNE	o a sur R ot ARU1
	ation monument is					
corner of the cl corner, then	d distance between the condain, /500 feet in a 600 feet in	et in a <u>WEST</u> <u>NORTH</u> din  direction to the po  between claim come	direction to the <u>NORTHE</u> point of beginning.	the <u>50</u> PRTH 1 PST con	ner, the	corner,
Одо	Inch ≃ One Thousand Feet	MAP One Mile	North Arrow	<b>①</b>		
One				PHOENIX. ARIZONA	2002 AUG -7 P 1: 49	RECEIVED B.L.M. AZ STATE OFFICE
Mile	1,500'	7,009		74.5	Acres	
on 11 mship 1 W	, Quarter Section , G&SR Men	n S W Y4 idian, Y AV A PA	Range	8 N y, Arizo	ona.	

CLAIM NAME	CAF OT #1			
Additional Owners:				
NAM C	- ROBERT MACELUAIN, Agent			
2 dess:	725 RANDOLPH ST.			
c, fu/State/Zip Code:	EUfAULA, AL 36027		<del></del>	~~~
Texphone Number (are	a code): (334)-1027-8699			
	•		~~~~	
eune:				
Audress:				<del></del>
Tity/State/Zip Code:				
'elephone Number (area	a code):			
•				
earne:			· · · · · · · · · · · · · · · · · · ·	
Address:				
:::y/State/Zip Code:			<u>-</u>	
inephone Number (area	a code):			
				œ
· inc:		고	2002	<del></del>
Sudress:		<u> </u>	<u> </u>	- <del>2</del> 2
_dy/State/Zip Code:		<u>×</u>		SEE .
`::ophone Number (area	a code):	PHOENIX, ARIZONA	<del>- U</del> -	
		ONA	<del></del>	OFF!
: ine:			<del></del>	<u></u>
.adress:			<del></del>	
Hephone Number (area	a code):	<del></del>	<del></del>	
. 4100)				ده و در استوساه میشود.
caress:				
ry/State/Zip Code:				
exeptione Number (area	a code):	<del></del>	· · · · · · · · · · · · · · · · · · ·	************
ome:				
Acress:				manangapara manangangan p
Ty/State/Zip Code:				
•	code):			

# DEPARTMENT OF THE INTERIOR BUREAU OF LAND MANAGEMENT

Input Parameters for Geographic Report with Customer

System Id = CR

Admin State = AZ

Geo State = AZ

Casetype begins with

Case Disp Txt = AUTHORIZED

Mtrs = 14 0080N 0010W 011

Mer Twp Rng =

**Total Rows Returned:** 

1

Run Date:

08/07/2002

UNITED STATES DEPARTMENT OF THE INTERIOR **BUREAU OF LAND MANAGEMENT GEOGRAPHIC CROSS REFERENCE** Sorted by Meridian Township Range

Page 1 of 1

Run Time: 01:45 PM

**Admin State:** 

AZ

**Geo State:** 

AZ

Mer/Twp/Rng: 14 0080N 0010W

**Serial Number** AZA 030745

Casetype 837000

Disposition **AUTHORIZED** 

<u>TYP</u>

FF

**Actn Code** 279

**Actn Txt** 

PMT-LIC RENEWED

**Date** 10/01/1999

**Actn Remark** 

Total Acres = 1

WINDWALKER EXPEDITIO

5440 E PEAK VIEW RD

CAVE CREEK

AZ 85331

100.00000 PERMITTEE

Section Sur Nr 011

**Sur Suffix** 1

**Aliquot Part** 

ALL;